# PREFACE

- This report has been prepared for submission to the Government of Uttar Pradesh in accordance with the terms of Technical Guidance and Supervision (TGS) over the audit of accounts of Panchayati Raj Institutions (PRIs) by the Comptroller & Auditor General of India (C&AG) as envisaged by the 11<sup>th</sup> Finance Commission.
- 2. This report has two chapters. CHAPTER-I contains a brief introduction of the functioning of various levels of PRIs in the State and observations and comments on accounts. CHAPTER-II deals with audit comments based on inspection.
- 3. The cases mentioned in the report are those, which came to notice during the course of test audit/inspection of accounts during the year 2005-06 and earlier years. During the period from April 2005 to March 2006 accounting and other records of 41 Zila Panchayats, 105 Kshetra Panchayats and 1668 Gram Panchayats were test checked.

# **CHAPTER I**

# AN OVERVIEW OF THE PANCHAYATI RAJ INSTITUTIONS

#### 1.1 Introduction

1.1.1 In keeping with the 73<sup>rd</sup> Constitutional amendment, Uttar Pradesh Kshetra Panchayat and Zila Panchayat Adhiniyam was enacted in 1994 to establish a three-tier Panchayat Raj Institution (PRI) system of elected bodies-Gram Panchayats (GPs) at village level, Kshetra Panchayats (KPs) at intermediate level and Zila Panchayats (ZPs) at the district level.

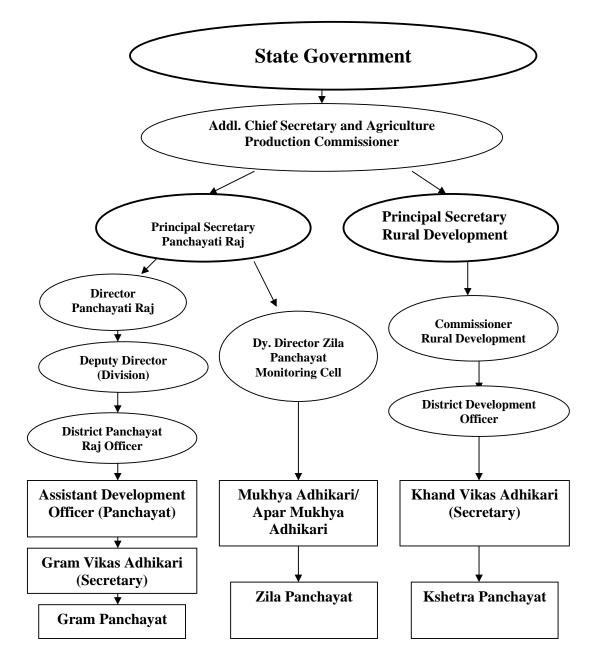
1.1.2 Besides paving way for decentralization of functions, functionaries and funds till then vested with Government, the (PRI) system aimed at increasing participation of people and effective implementation of rural development programmes. The overall supervision, co-ordination, planning and implementation of developmental schemes vested with the ZPs.

1.1.3 As of March 2005, there were 70 Zila Panchayats, 820 Kshetra Panchayats and 52002 Gram Panchayats in the state. The last election of PRI's were held in the year 2005.

1.1.4 The Act envisaged devolution of funds, functions and functionaries to PRIs. Of the twenty-nine functions listed in the 11<sup>th</sup> Schedule of the Constitution which were to be transferred to PRIs by the State Government, only twelve functions have been transferred till date (July 2007).

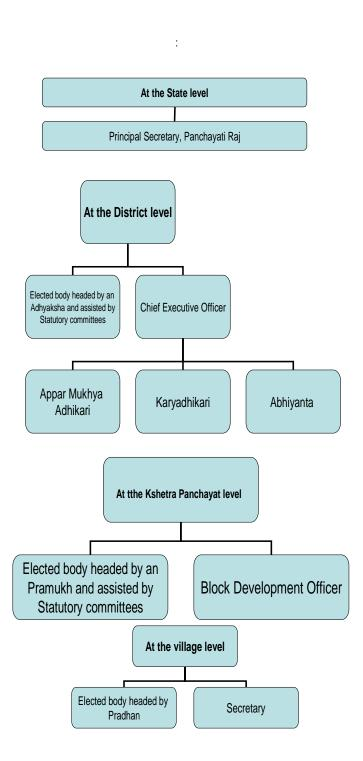
# 1.2 Organizational Setup

1.2.1 The Administrative control of the various units of PRIs is shown as below:



While the '*Adhyaksha*' heads the Zila Panchayats, '*Pramukh*' and '*Pradhan*' head the Kshetra Panchayats and Gram Panchayats respectively.

1.2.2 The organizational structure is as shown below :

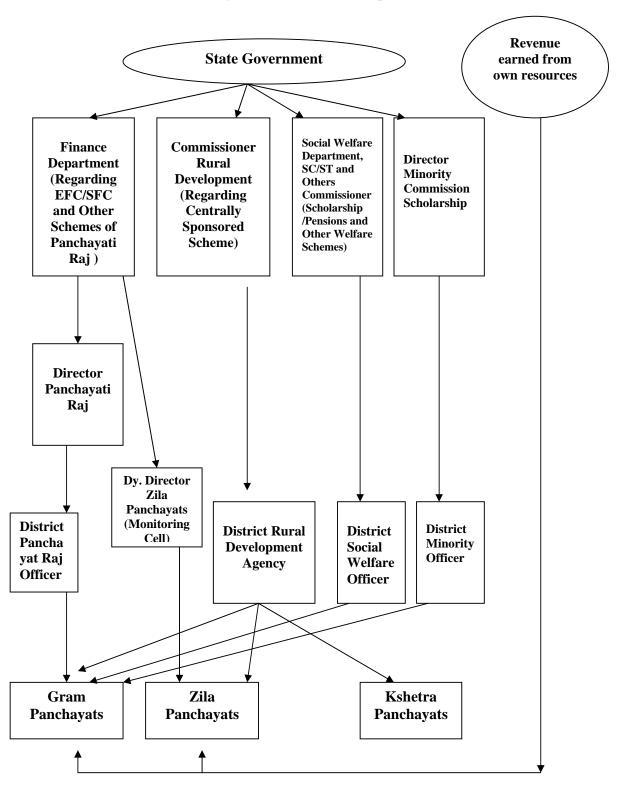


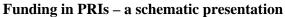
# **1.3 Funding of Panchayat Raj Institutions**

- 1.3.1 The State and Central Government release funds to the PRIs in the form of grant for general administration and development activities. The State Government releases block grant every quarter and every month in the last quarter. The Central Government also releases funds through District Rural Development Agencies to PRIs for development activities. The funding by the State Government is on the lines of accepted recommendations of the State Finance Commission including factors like population, literacy, irrigation, medical facilities, etc. Allocation to PRI's are made from 4% of net proceeds of the total tax revenue of the State Government under the recommendation of the State Finance Commission.
- 1.3.2 The ZPs deposit these grants as well as receipts from other sources, in Zila Nidhi maintained in treasury or in a nationalized bank. The ZPs also deposit sums received from Government of India and money received from externally aided projects in bank accounts, as stipulated in scheme guidelines.
- 1.3.3 The KPs conduct their financial transactions through KP's fund held in treasury or bank. The GPs carry out their financial operation through GP funds in any approved scheduled bank/co-operative bank.

# 1.4 Flow of Funds

The flow chart of funds to PRIs is shown as under:





# **1.5 Release of grants**

The State Government (Finance Department) releases grants to the eastablished PRIs on the recommendations of EFC and SFC. The State Government releases funds directly to ZPs under intimation to the Deputy Director Zila Panchayat (Monitoring Cell). In respect of GPs, the State Government releases funds to the Director Panchayati Raj, who, in turn, allocates them block-wise through allotment order under intimation to District Panchayat Raj Officers (**DPROs**). The DPRO further allocates the share of the GPs on the basis of total population, population of scheduled caste/scheduled tribes and area of a Gram Panchayat and issues advice to the Bank for crediting the amounts into the accounts of the respective GPs. The position of grant and food grains received during 2001-05 under Sampuran Gramin Rojgar Yojna (SGRY), Swaran Jayanti Gram Swarojgar Yojna (SGSY), Eleventh Finance Commission (EFC),and State Finance Commission (SFC), was as under:-

1.5.1	FINANCIAL POSITION OF SGRY <sup>1</sup>	

	(Rs. in crore and food grain in MT)						
Year	Allot	ment	Expende	iture	]	Balance	
				Food			
	Funds	Food grains	Funds	grains	Funds	Food Grains	
2001-02	488.85	153.85	333.67	80.63	155.18	73.22	
2002-03	1306.21	933.122	928.45	735.477	377.76	197.645	
2003-04	1235.06	720.455	1105.27	654.739	129.89	65.716	
2004-05	1190.28	790.13	1064.68	712.497	125.60	77.633	

# **1.5.2 FINANCIAL POSITION OF SGSY**<sup>1</sup>

			(Rs. in crore)
Year	Fund Available	Expenditure	Balance
2001-02	263.79	155.36	108.43
2002-03	225.50	147.21	78.29
2003-04	256.06	195.64	60.42
2004-05	315.24	276.30	38.94

		(F	Rs. in crore)
Year	Fund Available	Expenditure	Balance
2000-01	233.42	191.35	42.07
2001-02	233.42	233.42	0.0
2002-03	233.42	233.31	0.11
2003-04	221.62	221.20	0.42
2004-05 Zila Panchayats only	93.35	54.29	39.06

# **1.5.3** ELEVENTH FINANCE COMMISSION<sup>1</sup>

Rs. 42.07 crore related to database development and computerization. This amount is lying in PLA for want of sanction from Government of India. Rs. 0.53 crore lapsed due to its non drawal in time.

			(Rs. in crore)
Year	Fund available	Expenditure	Balance
2000-01	362.76	359.65	3.11
2001-02	381.99	366.88	15.11
2002-03	382.10	372.45	9.65
2003-04	550.00	372.23	177.77
2004-05	778.44	710.22	68.22

#### 1.5.4 STATE FINANCE COMMISSION

1.5.5 Position of revenue realized from own re	resources during the year 2004-05 <sup>2</sup>
	(Rs. in crore)

					(
Name	Opening	Demand for the	Total	Recovery	Outstanding
of units	balance	current year			recovery
ZP	47.92	63.44	111.36	58.28	53.08
KP/GP	Nil	Nil	Nil	Nil	Nil
Total	47.92	63.44	111.36	58.28	53.08

Amount shown under outstanding recovery includes Rs. 1.03 crore which was outstanding for more than 10 years. This was indicative of the fact that no sincere efforts were made by ZPs and monitoring cell to realize the old outstanding amounts.

<sup>&</sup>lt;sup>1</sup> Source: These figures are based on the information given by Director, Panchayati Raj, Uttar Pradesh, Lucknow.

<sup>&</sup>lt;sup>2</sup> Source: These figures are based on the information given by Dy. Director, Zila Panchayat Monitoring Cell Lucknow and not based on the report of Audit.

					( <b>R</b>	s. in crore)	
	Year 2004-05						
Name of	Γ			Tatal		<u>Olasia a</u>	
Name of				Total		Closing	
Unit	No. of Units	O.B.	Receipt	Receipt	Expenditure	Balance	
ZP	41	175.33	273.44	448.77	294.91	153.86	
KP	105	26.21	88.92	115.13	79.69	35.44	
GP	1668	10.43	43.47	53.90	43.38	10.52	
Total	1814	211.97	405.83	617.80	417.98	199.82	

# 1.5.6 FINANCIAL POSITION OF ZPs,KPs and GPs Audited during the year 2005-06 (As appendix VI to VIII)

Government did not frame rules and manuals for preparation of budget and accounts in PRIs in tune with the revised accounting formats. This contributed to the poor accounting and financial reporting by the PRIs.

# **1.6 Organisational structure and accountability**

1.6.2 Different tiers of PRIs function under the overall direction of six committees for different works as detailed under:-

S.NO.	NAME OF THE COMMITTEE	WORK OF THE COMMITTEE	CHAIRMAN OF ZP/ KP/GP
1.	Planning and Development Committee	1.To prepare plan for development of ZP area. 2.Implementation of programmes related to Agricultural live stock and poverty eradication.	Adhyaksha/ Pramukh/ Pradhan
2.	Administrative Committee	All cases related to the establishment of ZP Staff. Cases related to the rationing shops.	Adhyaksha/ Pramukh/ Pradhan
3.	Education Committee	Elementary education, Adult and non formal education and implementation of programme of adult literacy.	Upadhyaksha/ Upapramukh/ Upaparadhan
4.	Works Committee	To carry all types of construction and maintenance work and to ensure its quality.	Any elected member of the Body
5.	Water Management Committee	Proper management and maintenance of Tube wells and plans of drinking water.	Upadhyaksha/ Upapramukh/ Upaparadhan
6.	Health & Welfare Committee	Medical, Health & Family Planning and Social Welfare, Specially Programmes related to Women and Child Welfare	Any elected member of the Body

# 1.7 Preparation of Annual Budget

Although there exists provision for preparation of an annual budget by each unit of PRIs under the existing accounting rules, none of the test checked KPs and GPs had prepared the annual budget.

# 1.8 Accounting Arrangement

Accounts are being maintained by Accountant/Account Clerk in Zila Panchayat and Kshetra Panchayat and by Chartered Accountant/Village Development Officer in Gram Panchayat. The Government of Uttar Pradesh accepted (March 2003) Budget and Accounts formats for PRI prescribed by the C&AG of India. But it had not been implemented in the first and second tier (Zila Panchayat and Kshetra Panchayats) whereas in third tier (Gram Panchayats) Chartered Accountants are maintaining the accounts in 52001 GPs. Accounts up to the year 2003-04 have been maintained by CAs in respect of 52001 Gram Panchayats. Accounts for the year 2004-05 and 2005-06 are in the process.

# 1.9 Audit Arrangement

The Chief Audit Officer (**CAO**), Cooperative Societies and Panchayats acts as Primary Auditor for all three tiers of PRIs through the District Audit Officer (**DAO**) at district level. Audit by C &AG of India flows out of the entrustment of Technical Guidance and Supervision under section 20(1) of the C&AG's (DPC) Act, 1971 as well as from section 14 of the DPC Act, wherever applicable.

# 1.10 Audit Coverage

Test audit of the accounts of 41 Zila Panchayats (**Appendix-I**), 105 Kshetra Panchayats (**Appendix-II**) and 1668 Gram Panchayats (**Appendix-III**) for the year 2004-05 was conducted during 2005-06. The important audit findings are summarized in the succeeding paragraphs and chapters.

# 1.11 Comments on Accounts

## 1.11.1 Irregular transfer of Rs. 88.72 lakh.

As per rule, grants received from the Government should be deposited in PLA account in treasury. Any withdrawal from PLA could be made for payment only. Scruitiny of records of ZP, Bagpat revealed that Rs. 40.00 lakh was drawn from PLA account and transferred to Punjab National Bank account. Similarly in ZP, Moradabad Rs. 47.65 lakh and Rs. 1.07 lakh was transferred from PLA to Zila Sahkari Bank and District Co-operative Bank respectively during August 2003 - March 2005 without prior approval of the State Government.

#### **1.11.2** Difference in Accounts

The opening balance of the 5 Zila Panchayats on 1<sup>st</sup> April 2004 under Sampoorna Gramin Rojagar Yojana (SGRY) on the basis of the utilization certificates made available to the directorate and as per records provided to audit were, as under:-

S1.	Name of Z.P.	Amount as per records	Amount as reported	Difference
No.		provided to Audit	to Directorate	
1	Ghaziabad	100.00	103.29	-3.25
2	Jaunpur	188.38	275.26	-86.88
3	Lucknow	63.20	100.14	-36.94
4	Mathura	66.10	103.83	-37.73
5	Sultanpur	44.90	98.63	-53.73
	Total	462.58	681.15	-218.53

(Rs. in lakh)

Evidently, the inflated figures were reported to higher authorities to obtain higher amount of grant.

The matter was referred to the Deputy Director, Monitoring (Cell), Zila Panchayat, Uttar Pradesh Government (June 2006), reply was awaited.

#### 1.11.3 Value of Food grains not taken in accounts.

Under SGRY, food grains were being received and distributed as part of wages along with minimum of 25% of the wages in cash. The position of food grains received and distributed in the test checked ZPs during 2004-05 was, as under:-

		Quantity		Quantity	Money
		Received from	Money Value	Distributed in	Value in
Sl.no.	Name of unit	DRDA in Qntl	in Crores	Qntl.	Crores
1	Allahabad	53216.41	2.66	N.A	-
2	Balrampur	N.A	-	17674.00	0.88
3	Gorakhpur	3157.90	0.22	1850.00	0.13
4	Mahamaya Nagar	N.A	-	15102.36	0.76
5	Moradabad	18325.67	0.92	12176.00	0.61
6	Rampur	6538.00	0.33	5552.00	0.28
7	Shrawasti	12614.00	0.63	12605.54	0.63
8	Siddharth Nagar	5488.67	0.38	3334.41	0.23
9	Sultanpur	8791.22	0.44	4954.95	0.25
	Total	108131.87	5.58	73249.26	3.77

From the above table it would be seen that against the lifited quantity of 1081.32 MT of food grains, costing Rs. 5.58 crore, the ZPs could distribute only 732.49 MT of food grains costing Rs. 3.77 crore. Thus the shortfall in distribution was to the extent of 32percent It was also noticed that the cost of food grains as lifted and distributed was not incorporated in budget and accounts of ZPs, though the cost food grains was forming part of the wages. Due to this, the exact financial position could not be reflected in accounts.

# 1.12 Lack of Internal Control

The monitoring cell of PRIs is responsible for watching distribution and utilization of grant, collection of revenues from own resources, maintenance of accounts in the format prescribed by C&AG and settlement of objections raised by audit. The main objectives of sound internal control systems in an organization are:-

✤ Promoting orderly, economical, efficient, and effective operations and quality products and services consistent with the organization's missions;

Safeguarding resources against loss due to waste, abuse, mismanagement, errors and fraud and irregularities;

Adhering to laws, regulations, and management directives; and

• Developing and maintaining reliable financial and management data and fairly disclosing that data in timely reports.

During test audit of the accounts of PRIs for the year 2002-03 to 2004-05, numerous cases of poor financial management and financial irregularities resulting in infructuous and excess expenditures, and loss of revenue etc were noticed as detailed in Para which revealed that the accounting system and internal controls were extremely weak in PRIs.

# 1.13 Recommendations and Conclusions

Internal Control and monitoring mechanism at the level of the Panchayati Raj Department and Rural Development Department as well as at the level of individual PRIs relating to the following areas needs to be strengthened :-

• Implementation of Budget and Accounts formats prescribed by the C&AG.

 Proper and timely maintenance of Accounts. Un-reconciled differences should be adjusted/ rectified immediately.

# CHAPTER II

# **RESULTS OF AUDIT**

# **2.1** Loss of Rs. 1.58 crore on depositing the funds injudiciously in district co-operative bank.

According to rule 101 of Zila Panchayat (ZP) Act, 1961 all financial transactions by ZP would be done through Zila Nidhi in which all amounts including Government Grants would be deposited. Zila Nidhi shall be kept in the government treasury, sub treasury or in the bank to which the government business has been made over or with the previous sanction of State Government in one or more of the scheduled bank or cooperative bank specified by it in this behalf.

Scrutiny of records of ZP, Balrampur (February 2006) revealed that the ZP was operating its accounts (1998) in violation of rules in the District Cooperative Bank Ltd., Gonda Branch, Balrampur, a non scheduled bank. Since the functioning of the cooperative bank was found unreliable and doubtful, the Reserve Bank of India rejected (August 2002) the license application to carry on banking business. As a result, the banking transaction was ceased and the amount of Rs. 1.58<sup>\*</sup> crore lying unutilized in the bank could not be utilized for the purposes for which funds were given.

Regarding opening of Bank account in non scheduled bank, the ZP could not produce any previous sanction of the State Government which was essential for the said purpose.

Matter was reported to the Government in May, 2006. The reply has not been received till date.

<sup>\*</sup> Government Grant Rs. 128.74 lakh, Antyodaya Yojana Rs. 1.53 lakh, Grant from DRDA Rs. 12.20 lakh and Zila Nidhi (own revenue) Rs. 15.51 lakh.

#### 2.2 Unfruitful expenditure of Rs. 79.25 lakh on construction of women's hostel.

In order to make education more effective in rural areas and to make available a permanent source of income of Zila Panchayat (ZP), the project of a hostel for accommodation of four hundred girl students in the premises of Normal school in Baraut was prepared at a cost of Rs.1.41 crore. Financial sanction for construction of Women's Hostel at Baraut, Bagpat district was accorded by Government (April 1995) and Rs. 89.36 lakh was sanctioned (74.36 lakh for construction of Hostel and Rs. 15.00 lakh for furnishing). Jal Nigam was nominated as implementing agency for the construction of the Hostel. The construction of the Hostel to the capacity of 100 girl students was completed and handed over to ZP in 1999-2000.

Scrutiny of records of ZP, Baghpat (February 2006) revealed that the construction of hostel was made without any assessment regarding number of girl students in rural areas. Efforts were made through news papers since January, 2000 to provide hostel facilities to girls but due to non availability of candidates the same could not succeed and as a result, the very purpose of construction of the hostel building was not served.

Further scrutiny revealed that upto March, 2006 a sum of Rs. 2.89 lakh was paid to a security agency. Even after expiry of five years the functioning of the Hostel could not be operationalised and expenditure of Rs. 79.25 lakh on its construction etc. remained unfruitful and the desired objectives remained unfulfilled. Due to lack of prior planning, evaluation and study before construction of hostel the expenditure on the project was unfruitful. The additional Chief Executive Officer (ZP) Baghpat stated (February 2006) that to protect the property of Zila Panchayat, it was essential to provide security to the hostel.

Matter was reported to the Government (June 2006). Reply was awaited.

## 2.3 Unauthorised Diversions of Rs. 1.72 crore

Two Zila Panchayats, one Kshetra Panchayat and seventeen Gram Panchayats diverted a total sum of Rs. 82.39 lakh unauthorisely from one scheme to another in violation of scheme guidelines, affecting implementation of scheme for which these funds were provided as per details given below:-

Sl.	Name of Unit	Year	Scheme from	Purpose for which	Amount
No.			which diverted	diverted	(Rs. In
					lakh)
1	Zila Panchayat	2003-04	Sampoorna	Loan to Chief	60.00
	Kushinagar		Gramin Rozgar	Development	
			Yojna	officer for	
				Ambedakar Gram	
				Nali, Kharanja	
				works	
2	-do-	1999-2000	-do-	Administrative	89.92
		to 2004-05		expenses	
3	Zila Panchayat	2002-03	-do-	Draught relief	14.38
	Hardoi			programme	
4	Kshetra	1990-91	Nirbal Varg	Invested in saving	3.30
	Panchayat		Avas Yojna	accounts at Post	
	Ekauna Srawasti			office	
5	17 Gram	2003-04 &	Sampoorna	Repair of Hand	4.71
1	Panchayats	2004-05	Gramin Rozgar	Pumps	
	(Appendix –IV)		Yojna		
				Total	172.31

The matter was reffered to the Government (May 2006), reply awaited.

### 2.4 Unfruitful expenditure of Rs. 19.90 lakh on construction of RCC culvert

Administrative and financial approval for construction of RCC culvert in Vedupar to Virvat road via. Vintoli on old Basi river Kshetra Panchayat, Tamkuhi District Kushinagar was accorded (March 2001) for Rs. 20.84 lakh. The estimate of Rs. 20.84 lakh was sent to Government for technical approval by Zila Panchayat (13<sup>th</sup> Feb 2003). A sum of Rs. 18.34 lakh was released to Zila Panchayat by State Government out of Purvanchal Vikas Nidhi and Rs. 2.50 lakh out of Vidhayak Nidhi. A scrutiny of records (March 2006) of Zila Panchayat, Kushinagar revealed the following:-

1. On the basis of the soil testing report of proposed site, at least 20 meter span culvert was needed, but ZP sent an estimate of 18 mtr. span R.C.C. culvert for technical sanction to the Government. Sanction was not communicated (March 2006).

2. Three tenders were shown as received (27 March 2002) and the lowest tender of Rs. 20.34 lakh was accepted. However the contractor had already started the work before receipt of the tender on 11 Feb 2002 and had executed the work costing Rs. 3.74 lakh to this date.

3. The contractor continued the work till March 2004 and further execution was stopped without completion work of inter media and filler material in gaps of expantion joints which were essential items of the work for the construction of culvert. The contractor had been paid Rs. 17.40 lakh for his executed work.

4. It was noticed that the expenditure of Rs. 2.50 lakh was incurred by department on execution (between March & September 2003) of earth work in embankment on muster roll basis from Vidhayak Nidhi through these items of work were part of the tender thereby extending undue benefit to the contractor.

5. Though the construction work was stopped by the contractor in March 2004 yet no action had been taken against him except for issuing notices between July 2004 and January 2006 and work was lying in abandoned condition till March 2006.

In reply, the ZP had accepted (March 2006) the facts. Thus Rs. 19.90 lakh spent on construction had remained unfruitful as yet.

Matter was referred to the government (March 2006). Reply was awaited.

16

#### 2.5 Loss of Rs. 8.93 lakh due to irregularity in assessment of taxes.

According to Uttar Pradesh Zila Panchayat (Imposition, Assessment and Recovery of Estate and Property Tax) Rules, 1994 provision for assessment of the tax of current year has to be made on the basis of total taxable income of the previous financial year. Tax payers had a right to appeal under section 135 to 136 of the Act against the tax assessment and the prescribed authority was to give orders in writing in which reasons for the decision would be incorporated.

Scrutiny of records of Zila Panchayat Sant Kabir Nagar (March 2006) revealed that in 1998-99, the imposed tax was either reduced or exempted by the Tax Assessment Officer (T.A.O.) in appeal without any valid recorded reasons thus giving undue favour to selected assesses resulting in loss of Rs. 8.39 lakh.

Reduction in tax could be done only after obtaining of relevant valid documents from the tax payees. In reply the Additional Chief Executive Officer, ZP, Sant Kabir Nagar, while admitting the facts, stated (March 2006) that action was been taken against the concerned officials.

The matter was brought to the notice of the Government (May 2006). Reply was awaited.

# **2.6** Diversion of fund of Rs. 29 lakh and non crediting of Rs. 1.34 crore in Government account

Integrated Rural Development Scheme introduced in in the State in October 1980, inter alia covered the aims and objectives of the Local Development and Antodaya Scheme already running in the state. Government imposed (August 1981) a ban on utilization of available balance at the close of July 1981 out of grants sanctioned to Zila Panchayat (ZP) for Local Development Special Component Plan and Antodaya Schemes. It was directed by the Government that the residual amount of the schemes closed after launching of IRDP scheme would be deposited in receipt head (0515-Other Rural Development Programme 800-Other Receipts - 02 Unused money of Local Development and Antyodaya).

Scrutiny of the records of four ZPs (as per appendix-V) revealed that a total amount of Rs. 5.22 crore was received under these schemes out of which only Rs. 4.50 crore was distributed upto to the beneficiaries leaving a balance of Rs. 72.30 lakh. Out of the balance, Rs. 63.93 lakh was deposited in July and August 1984 in the receipt head and the remaining balance Rs. 8.37 lakh along with recovered amount of loan and interest of Rs 125.32 lakh from beneficiaries under old scheme was invested in post office to boost the target of National saving in the concerned districts. Out of tihis invested amount of Rs. 1.34 crore, Rs. 29 lakh were diverted upto March 2006 towards establishment expenses. The remaining amount of Rs. 1.05 crore has not been deposited in Government account.

The ZPs in reply stated (March 2006) that after getting permission from the State Government the whole amount would be deposited in the treasury. Reply was not tenable because the residual and the recovered amount along with interest was to be credited to the Government account and therefore, no further permission for depositing the recovered amount was required.

The matter was referred to the Government (August 2006). Reply awaited.

## 2.7 Unauthorised expenditure of Rs. 10.79 lakh on work

Earth work on 2 km. link road from Mahadipur to Chakmahani and construction work of 5 mts. Span R.C.C. culvert at the cost of Rs. 10.80 lakh was sanctioned from Sansad Nidhi (MP LAD Fund) in the year 2002-03. Junior Engineer (JE) Rural Engineering Service (RES) was nominated (June 2003) work incharge by Block Development Officer (BDO) and was directed to do spot verification of the site before commencement of the work and also to ensure that during the last five years no similar work was executed by another agency. Transparency in the work was to be maintained and the work incharge was to take technical advice from Assistant Engineer (RES). In between 13 Jun 2003 to 6 Feb 2004 Rs. 10.79<sup>\*</sup> lakh were paid to the work in charge for this work.

Scrutiny of the records (Feb 2006) of Kshetra Panchayat Khalilabad Distt. Sant Kabeer Nagar revealed the following irregularities:-

(i) The work incharge (JE) neither made detailed survey report nor obtained NOC from other working agencies in that area i.e. Gram Sabha, Zila Panchayat and other Government department.

(ii) Technical approval was not obtained.

(iii) The details of Muster Roll number, MB No. & page number as well as the signature of the issuing officer was not found on the Muster Roll. Daily attendance of the labourers was not certified.

(iv)- Of the total payment of Rs. 10.79 lakh made against the work, the work incharge had shown the payment of Rs. 4.02 lakh on materials (Bricks, Cement, sand etc.) without its measurement and entry in the stock register, while payment of Rs. 2.35 lakh was made without measurement. Payment of Rs. 4.42 lakh was paid on wrong measurement, which also include the work got executed by the J.E. between 1<sup>st</sup> June and 10<sup>th</sup> June 2003 costing Rs. 1.16 lakh before the work order issued on 11<sup>th</sup> June 2003.

In the work completion certificate it was shown that the work started on 1 July 2003 and ended on 30 September, 2003. The executed work was not certified by AE.

Thus, payment of Rs. 10.79 lakh was made on execution of doubtful work.

On being pointed out the department accepted the objection and stated that the work incharge (JE) had been asked to clarify on the matter. As of July 2007 neither any report of departmental enquiry has been setup nor any action taken on the

<sup>&</sup>lt;sup>\*</sup> Rs. 2 lakh on 13 Jun 2003, 2,99,988 on 23 Jun 2003, 1,99,984 on 25 Jul 2003, 3,27,605 on 29 Aug 2003, 23,625 on 15 Sep 2003 and 27,840 on 6 Feb 2004.

serving JE. Thus, lack of proper monitoring by BDO led to unauthorized/doubtful expenditure of Rs. 10.79 lakh.

The matter was referred to the government (June 2006). Reply awaited till date.

# 2.8 Non-deduction of Trade Tax of Rs. 7.11 lakh

As per 8-D of U.P. Trade Tax-Act, Trade Tax @ 4% was to be deducted from the bills to be paid to the suppliers/contractors in lieu of work done or material supplied. Deductions made at source were to be deposited in the Government Account.

Scrutiny of records of following Kshetra Panchayats revealed that during the year 2003-04 and 2004-05 trade tax amounting to Rs.7.11 lakh had not been deducted from the bill of the contractors/suppliers as per details given below:-

				(Rs. in lakh)
Sl.No.	Name of Kshtra	District	Amount of	Amount of non
	Panchyat		Payment	deduction of Trade Tax
1	Joya	J.P. Nagar	12.36	0.49
2	Nawabganj	Bareilly	6.16	0.25
3	Gadwar	Ballia	72.95	2.92
4	Lalganj	Azamgarh	86.28	3.45
		Total	177.75	7.11

This resulted in the revenue loss of Rs. 7.11 lakh. Responsibilities for the loss had

not been fixed, though such lapses had been pointed out by audit earlier also.

# 2.9 Non deduction of Income Tax amounting Rs. 2.55 lakh and deducted amount Rs. 3.44 lakh was not deposited.

As per Income Tax Act,1961 (Article 194 C) Income tax @ 2.24 percent was to be deducted from the bills of the contractors/suppliers and the deducted amount should be deposited under the concerned head.

Scruitny of records of 10 Kshetra Panchayats (KP) and 1 Zila Panchayat (ZP) revealed that during the period 2003-04 and 2004-05 (as per Appendix-VI) Income Tax amounting to Rs. 2.55 lakh was not deducted from the bills of the contractor/suppliers and

income tax amounting to Rs. 3.44 lakh though deducted from the bills were not deposited under the concerned receipt head. Responsibility for this lapse had not been fixed.

# 2.10 Unfruitful expenditure of Rs. 3.40 crore on incomplete works

According to para 5.2 & 5.4 (xiv) of the Sampoorna Gramin Rojgar Yojna (SGRY) guidelines, the District Rural Development Agency (DRDA) was to release funds to Zila Panchayat (ZP) in two installments. The second installment was to be released on producing a certificate to the effect that works which started two years ago had been completed.

Scrutiny of records of ZP Allahabad (May 2005) and further information collected (July 2006) revealed that 195 works were sanctioned between 2000-05 at an estimated cost of Rs. 6.68 crore. In violation of guidelines, against the estimated cost of Rs. 6.68 crore for 195 works (Appendix-VII) whole of the amount of Rs. 6.68 crore was released by DRDA to ZP Allahabad between August 2001 to March 2005. The ZP Allahabad incurred an expenditure of Rs. 3.40 crore up to March 2005 and there after further execution was stopped due to disputes at site of these works. As per guidelines instead of releasing the whole amount in a singal installment, it should have been released in two installments and the amount of the second installment should have been made only after producing a certificate of completion of work against the amount release in first installment.

			(Rs. in Crore)					
Years	No. of works	Eastimated cost	Amount DRDA	released by	Expenditure by ZP			
2000-01	4	0.15	DRDA	0.15	0.07			
2001-02	14	0.62		0.62	0.59			
2002-03	43	1.27		1.27	0.75			
2003-04	95	3.31		3.31	1.54			
2004-05	39	1.33		1.33	0.45			
TOTAL	195	6.68		6.68	3.40			

The year wise position of this work are detailed below:-

Thus, by making a departure from the SGRY guidelines, the amount of Rs. 3.28 crore had remained blocked after March 2005 beside renerding the expenditure of Rs. 3.40 crore as unfruitful.

The matter was referred to the government (August 2006). Reply awaited.

### 2.11 Misappropriation of Rs. 6.34 lakh from M.P. LAD.

The construction of the 4.75 kms "link road from Tulsipur Itwa to Kather, (Pipra on Gaura Itwa road to Kather)" was decided to be made by the District Core Team of the road networks Balrampur and the work was approved (September 2002) by the Zila Panchayat (ZP) Balrampur under Pradhan Mantri Gramin Sadak Yojna (PMGSY). The Public Works Department was the Project Implementing Unit (PIU) in respect of PMGSY works in the district. The work commenced in September 2004 and was completed in July 2005. Meanwhile, District Rural Development Agency (DRDA) Balrampur sanctioned (Aug. 2003) Rs. 6.40 lakh to Kshetra Panchayat (KP) Gaisri for construction of an intervening portion<sup>3</sup> of 1.00 km length the same link road and 2 culverts from Sansad Nidhi<sup>4</sup>.

Scrutiny of records of KP, Gainsari (Dec' 05) and further information collected (Aug 2006) revealed that KP utilized Rs. 6.34 lakh during 2003-04 on laying of Kharanja and the construction of culverts on the said portion of road despite the fact that it was already

<sup>&</sup>lt;sup>3</sup> Pipara to Kather

<sup>&</sup>lt;sup>4</sup> Member of Parliament Local Area Development Fund (MPLADS)

sanctioned under PMGSY. Further, it was ascertained (August 2006) from PIU that no work was done by any other agency or under any other scheme on the said road before the commencement of work by it and work from zero point to coating stage was covered under PMGSY. The test-check of the records of KP further revealed the following serious irregularities.

i) While 3 masons were shown engaged on work for culvert construction on Muster Roll from 2 January 2004 to 11 January 2004, the procurement of material i.e. iron bars, cement was made on14 & 18 Jan 2004 after the completion of the work.

ii) No stock register was maintained to indicate the dates of the receipt of the material including bricks to indicate the dates of their receipts from the suppliers and payments made to them against these supplies.

iii) Although JE reported that the bricks were uprooted from the pavement of the road by unknown persons (Oct 2004), no FIR was lodged for the stolen bricks.

Thus, contrary evidences as given above indicated that Rs 6.34 lakh was misappropriated by KP by submitting forged bills for construction of the link road.

# 2.12 IRREGULAR EXPENDITURE OF RS. 74.96 LAKH

As per guidelines issued<sup>5</sup> by Government of India, Sampoorna Gramin Rojgar Yojana (SGRY) should primarily be labour oriented and labour and material component of expenditure to be maintained in the ratio of 80:20. The construction of metallic roads was to be avoided.

<sup>&</sup>lt;sup>5</sup> Para 6.5.2(f) of SGRY Guidelines

Scrutiny of records of Zila Panchayat (ZP), Allahabad (May 2005) and further information collected (July 2007) revealed that contrary to these guidelines, Rs. 74.96 lakh were spent on construction of the following metallic road :-

	•	1 1 1 \
1120	ın	Inizhi
11.3.	111	lakh)

SL.	Kchhetra	Name Of The Work	Sanctioned	Amount Of	Material	Labour	Mandays
NO	Panchayat		Amount	Expenditure			generated
1.	Mauaima	Link road from Main road to village	9.74	9.42	8.23	1.39	2058
		Mukimullah to Chhitemau					
2.	Soraon	From Allahabad Faizabad Road to	8.53	2.83	1.95	0.88	1520
		Lal Khatoon link road					
3.	Kaudihar	From Asrauli village to Smt. Seema	3.64	0.38	0.38	0	0
		Devi member's house					
4.	Dhanupur	From Kaudi Marg to Chaksaran link	9.86	9.78	8.34	1.44	2486
	-	road					
5.	Bahadurpur	Link road situated at Jamunipur Maa	5.56	5.54	4.99	0.55	960
	-	Andri Dham					
6.	Pratappur	At Bari Janghai Marg, From	7.68	7.53	6.28	1.25	2155
		Champapur Chanethu to Mahuapur					
		link road.					
7.	Saidabad	From G.T.Road to Village Member's	5.75	5.70	4.88	0.82	1410
		place					
8.	Baharia	From Karnaipur Dadoopur road to	3.89	3.79	3.04	0.75	1293
		Baghaula link road					
9.	Baharia	14.5 km. from Phoolpur branch to	7.15	6.95	5.46	1.49	2576
		village Dhamroor					
10.	Baharia	From Chaimalpur Sikandra to PWD	8.09	8.01	6.60	1.41	2420
		road					
11.	Baharia	From Gopalapur (Ambedkar Gram)	5.42	5.33	4.23	1.10	1900
		to Chamroopur link road					
12.	Handia	From Handia G.T.road to Railway	9.84	9.70	7.53	2.17	3739
		line Rigda (Village Upardaha)					
		TOTAL	85.15	74.96	61.91	13.25	22517

Thus, out of of Rs. 74.96 lakh expenditure of only Rs. 13.25 lakh was made towards labour as against Rs. 60.00 lakh resulting in reduction in generation of employment and loss of 78000 man days.

In reply, the department stated (May 2005) that the metallization of roads was approved by the ZP. However, ZP assured to avoid such incidence in future.

The matter was referred to the government (August 2006); reply was awaited.

#### 2.13 PROCEDURAL LAPSES IN PAYMENT OF RS. 13.99 LAKH

According to para 5.16.2 of guidelines of Sampoorna Gramin Rojgar Yojna (SGRY), payment of wages to labourers should be made on a weekly basis in presence of the elected members of Panchayats .The category and identity of the labourer e.g. SC/ST/Women/Rojgar number. etc should invariably be recorded in the Muster Roll (MR) before making the payment. Further, MR should bear the serial number and signature of issuing authority. The details of payment regarding cash and food grains coupon number should also be made in the MR and after each payment, a remark 'paid and cancelled' should be given by the competent authority on the face of the MR.

Scrutiny of records of Zila Panchayat (ZP) Shahjahanpur (March 2006) and six Gram Panchayats (as per appendix-VIII) revealed that the expenditure of Rs 13.99 lakh was made towards wages incurred on the construction of five\* link roads through the muster rolls.

Scrutiny of the muster rolls revealed that disbursement of wages to the labourers was shown to be made without acknowledging receipts from the labourers in token of payments made to them. Further, details and category of the labourers engaged on each of the works and number of coupon used for distribution of food grains to the labourers were not recorded in MR.

Thus, the expenditure of Rs. 13.99 lakh was incurred towards payment of wages without any proof and identity of the labourers.

The matter was referred to the Government (August 2006); reply was awaited.

<sup>\* 1</sup> Kumirakha TO Kabra – 1 Km.-Earth Work Rs. 1.24 lakh, 2 Himmatpur to Badiankalan-2 kms.-Earth work Rs. 2.31 lakh, 3 Balance work of Chauhanapur-2750 mts Rs. 2.89 lakh, 4 Dhaka Ghanshyampur to Jikraina-3kms-Earth work Rs. 3.22 lakh, 5 Lakhuapur Road to Sauwaya Phagalpur-2.20 kms-Earth work Rs. 2.28 lakh **Total** 11.94 lakh.

### 2.14 Wrong reporting of achievements under Indira Awas Yojna.

Indira Awas Yojna launched in July, 1985, envisaged construction of small and cheap houses for SCs/STs and below poverty line population residing in rural areas. The unit cost of each house was fixed Rs. 20000 (Ist installment Rs. 10000, IInd installment Rs 7000) and IIIrd installment Rs. 3000 in the form of sanitary latrines and smokeless oven. For upgradation, the unit cost was Rs. 10000 per house. The completion report was to be sent to the DRDA only after receiving utilization certificate from the beneficiaries and physical verification of the site.

Scruitony of records of Kshetra Panchayat Paraspur district Gonda revealed that Rs. 71.50 lakh was provided in the year 2003-04 by District Rural Development Agency Gonda for construction of 313 new houses and upgradation of 89 houses. Funds of Rs. 54.48 lakh were made available direct to the beneficiaries and Rs 4.85 lakh was advanced to Gram Panchayat Adhikari work incharge for construction of latrines while Rs 12.17 lakh were lying as unspent balance in bank account of Kshetra Panchayat Paraspur. It was noticed that the utilization certificate for whole amount of Rs 71.50 lakh was submitted by the Block Development Officer, Paraspur to the District Development Officer, Gonda despite the fact that Rs. 12.17 lakh were still lying with the BDO as of July 2006. Thus physical and financial achievements were wrongly reported to the higher authorities.

The matter was reported to the Government (June 2006), reply was awaited.

# 2.15 Loss of food grains worth Rs. 30.32 lakh.

Scrutiny of records of food grains under Sampoorna Gramin Rojgar Yojana (SGRY) and information collected from District Rural Development Agency, Rampur and Uttar Pradesh Food & Essential Commodities Corporation, Rampur (Transport Agency) revealed difference between quantity of food grains supplied to Nigam godown by

Transport Agency and quantity of food grains reported by DRDA in the year 2004-05 as given below:-

Sl. No.	Name of the Nigam Godowns at Kshetra Panchayata	Quantity of food grains supplied by Transport Agency	Quantity of food grains shown as per DRDA report	Difference	Value of Food grains @ Rs. 830/qtl.(Economic cost)
1.	Chamrauwa	4474.90	3199.06	1275.84	10.59
2.	Milak	6200.54	4835.28	1365.26	11.33
3.	Saidnagar	5152.65	4463.77	688.88	5.72
4.	Bilaspur	5865.21	5631.35	233.82	1.94
5.	Shahabad	9688.46	9599.06	89.40	0.74
6.	Swar	8366.53	8366.33	0.20	0.00
	TOTAL	39748.29	36094.85	3653.40	30.32

(Figures in Quintals and value Rs. in lakh)

On being pointed out by audit, Chief Development Officer, Rampur stated (October 2006) that a committee had been constituted to enquire into the matter. The report of the committee was however awaited as of September 2007.

The matter was referred to the Government (May 2006). Reply was awaited.

Allahabad The (**Tara Chand Chauhan**) Deputy Accountant General Local Bodies,

Countersigned

Allahabad The (Narendra Singh) Principal Accountant General Uttar Pradesh Appendix-I

(Reference Chapter 1 para 1.5.6 and 1.10) Page no.10

# FINANCIAL POSITION OF ZILA PANCHAYATS

year 2004-05

(Rs. in lakh)

SI.		yea	ar 2004-05			
No.	NAME OF UNIT	0 B*	RECEIPT	TOTAL	EXP*	СВ*
1	Agra	287.32	545.72	833.04	679.84	153.20
2	Allahabad	1084.26	855.59	1939.85	865.81	1074.04
3	Azamgarh	925.79	1304.57	2230.36	1185.41	1044.95
4	Bagpat	320.59	293.26	613.85	287.47	326.38
5	Baharaich	358.98	1397.54	1756.52	1545.70	210.82
6	Ballia	804.50	853.42	1657.92	913.24	744.68
7	Balrampur	286.03	378.80	664.83	246.03	418.80
8	Barabanki	777.96	1193.64	1971.60	1151.07	820.53
9	Bareilly	355.96	658.17	1014.13	758.98	255.15
10	Bijnaur	719.51	724.43	1443.94	923.20	520.74
11	Chitrakoot	307.50	272.40	579.90	235.29	344.61
12	Faizabad	568.36	716.66	1285.02	679.62	605.40
13	Fatehpur	490.17	632.15	1122.32	837.52	284.80
14	Firozabad	632.89	388.37	1021.26	413.70	607.56
15	Gautam Buddh Nagar	24.63	205.37	230.00	198.84	31.16
16	Ghaziabad	417.09	511.04	928.13	532.48	395.65
17	Ghazipur	714.88	1063.93	1778.81	1280.38	498.43
18	Gorakhpur	629.92	1015.55	1645.47	1116.14	529.33
19	Hamirpur	404.34	244.26	648.60	179.61	468.99
20	Hardoi	272.88	1585.40	1858.28	1530.90	327.38
21	Jaunpur	590.24	1496.73	2086.97	1823.33	263.64
22	Jyotibaphule Nagar	127.18	432.40	559.58	387.54	172.04
23	Kaushambi	617.11	354.89	972.00	338.20	633.80
24	Kushinagar	416.19	859.33	1275.52	599.50	676.02
25	Lucknow	177.92	198.17	376.09	334.60	41.49
26	Mahamaya Nagar	157.13	325.99	483.12	425.67	57.45
27	Mainpuri	113.46	377.58	491.04	380.18	110.86
28	Mathura	466.46	643.21	1109.67	805.09	304.58
29	Mau	470.48	522.85	993.33	545.16	448.17
30	Mirzapur	395.21	784.99	1180.20	741.19	439.01
31	Moradabad	294.17	502.62	796.79	776.23	20.56
32	Pilibhit	147.82	340.45	488.27	306.23	182.04
33	Rampur	254.64	291.38	546.02	475.32	70.70
34	Santkabir Nagar	32.33	420.66	452.99	418.69	34.30
35	Santravidas Nagar	191.96	637.86	829.82	613.03	216.79
36	Shahzahanpur	264.54	622.29	886.83	784.63	102.20
37	Shrawasti	264.98	305.68	570.66	438.78	131.88
38	Siddharth Nagar	586.21	481.76	1067.97	588.23	479.74
39 40	Sitapur	432.39	1080.91	1513.30	1227.54	285.76
40	Sultanpur	792.97	1291.23	2084.20	1271.24	812.96
41	Varanasi	355.95	532.64	888.59	649.65	238.94
	Total	17532.90	27343.89	44876.79	29491.26	15385.53

• Opening balance (OB), Closing balance (CB), Expenditure (Exp)

•

# Appendix-II

Reference chapter-I para 1.5.6 and 1.10 page no. 8 & 10

# FINANCIAL POSITION OF KSHETRA PANCHAYATS

year 2004-05

(Rs. in lakh)

-						(Rs. in la	akh)
sl. no.	NAME OF UNIT	DISTRICT	ОВ	RECEIPT	TOTAL	EXP	СВ
1	Atmadpur	Agra	12.69	56.25	68.94	53.38	15.56
2	Fatehpursikri	Agra	26.45	55.63	82.08	39.99	42.09
3	Jaitpur Kala	Agra	10.49	41.87	52.36	32.91	19.45
4	Kairagarh	Agra	7.73	60.75	68.48	49.81	18.67
5	Pinhat	Agra	9.57	36.45	46.02	38.59	7.43
6	Sainya	Agra	18.39	56.91	75.30	56.32	18.98
7	Bahadurpur	Allahabad	2.86	118.88	121.74	76.75	44.99
8	Karchana	Allahabad	51.17	104.73	155.90	109.78	46.12
9	Kaurihar	Allahabad	10.55	157.00	167.55	152.23	15.32
10	Meja	Allahabad	4.18	173.94	178.12	171.20	6.92
11	Pratap Pur	Allahabad	30.33	161.16	191.49	153.66	37.83
12	Jahanaganj	Azamgarh	7.48	72.68	80.16	56.41	23.75
13	Lalganj	Azamgarh	63.67	80.18	143.85	117.87	25.98
14	Mahrajganj	Azamgarh	17.09	64.76	81.85	57.48	24.37
15	Rani Ki Sarai	Azamgarh	82.25	60.31	142.56	81.68	60.88
16	Tahbarpur	Azamgarh	43.13	64.94	108.07	87.02	21.05
17	Thekama	Azamgarh	55.07	89.97	145.04	106.20	38.84
18	Visheshwarganj	Baharaich	71.91	32.69	104.60	47.70	56.90
19	Bairia	Ballia	88.87	119.76	208.63	126.42	82.21
20	Dubhar	Ballia	47.58	159.06	206.64	107.29	99.35
21	Garwar	Ballia	70.33	194.97	265.30	145.47	119.83
22	Hanumanganj	Ballia	19.45	117.03	136.48	101.16	35.32
23	Rasara	Ballia	148.87	270.16	419.03	162.18	256.85
24	Gasadi	Balrampur	2.26	74.00	76.26	58.65	17.61
25	Pachpedwa	Balrampur	9.00	84.97	93.97	78.36	15.61
26	Tulsipur	Balrampur	38.05	56.24	94.29	64.33	29.96
27	Badokhar Khurd	Banda	9.00	144.05	153.05	69.72	83.33
28	Jaspura	Banda	16.58	103.48	120.06	77.87	42.19
29	Tindwari	Banda	18.91	173.39	192.30	137.85	54.45
30	Hadpura	Bareilly	3.59	70.51	74.10	37.61	36.49
31	Nawabganj	Bareilly	41.99	129.12	171.11	96.69	74.42
32	Aliganj	Etah	7.83	63.86	71.69	57.91	13.78
33	Bikapur	Faizabad	10.56	71.82	82.38	37.93	44.45
34	Bhojpur	Ghaziabad	12.20	71.16	83.36	60.39	22.97
35	Loni	Ghaziabad	36.17	25.65	61.82	26.13	35.69
36	Muradnagar	Ghaziabad	27.33	60.78	88.11	69.10	19.01
37	Rajapur	Ghaziabad	16.55	53.04	69.59	55.49	14.10
38	Bharahal	Gorakhpur	2.47	66.09	68.56	61.67	6.89
39	Gagha	Gorakhpur	11.61	67.49	79.10	48.09	31.01
40	Gohand	Hamirpur	49.95	108.82	158.77	118.73	40.04
41	Rath	Hamirpur	14.20	108.56	122.76	105.13	17.63
42	Sarila	Hamirpur	17.33	115.88	133.21	112.98	20.23
43	Sandila	Hardoi	24.83	81.78	106.61	43.41	63.20
44	Shahabad	Hardoi	11.72	60.32	72.04	33.60	38.44
45	Jalalpur	Jaunpur	39.75	55.81	95.56	41.22	54.34
46	Machhali Shahar	Jaunpur	116.05	128.04	244.09	167.98	76.11
47	Madiyahoo	Jaunpur	11.86	60.59	72.45	54.72	17.73

40			00 70	50.00	~~~~	50.00	~~~~
48	Mu. Badshahpur	Jaunpur	26.76	59.86	86.62	56.23	30.39
49	Amroha	J.P. Nagar	10.53	48.96	59.49	57.81	1.68
50	Dhanaura	J.P. Nagar	4.21	41.96	46.17	41.25	4.92
51	Gajraula	J.P. Nagar	3.85	45.03	48.88	39.11	9.77
52	Jotha	J.P. Nagar	10.83	67.75	78.58	66.05	12.53
53	Kaushambi	Kaushambi	7.07	109.07	116.14	87.88	28.26
54	Manjhanpur	Kaushambi	39.56	100.48	140.04	110.62	29.42
55	Mooratganj	Kaushambi	71.93	119.56	191.49	148.38	43.11
56	Bishunpur	Kushinagar	32.68	74.45	107.13	52.88	54.25
57	Kaptanganj	Kushinagar	31.27	148.66	179.93	134.03	45.90
58	Ramkola	Kushinagar	23.98	111.03	135.01	115.36	19.65
59	Behjam	Lakhimpur Khiri	3.16	58.52	61.68	38.54	23.14
60	Mohammadi	Lakhimpur Khiri	4.23	73.29	77.52	58.67	18.85
61	Nakha	Lakhimpur Khiri	3.69	58.86	62.55	48.09	14.46
62	Phoolbehar	Lakhimpur Khiri	3.96	70.06	74.02	36.02	38.00
63	Hansayan	Mahamaya Nagar	2.26	46.25	48.51	39.57	8.94
64	Hathras	Mahamaya Nagar	6.40	60.75	67.15	41.33	25.82
65	Mursan	Mahamaya Nagar	9.21	43.23	52.44	36.28	16.16
66	Sahpau	Mahamaya Nagar	33.20	38.64	71.84	57.15	14.69
67	Sasni	Mahamaya Nagar	31.70	71.64	103.34	65.64	37.70
68	Shahbad	Mahamaya Nagar	5.25	169.30	174.55	102.38	72.17
69	Jaiitpur	Mahoba	15.84	90.42	106.26	77.22	29.04
70	Kabrai	Mahoba	15.47	162.84	178.31	165.76	12.55
71	Panwari	Mahoba	15.74	131.92	147.66	104.32	43.34
72	Barnahal	Mainpuri	15.61	85.23	100.84	54.69	46.15
73	Ghiror	Mainpuri	22.68	74.68	97.36	62.93	34.43
74	Mainpuri	Mainpuri	24.00	143.09	167.09	117.65	49.44
75	Mohammdabad	Mau	7.82	57.10	64.92	48.48	16.44
76	Narayanpur	Mirzapur	24.05	83.47	107.52	70.31	37.21
77	Pahari	Mirzapur	43.38	90.60	133.98	82.53	51.45
78	Shikhar	Mirzapur	57.05	26.68	83.73	38.53	45.20
79	Milak	Rampur	10.79	126.76	137.55	83.06	43.20 54.49
80	Haisar Bazar	Sant Kabir Nagar	27.37	120.70	149.04	119.64	29.40
81	Khalilabad	Sant Kabir Nagar	10.97	152.02	162.99	135.28	29.40
82		-	4.20				
o∠ 83	Nathnagar	Sant Kabirnagar		180.98 96.43	185.18	165.33	19.85
	Aurai	Sant Ravidas Nagar	40.06		136.49	97.24	39.25
84	Digh	Sant Ravidas Nagar	32.77	90.52	123.29	100.88	22.41
85	Gyanpur	Sant Ravidas Nagar	26.61	68.72	95.33	68.72	26.61
86	Suriyavan	Sant Ravidas Nagar	22.48	72.92	95.40	54.44	40.96
87	Badholi	Santkabir Nagar	6.13	82.99	89.12	73.98	15.14
88	Mehdaul	Santkabir Nagar	25.34	67.70	93.04	84.77	8.27
89	Dadraula	Shahjahanpur	21.40	42.39	63.79	46.63	17.16
90	Jaitipur	Shahjahanpur	6.95	33.54	40.49	28.16	12.33
91	Tilhar	Shahjahanpur	3.04	25.55	28.59	23.36	5.23
92	Ekauna	Shrawasti	21.98	63.40	85.38	53.28	32.10
93	Gilaula	Shrawasti	73.84	84.88	158.72	122.59	36.13
94	Hariharpur Rani	Shrawasti	38.64	81.11	119.75	93.27	26.48
95	Jamunha	Shrawasti	18.15	81.91	100.06	39.70	60.36
96	Khairabad	Sitapur	10.82	61.49	72.31	62.63	9.68
97	Bhetua	Sultanpur	15.40	40.25	55.65	34.42	21.23
98	Dhanpatganj	Sultanpur	24.01	114.67	138.68	78.77	59.91
99	Dubeypur	Sultanpur	38.80	43.25	82.05	68.85	13.20
100	Kurebhar	Sultanpur	35.09	80.48	115.57	105.83	9.74
101	Santha	Sant Kabirnagar	6.32	52.41	58.73	31.14	27.59
		-					

102	Amethi	Sultanpur	0.00	0.00	0.00	0.00	0.00
103	Kadipur	Sultanpur	0.00	0.00	0.00	0.00	0.00
104	Musafirkhana	Sultanpur	0.00	0.00	0.00	0.00	0.00
105	Shankergarh	Allahabad	42.10	77.47	119.57	94.47	25.10
		Total	2620.53	8892.42	11512.95	7969.19	3543.76

Appendix-III Reference Chapter 1 para 1.5.6 and 1.10 page no.8 & 10

# Financial position of Gram Panchayats vear 2004-05

Financial position of Gram Panchayats							
		year 2004-05				(Rs. in	
SI. Name of Unit	K.P	District	Opening	Receipt	Total	Expendi	Closing
no.			balance			ture	balance
1 Agwar	Atmadpur	Aara	2.29	8.64	10.93	10.42	0.51
2 Aharan	Atmadpur	Agra Agra	0.36	14.65	15.01	12.81	2.20
3 Amanabad	Atmadpur	Agra	0.30	4.49	4.71	4.21	0.50
	•	-	0.22	1.86	2.53	2.26	0.30
4 Bahrampur 5 Barahan	Atmadpur Atmadpur	Agra Agra	10.63	19.42	2.55	24.46	5.59
6 Chawali	-	Agra	1.97	9.54	11.51	24.40 9.42	2.09
7 Chirhauli	Atmadpur	Agra	1.00	9.34 5.44	6.44	9.42 5.43	2.09
	Atmadpur	Agra		5.44 5.09	0.44 5.15	5.43	
8 Gharaira	Atmadpur	Agra	0.06				0.01
9 Jamalnagar	Atmadpur	Agra	2.00	3.30	5.30	4.47	0.83
10 Khediaddu	Atmadpur	Agra	3.18	6.99	10.17	8.78	1.39
11 Kurgawna	Atmadpur	Agra	0.20	6.07	6.27	5.48	0.79
12 Mitawali	Atmadpur	Agra	2.35	8.42	10.77	8.28	2.49
13 Mukhwar	Atmadpur	Agra	1.52	7.66	9.18	6.32	2.86
14 Naglabel	Atmadpur	Agra	0.16	3.61	3.77	3.56	0.21
15 Nayabas	Atmadpur	Agra	0.69	2.17	2.86	2.74	0.12
16 Sawain	Atmadpur	Agra	0.12	10.27	10.39	8.61	1.78
17 Siktara	Atmadpur	Agra	0.37	2.79	3.16	2.14	1.02
18 Surahra	Atmadpur	Agra	0.20	4.73	4.93	4.56	0.37
19 Tamasgarh	Atmadpur	Agra	0.39	3.41	3.80	3.17	0.63
20 Tehu	Atmadpur	Agra	0.20	16.28	16.48	15.02	1.46
21 Aulenda	Fatehpur Sikari	Agra	2.52	4.18	6.70	5.58	1.12
22 C. Char Hissa	Fatehpur Sikari	Agra	2.47	12.43	14.90	9.70	5.20
23 Dulhara	Fatehpur Sikari	Agra	1.43	4.12	5.55	4.56	0.99
24 Dura	Fatehpur Sikari	Agra	1.75	11.37	13.12	10.26	2.86
25 Jajau	Fatehpur Sikari	Agra	0.89	4.33	5.22	3.70	1.52
26 Korai	Fatehpur Sikari	Agra	1.55	6.25	7.80	7.09	0.71
27 Mandi mirzakhan	Fatehpur Sikari	Agra	1.66	5.04	6.70	4.56	2.14
28 Aruaaw	Holagarh	Allahabad	0.00	0.00	0.00	0.00	0.00
29 Babhanpur	Holagarh	Allahabad	0.00	0.00	0.00	0.00	0.00
30 Baladeeh	Holagarh	Allahabad	0.00	0.00	0.00	0.00	0.00
31 Barai harakh	Holagarh	Allahabad	0.00	0.00	0.00	0.00	0.00
32 Chandpur Saraibharat	Holagarh	Allahabad	0.00	0.00	0.00	0.00	0.00
33 Kalyanpur	Holagarh	Allahabad	0.00	0.00	0.00	0.00	0.00
34 Kripalpur	Holagarh	Allahabad	0.00	0.00	0.00	0.00	0.00
35 Madupur Ramnagar	Holagarh	Allahabad	0.00	0.00	0.00	0.00	0.00
36 Malapur	Holagarh	Allahabad	0.00	0.00	0.00	0.00	0.00
37 Mukundpur	Holagarh	Allahabad	0.00	0.00	0.00	0.00	0.00
38 Parsoni	Holagarh	Allahabad	0.00	0.00	0.00	0.00	0.00
39 Pashchimnara	Holagarh	Allahabad	0.00	0.00	0.00	0.00	0.00
40 Purab Nara	Holagarh	Allahabad	0.00	0.00	0.00	0.00	0.00
41 Purusottampur Malakia	Holagarh	Allahabad	0.00	0.00	0.00	0.00	0.00
42 Sulempur	Holagarh	Allahabad	0.00	0.00	0.00	0.00	0.00
43 Umaria Badal	Holagarh	Allahabad	0.00	0.00	0.00	0.00	0.00
44 Umariasari	Holagarh	Allahabad	0.00	0.00	0.00	0.00	0.00
45 Unchdeeh	Holagarh	Allahabad	0.00	0.00	0.00	0.00	0.00
46 Amrel	Jasra	Allahabad	0.00	0.00	0.00	0.00	0.00
			-			-	

47 Barakhas	Jasra	Allahabad	0.00	0.00	0.00	0.00	0.00
48 Bashawa	Jasra	Allahabad	0.00	0.00	0.00	0.00	0.00
49 Bhissuti	Jasra	Allahabad	0.00	0.00	0.00	0.00	0.00
50 Birbal	Jasra	Allahabad	0.00	0.00	0.00	0.00	0.00
51 Chamu	Jasra	Allahabad	0.00	0.00	0.00	0.00	0.00
52 Chhathara	Jasra	Allahabad	0.00	0.00	0.00	0.00	0.00
53 Chhiri	Jasra	Allahabad	0.00	0.00	0.00	0.00	0.00
54 Chilma Mauhani	Jasra	Allahabad	0.00	0.00	0.00	0.00	0.00
55 Chitauri	Jasra	Allahabad	0.00	0.00	0.00	0.00	0.00
56 Garaiyakala	Jasra	Allahabad	0.00	0.00	0.00	0.00	0.00
57 Iradatganj	Jasra	Allahabad	0.00	0.00	0.00	0.00	0.00
58 Jari	Jasra	Allahabad	0.00	0.00	0.00	0.00	0.00
59 Jasra	Jasra	Allahabad	0.00	0.00	0.00	0.00	0.00
60 Kaati	Jasra	Allahabad	0.00	0.00	0.00	0.00	0.00
61 Kanjasa	Jasra	Allahabad	0.00	0.00	0.00	0.00	0.00
62 Khatangiya	Jasra	Allahabad	0.00	0.00	0.00	0.00	0.00
63 Koori	Jasra	Allahabad	0.00	0.00	0.00	0.00	0.00
64 Maanpur	Jasra	Allahabad	0.00	0.00	0.00	0.00	0.00
65 Mankawar	Jasra	Allahabad	0.00	0.00	0.00	0.00	0.00
66 Pachwar	Jasra	Allahabad	0.00	0.00	0.00	0.00	0.00
67 Pandar	Jasra	Allahabad	0.00	0.00	0.00	0.00	0.00
68 Parbejabad	Jasra	Allahabad	0.00	0.00	0.00	0.00	0.00
69 Piprand	Jasra	Allahabad	0.00	0.00	0.00	0.00	0.00
70 Rampur	Jasra	Allahabad	0.00	0.00	0.00	0.00	0.00
71 Sarseri	Jasra	Allahabad	0.00	0.00	0.00	0.00	0.00
72 SemraKalbana	Jasra	Allahabad	0.00	0.00	0.00	0.00	0.00
73 Sendhuwar	Jasra	Allahabad	0.00	0.00	0.00	0.00	0.00
74 Tatarganj	Jasra	Allahabad	0.00	0.00	0.00	0.00	0.00
75 Tikri Kala	Jasra	Allahabad	0.00	0.00	0.00	0.00	0.00
76 Weekar	Jasra	Allahabad	0.00	0.00	0.00	0.00	0.00
77 Bagaura	Manda	Allahabad	0.00	0.00	0.00	0.00	0.00
78 Bedauli	Manda	Allahabad	0.00	0.00	0.00	0.00	0.00
79 Badauha	Manda	Allahabad	0.00	0.00	0.00	0.00	0.00
80 Chilbila	Manda	Allahabad	0.00	0.00	0.00	0.00	0.00
81 Daswar	Manda	Allahabad	0.00	0.00	0.00	0.00	0.00
82 Dadiya	Manda	Allahabad	0.00	0.00	0.00	0.00	0.00
83 Geruadih	Manda	Allahabad	0.00	0.00	0.00	0.00	0.00
84 Girdharpur	Manda	Allahabad	0.00	0.00	0.00	0.00	0.00
85 Hata	Manda	Allahabad	0.00	0.00	0.00	0.00	0.00
86 Khurma	Manda	Allahabad	0.00	0.00	0.00	0.00	0.00
87 Mahewakala	Manda	Allahabad	0.00	0.00	0.00	0.00	0.00
88 Madar	Manda	Allahabad	0.00	0.00	0.00	0.00	0.00
89 Mahuwari	Manda	Allahabad	0.00	0.00	0.00	0.00	0.00
90 Manda	Manda	Allahabad	0.00	0.00	0.00	0.00	0.00
91 Nehajagir	Manda	Allahabad	0.00	0.00	0.00	0.00	0.00
92 Payagpur	Manda	Allahabad	0.00	0.00	0.00	0.00	0.00
93 Sikra	Manda	Allahabad	0.00	0.00	0.00	0.00	0.00
94 Sirauthi	Manda	Allahabad	0.00	0.00	0.00	0.00	0.00
95 Sonbarsa	Manda	Allahabad	0.00	0.00	0.00	0.00	0.00
96 Sandi	Manda	Allahabad	0.00	0.00	0.00	0.00	0.00
97 Sukhalalpur	Manda	Allahabad	0.00	0.00	0.00	0.00	0.00
98 Tikari	Manda	Allahabad	0.00	0.00	0.00	0.00	0.00
99 Ulda	Manda	Allahabad	0.00	0.00	0.00	0.00	0.00
100 UmapurKala	Manda	Allahabad	0.00	0.00	0.00	0.00	0.00
101 Unchdeeh	Manda Bratappur	Allahabad	0.00	0.00	0.00	0.00	0.00
102 Attarsuiya	Pratappur	Allahabad	0.00	0.00	0.00	0.00	0.00

103 Bajti	Pratappur	Allahabad	0.00	0.00	0.00	0.00	0.00
104 Barestakala	Pratappur	Allahabad	0.00	0.00	0.00	0.00	0.00
105 Belakhas	Pratappur	Allahabad	0.00	0.00	0.00	0.00	0.00
106 Bhadari	Pratappur	Allahabad	0.00	0.00	0.00	0.00	0.00
107 Bhelkha	Pratappur	Allahabad	0.00	0.00	0.00	0.00	0.00
108 Bhogwara	Pratappur	Allahabad	0.00	0.00	0.00	0.00	0.00
109 Chanethu	Pratappur	Allahabad	0.00	0.00	0.00	0.00	0.00
110 Chattauna	Pratappur	Allahabad	0.00	0.00	0.00	0.00	0.00
111 khanpur Dandi	Pratappur	Allahabad	0.00	0.00	0.00	0.00	0.00
112 Kharaucha	Pratappur	Allahabad	0.00	0.00	0.00	0.00	0.00
113 Moinduddinpur	Pratappur	Allahabad	0.00	0.00	0.00	0.00	0.00
114 Nendula	Pratappur	Allahabad	0.00	0.00	0.00	0.00	0.00
115 Pidauna	Pratappur	Allahabad	0.00	0.00	0.00	0.00	0.00
116 Pratappur khurd	Pratappur	Allahabad	0.00	0.00	0.00	0.00	0.00
117 Rastipur	Pratappur	Allahabad	0.00	0.00	0.00	0.00	0.00
118 Rehuan	Pratappur	Allahabad	0.00	0.00	0.00	0.00	0.00
119 Rihuon	Pratappur	Allahabad	0.00	0.00	0.00	0.00	0.00
120 Sarai Mamrej	Pratappur	Allahabad	0.00	0.00	0.00	0.00	0.00
121 Semri	Pratappur	Allahabad	0.00	0.00	0.00	0.00	0.00
122 Sindhauri	Pratappur	Allahabad	0.00	0.00	0.00	0.00	0.00
123 Sultapurlori	Pratappur	Allahabad	0.00	0.00	0.00	0.00	0.00
124 Thanapur	Pratappur	Allahabad	0.00	0.00	0.00	0.00	0.00
125 Ugrasenpur	Pratappur	Allahabad	0.00	0.00	0.00	0.00	0.00
126 Arhanpur	Bhiti	Ambedakar Nagar	1.27	0.93	2.20	1.30	0.90
127 Atraura	Bhiti	Ambedakar Nagar	0.20	2.81	3.01	0.96	2.05
128 Boren	Bhiti	Ambedakar Nagar	0.98	1.36	2.34	1.66	0.68
129 Chandapur	Bhiti	Ambedakar Nagar	2.96	1.40	4.36	3.96	0.40
130 Chandauka	Bhiti	Ambedakar Nagar	0.35	3.68	4.03	2.01	2.02
131 Dharmganj	Bhiti	Ambedakar Nagar	0.26	2.38	2.64	2.10	0.54
132 Jaitpur	Bhiti	Ambedakar Nagar	0.20	1.28	1.36	1.02	0.34
133 Lahjhara	Bhiti	Ambedakar Nagar	0.00	3.59	4.05	1.87	2.18
134 Pakarinagaaupur	Bhiti	Ambedakar Nagar	0.40	1.61	2.07	1.64	0.43
135 Riuna	Bhiti	Ambedakar Nagar	0.40	2.00	2.07	1.86	0.45
136 Samandha	Bhiti	Ambedakar Nagar	0.01	2.00 0.87	1.03	0.78	0.15
137 Saya	Bhiti	Ambedakar Nagar	0.75	1.49	2.24	2.11	0.23
138 Vala Pakoli	Bhiti	Ambedakar Nagar	0.09	1.49	1.61	1.18	0.13
139 Benipur	Katehari	Ambedakar Nagar	0.09	2.09	2.19	1.15	1.04
140 Bhartuasarya	Katehari	Ambedakar Nagar	0.10	2.09 5.31	5.83	5.13	0.70
140 Bhartuasarya 141 Gaurabasantpur	Katehari	Ambedakar Nagar	0.52	2.30	2.83	1.95	0.70
141 Gaulabasanipul 142 Jal alpur	Katehari	Ambedakar Nagar	0.33	2.30	2.83	1.87	0.88
142 Jar alpur 143 Marki	Katehari	Ambedakar Nagar	1.80	11.34	13.14	8.81	4.33
143 Marki 144 Nandupur	Katehari	Ambedakar Nagar	0.28	4.63	4.91	4.04	4.33 0.87
145 Sanbana	Katehari	•	0.28	4.03 3.62	4.91	4.04 3.49	0.87
		Ambedakar Nagar					
146 Sangrampur	Katehari	Ambedakar Nagar	0.40	7.28	7.68	3.49	4.19
147 Sijholia	Katehari	Ambedakar Nagar	0.03	3.38	3.41	1.80	1.61
148 Bahlodpur	Ramnagar	Ambedakar Nagar	0.09	3.08	3.17	2.44	0.73
149 Janglapatti	Ramnagar	Ambedakar Nagar	1.02	2.31	3.33	2.79	0.54
150 Makrahi	Ramnagar	Ambedakar Nagar	0.03	4.44	4.47	4.23	0.24
151 Mirzapur 152 Padadaur Kaudabi	Ramnagar	Ambedakar Nagar	1.71	4.65 6.31	6.36 7.56	3.95 5.76	2.41
152 Padadpur Kaudahi	Ramnagar	Ambedakar Nagar	1.25	6.31	7.56	5.76 6.66	1.80
153 Parmeshwar	Ramnagar	Ambedakar Nagar	2.01	7.60	9.61	6.66	2.95
154 Rampuramalilpur	Ramnagar	Ambedakar Nagar	1.00	4.40	5.40	3.44 5.64	1.96
155 SapdhaMajgaun	Ramnagar Tanda	Ambedakar Nagar	1.64	4.96	6.60 2.71	5.64	0.96
156 Alampur	Tanda	Ambedakar Nagar	0.31	3.40	3.71	2.98	0.73
157 Balya Jagdishpur	Tanda	Ambedakar Nagar	0.11	3.48	3.59	1.29	2.30
158 Duhia	Tanda	Ambedakar Nagar	1.48	2.29	3.77	2.66	1.11

159 Gaura Gujan	Tanda	Ambedakar Nagar	0.02	2.02	2.04	1.72	0.32
160 Ainwan	Zahangirganj	Ambedakar Nagar	0.26	2.58	2.84	2.31	0.53
161 Fatehpur Khas	Zahangirganj	Ambedakar Nagar	0.08	4.38	4.46	3.83	0.63
162 Kadipur Faridpur	Zahangirganj	Ambedakar Nagar	0.93	2.70	3.63	1.91	1.72
163 Lakhandih	Zahangirganj	Ambedakar Nagar	0.06	2.36	2.42	2.08	0.34
164 Madeniya	Zahangirganj	Ambedakar Nagar	0.29	1.48	1.77	1.57	0.20
165 Nariyaun	Zahangirganj	Ambedakar Nagar	0.14	4.41	4.55	4.47	0.08
166 Nasirpur Chhitauna	Zahangirganj	Ambedakar Nagar	0.35	4.55	4.90	2.75	2.15
167 Behragusai	Ambiapur	Badaun	0.72	7.25	7.97	7.40	0.57
168 Budani	Ambiapur	Badaun	1.61	4.81	6.42	5.11	1.31
169 Gudani	Ambiapur	Badaun	1.60	4.81	6.41	5.10	1.31
170 Khairi	Ambiapur	Badaun	0.21	2.99	3.20	3.14	0.06
171 Mirzapur Shora	Ambiapur	Badaun	0.57	2.91	3.48	3.41	0.07
172 SatetiGaja	Ambiapur	Badaun	1.16	2.89	4.05	3.63	0.42
173 Simri Bhojpur	Ambiapur	Badaun	0.15	2.91	3.06	2.97	0.09
174 Vabhed	Ambiapur	Badaun	1.22	4.36	5.58	5.03	0.55
175 Ambiapur	Asafpur	Badaun	0.36	3.67	4.03	3.68	0.35
176 Asafpur	Asafpur	Badaun	1.03	9.23	10.26	7.19	3.07
177 Banjaria Khanpur	Asafpur	Badaun	0.59	1.87	2.46	1.65	0.81
178 Bharatpur	Asafpur	Badaun	0.34	4.30	4.64	3.60	1.04
179 Bhood Bisauli	•	Badaun	0.34	4.30 5.59	4.04 6.37	6.03	0.34
180 Dabtora	Asafpur		0.78	5.26		0.03 4.59	0.34
	Asafpur	Badaun	0.22		5.48 5.64	4.59 4.01	0.69 1.63
181 Doonpur	Asafpur	Badaun		4.78			
182 Guriyari	Asafpur	Badaun	1.71	3.46	5.17	3.85	1.32
183 Habibpur	Asafpur	Badaun	0.58	7.69	8.27	7.14	1.13
184 Kheradas	Asafpur	Badaun	1.10	3.82	4.92	2.90	2.02
185 Kunadanda	Asafpur	Badaun	0.22	3.41	3.63	2.58	1.05
186 Laxamipur	Asafpur	Badaun	0.15	6.29	6.44	5.28	1.16
187 Nizamuddinpur Shah	Asafpur	Badaun	2.74	4.82	7.56	6.31	1.25
188 Noornagar Kauria	Asafpur	Badaun	0.12	0.00	0.12	0.00	0.12
189 Orachhi	Asafpur	Badaun	0.43	3.48	3.91	3.28	0.63
190 Parasiya	Asafpur	Badaun	2.40	5.72	8.12	5.57	2.55
191 Parveznagar	Asafpur	Badaun	0.08	5.72	5.80	3.00	2.80
192 Pindara	Asafpur	Badaun	0.03	3.37	3.40	2.27	1.13
193 Prithvipur	Asafpur	Badaun	0.44	2.07	2.51	2.16	0.35
194 Sahabar shah	Asafpur	Badaun	0.00	0.00	0.00	0.00	0.00
195 Sangrampur	Asafpur	Badaun	0.38	5.15	5.53	4.62	0.91
196 Seekari	Asafpur	Badaun	1.72	8.75	10.47	8.46	2.01
197 Sirsawan	Asafpur	Badaun	1.07	2.34	3.41	3.05	0.36
198 Sisarka	Asafpur	Badaun	2.85	5.42	8.27	6.93	1.34
199 Atarpur	Bisauli	Badaun	1.11	2.97	4.08	3.87	0.21
200 Ajanawar	Bisauli	Badaun	0.53	2.01	2.54	2.07	0.47
201 Angthara	Bisauli	Badaun	0.29	1.42	1.71	1.32	0.39
202 Chani	Bisauli	Badaun	1.32	2.63	3.95	2.57	1.38
203 Chiaukala	Bisauli	Badaun	1.52	4.57	6.09	5.35	0.74
204 Gundrauli	Bisauli	Badaun	4.14	3.53	7.67	6.50	1.17
205 Hatsa	Bisauli	Badaun	0.95	2.38	3.33	2.05	1.28
206 Kalupur	Bisauli	Badaun	1.19	1.58	2.77	2.61	0.16
207 Karanpur	Bisauli	Badaun	1.05	4.06	5.11	4.57	0.10
208 Karkheri	Bisauli	Badaun	0.44	3.85	4.29	3.79	0.54
209 Khajuria	Bisauli	Badaun	0.44 0.58	3.65 2.67	4.29 3.25	2.66	0.50
-			0.56	2.07 5.70	3.25 6.26	2.80	0.59 3.39
210 Moh. Purmai 211 Nasraul	Bisauli Bisauli	Badaun	1.11	5.70 5.98	6.26 7.09	2.07 5.45	3.39 1.64
	Bisauli	Badaun					
212 Parauli 212 Pipri Paghupatapur	Bisauli	Badaun	4.90	6.42	11.32	9.51	1.81
213 Pipri Raghunatopur	Bisauli	Badaun	1.56	3.36	4.92	3.99	0.93
214 Sarera	Bisauli	Badaun	0.46	3.51	3.97	3.78	0.19

215 Shrah Virolia	Bisauli	Badaun	1.09	5.36	6.45	5.21	1.24
216 Allaihpur	Islamnagar	Badaun	0.00	0.00	0.00	0.00	0.00
217 Bajhangi	Islamnagar	Badaun	0.00	0.00	0.00	0.00	0.00
218 Bhawanipurnagla	Islamnagar	Badaun	0.00	0.00	0.00	0.00	0.00
219 Gari Khanpur	Islamnagar	Badaun	0.00	0.00	0.00	0.00	0.00
220 Khushhalpur	Islamnagar	Badaun	0.00	0.00	0.00	0.00	0.00
221 Laskarpur Oiya	Islamnagar	Badaun	0.00	0.00	0.00	0.00	0.00
222 Mitrauli	Islamnagar	Badaun	0.00	0.00	0.00	0.00	0.00
223 Mojuddinagar	Islamnagar	Badaun	0.00	0.00	0.00	0.00	0.00
224 Naderi	Islamnagar	Badaun	0.00	0.00	0.00	0.00	0.00
225 Rajpur Roshan Nagar	Islamnagar	Badaun	0.00	0.00	0.00	0.00	0.00
226 Sithauli	Islamnagar	Badaun	0.00	0.00	0.00	0.00	0.00
227 Soraha	Islamnagar	Badaun	0.00	0.00	0.00	0.00	0.00
228 Vikrampur Charsaura	Islamnagar	Badaun	0.00	0.00	0.00	0.00	0.00
229 Ikh Khera	Islamnagar	Badaun	0.00	0.00	0.00	0.00	0.00
230 Diyorijit	Jagat	Badaun	0.00	0.00	0.00	0.00	0.00
231 Gidhaul	Jagat	Badaun	0.00	0.00	0.00	0.00	0.00
232 Girdharpur	Jagat	Badaun	0.00	0.00	0.00	0.00	0.00
233 Gurgaun	Jagat	Badaun	0.00	0.00	0.00	0.00	0.00
234 Ikaribasiyani	Jagat	Badaun	0.00	0.00	0.00	0.00	0.00
235 Jagat	Jagat	Badaun	0.00	0.00	0.00	0.00	0.00
236 Jagatpipri	Jagat	Badaun	0.00	0.00	0.00	0.00	0.00
237 Kandela	Jagat	Badaun	0.00	0.00	0.00	0.00	0.00
238 Karaulia	-	Badaun	0.00	0.00	0.00	0.00	0.00
239 Kathara Khagai	Jagat	Badaun	0.00	0.00	0.00	0.00	0.00
239 Kalilara Kilagai 240 Kisruwa	Jagat				0.00	0.00	0.00
	Jagat	Badaun	0.00	0.00			
241 Kundeli	Jagat	Badaun	0.00	0.00	0.00	0.00	0.00
242 Lakhanpur	Jagat	Badaun	0.00	0.00	0.00	0.00	0.00
243 machlai	Jagat	Badaun	0.00	0.00	0.00	0.00	0.00
244 Midhaunia	Jagat	Badaun	0.00	0.00	0.00	0.00	0.00
245 Mo nagar sulra	Jagat	Badaun	0.00	0.00	0.00	0.00	0.00
246 Mohasampur	Jagat	Badaun	0.00	0.00	0.00	0.00	0.00
247 Musaya	Jagat	Badaun	0.00	0.00	0.00	0.00	0.00
248 Patsa	Jagat	Badaun	0.00	0.00	0.00	0.00	0.00
249 Rahana	Jagat	Badaun	0.00	0.00	0.00	0.00	0.00
250 Rasoolpur Bilhari	Jagat	Badaun	0.00	0.00	0.00	0.00	0.00
251 Roopapur	Jagat	Badaun	0.00	0.00	0.00	0.00	0.00
252 Sahora dhimari	Jagat	Badaun	0.00	0.00	0.00	0.00	0.00
253 Saifullaganj	Jagat	Badaun	0.00	0.00	0.00	0.00	0.00
254 Salempur	Jagat	Badaun	0.00	0.00	0.00	0.00	0.00
255 Sitab Nagar	Jagat	Badaun	0.00	0.00	0.00	0.00	0.00
256 Tarkparouli	Jagat	Badaun	0.00	0.00	0.00	0.00	0.00
257 Unaula	Jagat	Badaun	0.00	0.00	0.00	0.00	0.00
258 Behata dambharnagar	Kadarchauk	Badaun	0.00	0.00	0.00	0.00	0.00
259 Gauramai	Kadarchauk	Badaun	0.00	0.00	0.00	0.00	0.00
260 Kachaura	Kadarchauk	Badaun	0.00	0.00	0.00	0.00	0.00
261 Katinnabarchau	Kadarchauk	Badaun	0.00	0.00	0.00	0.00	0.00
262 Mamaiya Madasiya	Kadarchauk	Badaun	0.00	0.00	0.00	0.00	0.00
263 Ramjanpur	Kadarchauk	Badaun	0.00	0.00	0.00	0.00	0.00
264 Asraji	Kadarchauk	Badaun	0.00	0.00	0.00	0.00	0.00
265 Varachirra	Kadarchauk	Badaun	0.00	0.00	0.00	0.00	0.00
266 Baraura	Kadarchauk	Badaun	0.00	0.00	0.00	0.00	0.00
267 Ghatiyari	Kadarchauk	Badaun	0.00	0.00	0.00	0.00	0.00
268 Kadarchauk	Kadarchauk	Badaun	0.00	0.00	0.00	0.00	0.00
269 Kakora	Kadarchauk	Badaun	0.00	0.00	0.00	0.00	0.00
270 Khiryawakarpur	Kadarchauk	Badaun	0.00	0.00	0.00	0.00	0.00
<i>•</i> 1 ·				-	-	-	-

271 Kudshahpur	Kadarchauk	Badaun	0.00	0.00	0.00	0.00	0.00
272 Kundeli Badullaganj	Kadarchauk	Badaun	0.00	0.00	0.00	0.00	0.00
273 Mallamai	Kadarchauk	Badaun	0.00	0.00	0.00	0.00	0.00
274 Maukhurd	Kadarchauk	Badaun	0.00	0.00	0.00	0.00	0.00
275 Mausampur	Kadarchauk	Badaun	0.00	0.00	0.00	0.00	0.00
276 Mithauli Mirzapur	Kadarchauk	Badaun	0.00	0.00	0.00	0.00	0.00
277 Muda Badraul	Kadarchauk	Badaun	0.00	0.00	0.00	0.00	0.00
278 Mugaarajirasi	Kadarchauk	Badaun	0.00	0.00	0.00	0.00	0.00
279 Nijamabad	Kadarchauk	Badaun	0.00	0.00	0.00	0.00	0.00
280 Noorpur	Kadarchauk	Badaun	0.00	0.00	0.00	0.00	0.00
281 Pasayee	Kadarchauk	Badaun	0.00	0.00	0.00	0.00	0.00
282 Rewa	Kadarchauk	Badaun	0.00	0.00	0.00	0.00	0.00
283 Sakari Kasimpur	Kadarchauk	Badaun	0.00	0.00	0.00	0.00	0.00
284 Simra	Kadarchauk	Badaun	0.00	0.00	0.00	0.00	0.00
285 Sundrayanpur	Kadarchauk	Badaun	0.00	0.00	0.00	0.00	0.00
			0.00	0.00	0.00	0.00	0.00
286 Surkha	Kadarchauk	Badaun					
287 Tamri	Kadarchauk	Badaun	0.00	0.00	0.00	0.00	0.00
288 Tatarpur	Kadarchauk	Badaun	0.00	0.00	0.00	0.00	0.00
289 Alra	Gaisadi	Balrampur	0.27	2.97	3.24	2.70	0.54
290 Bishunpur kala	Gaisadi	Balrampur	0.00	0.00	0.00	0.00	0.00
291 Ganeshpur	Gaisadi	Balrampur	0.00	0.00	0.00	0.00	0.00
292 Ghajpur Grant	Gaisadi	Balrampur	0.38	5.64	6.02	5.48	0.54
293 Khadgaura	Gaisadi	Balrampur	0.60	2.06	2.66	1.76	0.90
294 Labudhwa bhojpur	Gaisadi	Balrampur	0.00	0.00	0.00	0.00	0.00
295 Majhari Taiyabank	Gaisadi	Balrampur	0.27	3.51	3.78	3.22	0.56
296 Matehara	Gaisadi	Balrampur	0.00	0.00	0.00	0.00	0.00
297 Pakadi	Gaisadi	Balrampur	0.29	2.62	2.91	2.64	0.27
298 Sathi	Gaisadi	Balrampur	1.65	2.42	4.07	3.45	0.62
299 Shapur Thappa	Gaisadi	Balrampur	0.40	3.81	4.21	2.86	1.35
300 Bhitora	Utraula	Balrampur	0.03	1.23	1.26	1.05	0.21
301 Virdabaniya Bhari	Utraula	Balrampur	0.01	1.69	1.70	1.40	0.30
302 Mahila	Utraula	Balrampur	0.37	1.27	1.64	1.37	0.27
303 Pedria	Utraula	Balrampur	0.27	1.97	2.24	1.98	0.26
304 Pipraram	Utraula	Balrampur	0.43	1.43	1.86	1.62	0.24
305 Rustamnagar	Utraula	Balrampur	0.01	1.35	1.36	1.17	0.19
306 Utraula gramin	Utraula	Balrampur	0.04	4.98	5.02	4.23	0.79
307 Alampur Ghajrolla	Bithani Chainpur	Bareilly	0.85	5.02	5.87	4.75	1.12
308 Bhagwanpur Dhimari	Bithani Chainpur	Bareilly	0.03	2.45	2.58	2.50	0.08
309 ChanpurVigpuri	Bithani Chainpur	Bareilly	0.13	1.94	2.07	1.43	0.64
310 Dohariya	Bithani Chainpur	Bareilly	0.13	2.75	2.92	2.25	0.67
311 Kalari	-	-	0.92		2.82	2.23	0.07
	Bithani Chainpur	Bareilly		1.96			
312 Kesharpur	Bithani Chainpur	Bareilly	0.02	3.05	3.07	2.65	0.42
313 Kumahra	Bithani Chainpur	Bareilly	1.81	2.06	3.87	1.31	2.56
314 Kunwarpur	Bithani Chainpur	Bareilly	0.35	3.31	3.66	2.71	0.95
315 Murikhurd kala	Bithani Chainpur	Bareilly	0.65	2.08	2.73	2.28	0.45
316 Nagariya kala	Bithani Chainpur	Bareilly	0.01	2.68	2.69	2.26	0.43
317 Padarathpur	Bithani Chainpur	Bareilly	0.31	7.35	7.66	6.62	1.04
318 Parsona	Bithani Chainpur	Bareilly	1.14	3.18	4.32	3.33	0.99
319 Purnapur	Bithani Chainpur	Bareilly	0.00	0.00	0.00	0.00	0.00
320 Saidpur Khanuriya	Bithani Chainpur	Bareilly	0.00	0.00	0.00	0.00	0.00
321 Udaipur	Bithani Chainpur	Bareilly	0.47	3.91	4.38	3.73	0.65
322 Udalazagir	Bithani Chainpur	Bareilly	2.29	1.97	4.26	3.05	1.21
323 Addkata	Nawabganj	Bareilly	0.10	1.38	1.48	1.29	0.19
324 Ahamadabad	Nawabganj	Bareilly	0.55	2.79	3.34	2.47	0.87
325 Badhapura nikat khoh	Nawabganj	Bareilly	0.52	1.51	2.03	1.87	0.16
326 Bahorenagla	Nawabganj	Bareilly	0.33	2.69	3.02	2.64	0.38
-		-					

327 Bhitri	Nawabganj	Bareilly	0.58	1.68	2.26	1.63	0.63
328 Bijamau	Nawabganj	Bareilly	0.55	1.53	2.08	1.43	0.65
329 Chanduachamaraua	Nawabganj	Bareilly	0.03	1.81	1.84	1.31	0.53
330 Dhaurera	Nawabganj	Bareilly	0.73	2.88	3.61	2.69	0.92
331 Grem	Nawabganj	Bareilly	2.71	2.04	4.75	4.22	0.53
332 Idjagir	Nawabganj	Bareilly	0.45	1.99	2.44	1.85	0.59
333 Lawarkhera	Nawabganj	Bareilly	0.00	2.27	2.27	2.17	0.10
334 Milakbamanpuri	Nawabganj	Bareilly	0.11	1.97	2.08	1.86	0.22
335 Mudiaveli	Nawabganj	Bareilly	0.50	1.78	2.28	2.20	0.08
336 Prempur Murarpur	Nawabganj	Bareilly	0.06	2.54	2.60	2.57	0.03
337 Sanelpur	Nawabganj	Bareilly	0.03	1.17	1.20	1.02	0.18
338 Satuiakhur	Nawabganj	Bareilly	0.88	1.44	2.32	2.15	0.17
339 Bhadeshwar Nath	Basti Sadar	Basti	0.64	2.04	2.68	2.18	0.50
340 Rampur	Basti Sadar	Basti	2.54	1.64	4.18	2.81	1.37
341 Kesharpur	Vikramjot	Basti	2.54	1.61	4.15	3.87	0.28
342 Niyamatpur	Vikramjot	Basti	2.35	1.54	3.89	3.89	0.00
343 Admapur	Payagpur	Behraich	0.00	0.00	0.00	0.00	0.00
344 Imliaganj	Payagpur	Behraich	0.00	0.00	0.00	0.00	0.00
345 Kashijot	Payagpur	Behraich	0.00	0.00	0.00	0.00	0.00
346 Lukhi Putli Tara	Payagpur	Behraich	0.00	0.00	0.00	0.00	0.00
347 Noorpur	Payagpur	Behraich	0.00	0.00	0.00	0.00	0.00
348 Payagpur	Payagpur	Behraich	0.00	0.00	0.00	0.00	0.00
349 Ruknapur	Payagpur	Behraich	0.00	0.00	0.00	0.00	0.00
350 Amrai	Vishesvarganj	Behraich	0.00	0.00	0.00	0.00	0.00
351 Dol Kuwa	Vishesvarganj	Behraich	0.00	0.00	0.00	0.00	0.00
352 Gujra	Vishesvarganj	Behraich	0.00	0.00	0.00	0.00	0.00
353 Kaghmari	Vishesvarganj	Behraich	0.00	0.00	0.00	0.00	0.00
354 Khanapur Malloh	Vishesvarganj	Behraich	0.00	0.00	0.00	0.00	0.00
355 KharGaura Junub	Vishesvarganj	Behraich	0.00	0.00	0.00	0.00	0.00
356 Kursaha	Vishesvarganj	Behraich	0.00	0.00	0.00	0.00	0.00
357 Lukkha Rampur	Vishesvarganj	Behraich	0.00	0.00	0.00	0.00	0.00
358 Puraith	Vishesvarganj	Behraich	0.00	0.00	0.00	0.00	0.00
359 Vel Bhatia	Vishesvarganj	Behraich	0.00	0.00	0.00	0.00	0.00
360 Bilai	Haldaur	Bijnor	0.00	0.00 2.54	0.00 3.38	2.40	0.00
	Haldaur	•	0.84	2.54 3.28	3.30 3.69	2.40 3.31	0.98
361 Chachri Tip	Haldaur	Bijnor		3.20 4.03	3.09 4.96	3.31 4.41	0.55
362 Daranagar		Bijnor	0.93	4.03 2.72	4.96 3.66	4.41 2.65	0.55 1.01
363 Hardaspurgari	Haldaur	Bijnor	0.94				
364 Ibrahimpur	Haldaur	Bijnor	1.13	2.93	4.06	3.68	0.38
365 Jalalpur Hasna	Haldaur	Bijnor	0.90	5.26	6.16	5.44	0.72
366 Mubharkpurkalan	Haldaur	Bijnor	1.10	1.84	2.94	2.68	0.26
367 Nagaljat	Haldaur	Bijnor	1.17	4.66	5.83	5.16	0.67
368 Navada	Haldaur	Bijnor	0.36	3.28	3.64	2.52	1.12
369 Nijamatpuraganj	Haldaur	Bijnor	3.68	8.08	11.76	8.76	3.00
370 Pawaty	Haldaur	Bijnor	1.26	2.17	3.43	2.88	0.55
371 Pharidpur	Haldaur	Bijnor	0.47	3.76	4.23	3.44	0.79
372 Ronia	Haldaur	Bijnor	0.50	4.58	5.08	3.86	1.22
373 Sisauna	Haldaur	Bijnor	0.44	3.27	3.71	3.01	0.70
374 Umari	Haldaur	Bijnor	0.69	5.29	5.98	4.44	1.54
375 Umripeer	Haldaur	Bijnor	0.64	3.99	4.63	2.94	1.69
376 Valdia	Haldaur	Bijnor	0.90	2.50	3.40	3.13	0.27
377 Aliyarpur	Keeratpur	Bijnor	0.30	4.75	5.05	4.87	0.18
378 Aurangjebpur	Keeratpur	Bijnor	0.91	3.08	3.99	3.73	0.26
379 Bhojpur	Keeratpur	Bijnor	1.09	6.28	7.37	6.65	0.72
380 Chadakyaturk	Keeratpur	Bijnor	0.90	7.00	7.90	5.27	2.63
381 Kalanpur bujurg	Keeratpur	Bijnor	0.31	3.81	4.12	3.47	0.65
382 Memanpursadat	Keeratpur	Bijnor	0.77	9.02	9.79	9.40	0.39

383 Purushottampur	Keeratpur	Bijnor	1.26	4.94	6.20	4.60	1.60
384 Sabhachandpur kesho	Keeratpur	Bijnor	0.82	2.38	3.20	3.12	0.08
385 Sahabpura	Keeratpur	Bijnor	0.12	3.38	3.50	3.38	0.12
386 Sahabpuraratansingh	Keeratpur	Bijnor	0.53	4.66	5.19	4.95	0.24
387 Saraijeevan	Keeratpur	Bijnor	0.30	6.08	6.38	6.22	0.16
388 Umarpur	Keeratpur	Bijnor	0.67	3.48	4.15	3.95	0.20
389 Kauthi	Chahria	Chandauli	1.17	4.86	6.03	4.35	1.68
390 Amiliha	Chitrikoot karvi	Chitrakoot	0.15	1.28	1.43	0.77	0.66
391 Archha Barethi	Chitrikoot karvi	Chitrakoot	0.68	7.73	8.41	6.88	1.53
392 Bankat	Chitrikoot karvi	Chitrakoot	0.50	4.05	4.55	4.25	0.30
393 Barwara	Chitrikoot karvi	Chitrakoot	0.17	1.04	1.21	1.17	0.04
394 Bharkora	Chitrikoot karvi	Chitrakoot	0.08	1.27	1.35	1.32	0.03
395 Budha Pahari	Chitrikoot karvi	Chitrakoot	0.63	1.67	2.30	2.19	0.11
396 Chandra Gahana	Chitrikoot karvi	Chitrakoot	0.37	1.33	1.70	1.61	0.09
397 Chillamafi	Chitrikoot karvi	Chitrakoot	0.09	1.20	1.29	1.15	0.14
398 Chipani Baharkheda	Chitrikoot karvi	Chitrakoot	0.44	2.03	2.47	2.07	0.40
399 Garhighat	Chitrikoot karvi	Chitrakoot	0.44	6.02	6.24	5.85	0.39
400 Itawari	Chitrikoot karvi	Chitrakoot	0.22	4.07	4.22	3.96	0.35
	Chitrikoot karvi	Chitrakoot	0.13	4.07	4.22 2.21	3.90 1.92	0.20
401 Itrore Bheekhampur							
402 Kadarganj	Chitrikoot karvi	Chitrakoot	0.29	1.11	1.40	0.90	0.50
403 Kahetamafi	Chitrikoot karvi	Chitrakoot	0.36	1.28	1.64	1.35	0.29
404 Karari	Chitrikoot karvi	Chitrakoot	1.02	1.46	2.48	1.91	0.57
405 Kauhari	Chitrikoot karvi	Chitrakoot	0.89	1.45	2.34	1.51	0.83
406 Laudhia khurd	Chitrikoot karvi	Chitrakoot	0.09	3.79	3.88	3.83	0.05
407 Lodhawara	Chitrikoot karvi	Chitrakoot	1.59	1.96	3.55	3.35	0.20
408 Makaripahra	Chitrikoot karvi	Chitrakoot	0.33	1.38	1.71	1.28	0.43
409 Misakhera Kandikhera	Chitrikoot karvi	Chitrakoot	0.09	6.14	6.23	5.80	0.43
410 Ragauli	Chitrikoot karvi	Chitrakoot	0.20	1.86	2.06	2.01	0.05
411 Ramanapur	Chitrikoot karvi	Chitrakoot	0.65	1.54	2.19	1.84	0.35
412 Rehuta	Chitrikoot karvi	Chitrakoot	0.36	4.90	5.26	4.24	1.02
413 Saipurmafi	Chitrikoot karvi	Chitrakoot	0.29	1.10	1.39	1.16	0.23
414 Sakrauli	Chitrikoot karvi	Chitrakoot	0.21	2.42	2.63	2.23	0.40
415 Varamafi	Chitrikoot karvi	Chitrakoot	0.14	6.33	6.47	5.99	0.48
416 Anchwara	Manikpur	Chitrakoot	1.59	4.12	5.71	4.16	1.55
417 Baghauda	Manikpur	Chitrakoot	0.12	1.92	2.04	1.64	0.40
418 Bagrahi	Manikpur	Chitrakoot	0.41	5.92	6.33	6.10	0.23
419 Barahmaphi	Manikpur	Chitrakoot	0.14	3.28	3.42	3.37	0.05
420 Bhauni	Manikpur	Chitrakoot	2.61	11.43	14.04	11.19	2.85
421 Chandramara	Manikpur	Chitrakoot	0.15	4.85	5.00	4.22	0.78
422 Chhahariakhurd	Manikpur	Chitrakoot	0.17	3.13	3.30	3.21	0.09
423 Garchapa	Manikpur	Chitrakoot	0.31	7.12	7.43	6.05	1.38
424 Hanuva	Manikpur	Chitrakoot	0.03	4.59	4.62	4.08	0.54
425 Itwa	Manikpur	Chitrakoot	0.71	7.56	8.27	8.20	0.07
426 Jaromaphi	Manikpur	Chitrakoot	0.23	2.16	2.39	2.18	0.21
427 Kailaha	Manikpur	Chitrakoot	0.02	2.10	2.23	1.34	0.89
428 Kakipadria	Manikpur	Chitrakoot	0.02	5.36	2.23 5.44	3.94	1.50
-	•				5.44 5.49		
429 Karodh	Manikpur	Chitrakoot	0.31	5.18		5.02	0.47
430 Kobara	Manikpur	Chitrakoot	0.01	4.32	4.33	4.30	0.03
431 Kothilyahi	Manikpur	Chitrakoot	0.68	2.66	3.34	2.33	1.01
432 Kui	Manikpur	Chitrakoot	0.51	3.10	3.61	3.16	0.45
433 Maadaiyan	Manikpur	Chitrakoot	1.01	5.77	6.78	5.58	1.20
434 Madana	Manikpur	Chitrakoot	0.37	3.94	4.31	2.38	1.93
435 Repura	Manikpur	Chitrakoot	2.54	7.16	9.70	4.81	4.89
436 Rukhamakhurd	Manikpur	Chitrakoot	1.04	10.12	11.16	8.79	2.37
437 Saraiya	Manikpur	Chitrakoot	0.03	7.09	7.12	6.02	1.10
438 Semardaha	Manikpur	Chitrakoot	0.53	3.78	4.31	3.82	0.49

439 Auhada	Pahadi	Chitrakoot	1.84	6.56	8.40	6.76	1.64
440 Aracha Barethi	Pahadi	Chitrakoot	0.67	7.73	8.40	6.87	1.53
441 Arjunpuri	Pahadi	Chitrakoot	0.25	4.19	4.44	3.38	1.06
442 Bachran	Pahadi	Chitrakoot	1.27	5.73	7.00	5.92	1.08
443 Boora	Pahadi	Chitrakoot	0.63	1.66	2.29	2.19	0.10
444 Janiba	Pahadi	Chitrakoot	0.14	2.65	2.79	1.98	0.81
445 Nahara	Pahadi	Chitrakoot	0.18	3.43	3.61	2.40	1.21
446 Pathramani	Pahadi	Chitrakoot	0.94	3.14	4.08	2.96	1.12
447 Sagbara	Pahadi	Chitrakoot	0.87	4.36	5.23	4.42	0.81
448 Taura	Pahadi	Chitrakoot	0.22	2.85	3.07	2.76	0.31
449 Unnambanna	Pahadi	Chitrakoot	1.70	4.25	5.95	5.00	0.95
450 Guhatiyakhurd kala	Jaithara	Etah	0.00	0.00	0.00	0.00	0.00
451 Mohakampur	Jaithara	Etah	2.01	2.80	4.81	3.40	1.41
452 Tidhara Bhamura	Jaithara	Etah	1.96	1.46	3.42	2.62	0.80
453 Bachauli	Jethal	Etah	0.62	2.70	3.32	2.61	0.71
454 Bania Dhara	Jethal	Etah	0.61	2.49	3.10	2.57	0.53
	Jethal	Etah	3.22	3.12	6.34	4.58	1.76
455 Fhagnaul			0.45	1.55	2.00	4.58	0.23
456 Ganpatipur Bharpur	Jethal	Etah Etah					
457 Gari Roshan	Jethal	Etah	0.74	2.27	3.01	1.92	1.09
458 Khiria Vannar	Jethal	Etah	0.56	2.09	2.65	1.17	1.48
459 Pinjiri Sumernsingh	Jethal	Etah	0.66	4.16	4.82	4.71	0.11
460 Tausaiya Kisan	Jethal	Etah	0.46	1.15	1.61	1.25	0.36
461 Atrauli	Sheetalapur	Etah	1.28	4.26	5.54	3.89	1.65
462 Barbhar	Sheetalapur	Etah	0.00	0.00	0.00	0.00	0.00
463 Chaucha Bangaon	Sheetalapur	Etah	0.38	3.21	3.59	2.88	0.71
464 Chitauni	Sheetalapur	Etah	2.42	4.61	7.03	5.14	1.89
465 Kakravaji	Sheetalapur	Etah	1.95	6.20	8.15	6.35	1.80
466 Kolarmau	Sheetalapur	Etah	0.48	3.89	4.37	3.39	0.98
467 Pura	Sheetalapur	Etah	1.16	4.28	5.44	4.64	0.80
468 Rarpatti	Sheetalapur	Etah	3.19	6.75	9.94	7.85	2.09
469 Birari	Bharthana	Etawah	0.58	10.12	10.70	10.42	0.28
470 Dhakpura	Bharthana	Etawah	0.93	3.34	4.27	3.56	0.71
471 Kandhesi Pachar	Bharthana	Etawah	0.37	5.74	6.11	5.57	0.54
472 Laharoi	Bharthana	Etawah	0.00	0.00	0.00	0.00	0.00
473 Mangoopur	Bharthana	Etawah	0.36	5.35	5.71	4.33	1.38
474 Medidudhi	Bharthana	Etawah	0.00	0.00	0.00	0.00	0.00
475 Modhi	Bharthana	Etawah	0.00	0.00	0.00	0.00	0.00
476 Ritaur	Bharthana	Etawah	0.38	5.52	5.90	5.64	0.26
477 Salimpur	Bharthana	Etawah	0.00	0.00	0.00	0.00	0.00
478 Seaffi	Bharthana	Etawah	1.31	4.17	5.48	1.94	3.54
479 Sihapur	Bharthana	Etawah	0.15	1.30	1.45	1.22	0.23
480 Virodhi	Bharthana	Etawah	0.00	0.00	0.00	0.00	0.00
481 Ahiripur	Mahewa	Etawah	2.96	16.39	19.35	16.16	3.19
482 Bahadurpur Dhar	Mahewa	Etawah	1.59	10.46	12.05	11.53	0.52
483 Bijauli	Mahewa	Etawah	1.88	5.12	7.00	5.03	1.97
484 Dilip Nagar	Mahewa	Etawah	1.16	2.49	3.65	2.72	0.93
485 Guratpur	Mahewa	Etawah	1.00	4.99	5.99	4.77	1.22
486 Mahewa	Mahewa	Etawah	0.70	11.33	12.03	10.70	1.33
487 Mukutpur	Mahewa	Etawah	1.00	4.99	5.99	4.76	1.23
488 Nagla Shukla	Mahewa	Etawah	1.00	4.99 2.37	3.37	4.70 2.75	0.62
489 Niwadikala			1.00	2.37 17.95			0.62 2.24
	Mahewa Mahowa	Etawah Etawah		6.24	19.22	16.98 6.27	
490 Tadawa	Mahewa	Etawah	0.43		6.67		0.40
491 Virpur	Mahewa	Etawah	2.77	6.93	9.70	5.69	4.01
492 Adhini	Takha	Etawah	2.80	9.50	12.30	10.43	1.87
493 Amthari	Takha Takha	Etawah	0.13	2.35	2.48	1.21	1.27
494 Bachharoi Kiratpur	Takha	Etawah	0.14	4.76	4.90	3.73	1.17

495 Badkan Sahapur	Takha	Etawah	0.64	3.46	4.10	2.93	1.17
496 Bakauli	Takha	Etawah	0.32	3.46	3.78	2.27	1.51
497 Bani Hardu	Takha	Etawah	0.62	7.16	7.78	6.81	0.97
498 Bharatiya	Takha	Etawah	0.14	3.44	3.58	2.74	0.84
499 Digh	Takha	Etawah	0.39	4.70	5.09	2.89	2.20
500 Gujrati	Takha	Etawah	0.98	2.37	3.35	2.84	0.51
501 Kadampur	Takha	Etawah	0.04	5.62	5.66	4.61	1.05
502 Kauwa	Takha	Etawah	1.77	5.42	7.19	5.86	1.33
503 Kudraul	Takha	Etawah	1.85	17.16	19.01	17.80	1.21
504 Mohari	Takha	Etawah	1.16	10.94	12.10	10.57	1.53
505 Murcha Tadehar	Takha	Etawah	0.29	3.56	3.85	2.38	1.47
506 Ptiyat	Takha	Etawah	0.99	8.42	9.41	6.70	2.71
507 Samthar	Takha	Etawah	0.66	7.84	8.50	5.11	3.39
508 Sarawan	Takha	Etawah	1.18	2.42	3.60	2.76	0.84
509 Sodhana	Takha	Etawah	0.35	1.89	2.24	1.71	0.53
510 Takha	Takha	Etawah	2.15	17.43	19.58	16.79	2.79
511 Virodhi	Takha	Etawah	0.00	0.00	0.00	0.00	0.00
512 Gangapuramoupur	Harintinganj	Faizabad	0.70	1.88	2.58	2.34	0.24
513 Haledakimapur	Harintinganj	Faizabad	1.12	3.62	4.74	3.67	1.07
514 Palialohani	Harintinganj	Faizabad	1.82	7.65	9.47	6.03	3.44
515 Paraspur	Harintinganj	Faizabad	0.87	2.88	3.75	0.03 2.74	1.01
516 Semra	Harintinganj	Faizabad	1.75	3.11	4.86	2.74	1.87
		Faizabad	2.13	5.73	4.80 7.86	2.99 5.21	2.65
517 Ajrauli 518 Aliour Khaiuri	Milkipur						
518 Alipur Khajuri	Milkipur	Faizabad	0.37	2.69	3.06	1.64	1.42
519 Bhagipur	Milkipur	Faizabad	0.18	1.20	1.38	0.98	0.40
520 Gothwar	Milkipur	Faizabad	2.58	4.45	7.03	6.39	0.64
521 Hisamuddinpur	Milkipur	Faizabad	0.56	2.58	3.14	2.80	0.34
522 Inayatnagaar	Milkipur	Faizabad	0.24	9.58	9.82	8.76	1.06
523 Khiharan	Milkipur	Faizabad	0.20	4.74	4.94	4.52	0.42
524 Kumbhi	Milkipur	Faizabad	0.27	6.00	6.27	5.46	0.81
525 Kuchera	Milkipur	Faizabad	0.22	3.66	3.88	2.66	1.22
526 Mahadauna	Milkipur	Faizabad	0.30	5.35	5.65	4.98	0.67
527 Majnai	Milkipur	Faizabad	0.89	4.88	5.77	4.16	1.61
528 Mavaikala	Milkipur	Faizabad	0.26	2.36	2.62	2.22	0.40
529 Mithegaon	Milkipur	Faizabad	0.20	3.41	3.61	2.90	0.71
530 Milkipur	Milkipur	Faizabad	1.91	4.93	6.84	5.61	1.23
531 Palia M.Kuchera	Milkipur	Faizabad	0.53	4.19	4.72	4.47	0.25
532 Parsawa	Milkipur	Faizabad	0.23	2.81	3.04	2.62	0.42
533 Saraighaneti	Milkipur	Faizabad	1.80	4.19	5.99	5.17	0.82
534 Sari	Milkipur	Faizabad	0.69	2.90	3.59	3.54	0.05
535 Sevra	Milkipur	Faizabad	1.17	7.64	8.81	6.12	2.69
536 Ghingaran	Milkipur	Faizabad	0.19	4.74	4.93	4.52	0.41
537 Taksara	Milkipur	Faizabad	0.76	2.39	3.15	3.09	0.06
538 Aivai	Asothar	Fatehpur	0.58	2.63	3.21	2.28	0.93
539 Ashodhar	Asothar	Fatehpur	9.70	22.29	31.99	28.21	3.78
540 Berui	Asothar	Fatehpur	0.82	1.81	2.63	2.31	0.32
541 Besari	Asothar	Fatehpur	0.60	0.60	1.20	0.80	0.40
542 Ghatampur	Asothar	Fatehpur	0.22	0.25	0.47	0.33	0.14
543 Harnava	Asothar	Fatehpur	0.27	1.75	2.02	1.96	0.06
544 Jamlamau	Asothar	Fatehpur	0.97	1.55	2.52	2.18	0.34
545 Jarauli	Asothar	Fatehpur	1.25	2.93	4.18	3.77	0.41
546 Premmau	Asothar	Fatehpur	0.67	1.80	2.47	1.89	0.58
547 Ramnagar	Asothar	Fatehpur	0.85	1.45	2.30	1.91	0.39
548 Saraikhalish	Asothar	Fatehpur	0.68	3.28	3.96	3.81	0.15
549 Sarkandi	Asothar	Fatehpur	5.01	10.93	15.94	13.71	2.23
550 Assrauli	Dhata	Fatehpur	2.04	2.85	4.89	4.46	0.43
	21000	i atonpui	2.04	2.00			0.10

551 Belahi	Dhata	Fatehpur	1.42	1.69	3.11	2.61	0.50
552 Jahagirnagar	Dhata	Fatehpur	2.08	5.34	7.42	6.41	1.01
553 Jham	Dhata	Fatehpur	1.01	3.65	4.66	3.89	0.77
554 Karikadhata	Dhata	Fatehpur	5.40	13.80	19.20	16.62	2.58
555 Kurmai	Dhata	Fatehpur	0.04	2.82	2.86	2.50	0.36
556 Narsinghpur	Dhata	Fatehpur	0.80	1.72	2.52	2.51	0.01
557 Shahnagar	Dhata	Fatehpur	1.04	1.29	2.33	2.12	0.21
558 Bhandana	Teliyani	Fatehpur	0.63	3.88	4.51	3.60	0.91
559 Chakbarari	Teliyani	Fatehpur	0.12	5.90	6.02	5.42	0.60
560 Hajipur	Teliyani	Fatehpur	0.12	7.67	7.79	6.94	0.85
561 Korai	Teliyani	Fatehpur	1.12	12.00	13.12	8.62	4.50
562 Aqbarpur Qutubpur	Jasarana	Firozabad	2.29	1.80	4.09	2.65	1.44
563 Aturra	Jasarana	Firozabad	0.71	1.99	2.70	2.09	0.61
564 Aurangabad	Jasrana	Firozabad	1.16	2.97	4.13	3.46	0.67
565 Badagaon	Jasrana	Firozabad	1.25	5.88	7.13	5.52	1.61
566 Bahat	Jasrana	Firozabad	1.48	3.95	5.43	4.73	0.70
567 Bhaidi	Jasrana	Firozabad	0.87	5.02	5.89	5.54	0.35
568 Jajgai	Jasrana	Firozabad	1.15	1.44	2.59	2.17	0.42
569 Jamalipur	Jasrana	Firozabad	0.00	0.00	0.00	0.00	0.00
570 Jasrana	Jasrana	Firozabad	1.55	8.87	10.42	8.97	1.45
571 Katorra	Jasrana	Firozabad	0.71	1.53	2.24	1.65	0.59
572 Khiriya Ahmad	Jasrana	Firozabad	0.60	2.44	3.04	2.38	0.66
573 Nagla Radi	Jasrana	Firozabad	0.45	1.17	1.62	1.08	0.54
574 Pachwa	Jasrana	Firozabad	0.49	3.11	3.60	2.97	0.63
575 Parauli	Jasrana	Firozabad	0.98	2.58	3.56	2.93	0.63
576 Roriya Shikamibahat	Jasrana	Firozabad	0.67	3.90	4.57	3.90	0.67
577 Sagarai	Jasrana	Firozabad	1.42	1.24	2.66	1.47	1.19
578 Sheomai	Jasrana	Firozabad	1.32	1.30	2.62	2.17	0.45
579 Todarpur Bhithari	Jasrana	Firozabad	0.42	1.16	1.58	1.11	0.47
580 Todarpur Bothari	Jasrana	Firozabad	0.42	1.15	1.57	1.11	0.46
581 Utarara	Jasrana	Firozabad	1.45	2.85	4.30	3.28	1.02
582 Amri	Shikohabad	Firozabad	0.00	0.00	0.00	0.00	0.00
583 Aroj	Shikohabad	Firozabad	0.00	0.00	0.00	0.00	0.00
584 Asuwa	Shikohabad	Firozabad	1.30	4.90	6.20	4.55	1.65
585 Dahini	Shikohabad	Firozabad	0.00	0.00	0.20	0.00	0.00
586 Dakhinara	Shikohabad	Firozabad	0.00	0.00	0.00	0.00	0.00
587 Dikhtauli	Shikohabad			0.00			0.00
		Firozabad	0.00		0.00	0.00	
588 Makhanpur	Shikohabad	Firozabad	1.13	5.39	6.52	4.27	2.25
589 Nagalabajdar	Shikohabad	Firozabad	0.00	0.00	0.00	0.00	0.00
590 Navli	Shikohabad	Firozabad	1.15	2.30	3.45	2.84	0.61
591 Nijampur	Shikohabad	Firozabad	1.07	4.11	5.18	4.50	0.68
592 Rajpur Balai	Shikohabad	Firozabad	2.32	3.26	5.58	4.73	0.85
593 Asalatnagar	Jewar	Gautambudhnagar	0.20	2.85	3.05	2.51	0.54
594 Banwari Vass	Jewar	Gautambudhnagar	0.12	1.00	1.12	0.91	0.21
595 Bhaipur Bahmanan	Jewar	Gautambudhnagar	0.18	1.85	2.03	1.82	0.21
596 Durerra	Jewar	Gautambudhnagar	0.30	2.50	2.80	2.44	0.36
597 Jewar khadar	Jewar	Gautambudhnagar	0.21	1.23	1.44	1.42	0.02
598 Jhuppa	Jewar	Gautambudhnagar	0.42	3.82	4.24	3.46	0.78
599 Khajpur	Jewar	Gautambudhnagar	0.16	1.55	1.71	1.44	0.27
600 Kishorepur	Jewar	Gautambudhnagar	0.17	1.54	1.71	1.40	0.31
601 Marhara	Jewar	Gautambudhnagar	0.21	1.60	1.81	1.78	0.03
602 Mohd. Dabad Kheda	Jewar	Gautambudhnagar	0.30	1.59	1.89	1.85	0.04
603 Mungtalla	Jewar	Gautambudhnagar	0.18	1.95	2.13	2.11	0.02
604 Muradgadhi	Jewar	Gautambudhnagar	0.10	0.78	0.92	0.74	0.02
605 Ramner	Jewar	Gautambudhnagar	0.14	2.59	2.73	2.46	0.10
606 Ronija		Gautambudhnagar	0.14	2.59	2.73 3.91	2.40 3.88	0.27
UUU KUIIJA	Jewar	Gautampuunnayal	0.20	3.71	3.91	3.00	0.05

		_					
607 Rustampur	Jewar	Gautambudhnagar	0.34	1.02	1.36	1.23	0.13
608 Takipur	Jewar	Gautambudhnagar	0.33	1.83	2.16	2.14	0.02
609 Adhaya	Bhojpur	Ghaziabad	0.04	3.04	3.08	2.91	0.17
610 Amrala	Bhojpur	Ghaziabad	0.04	2.97	3.01	2.43	0.58
611 Atrauli	Bhojpur	Ghaziabad	0.30	3.42	3.72	3.15	0.57
612 Aurangabad ditauri	Bhojpur	Ghaziabad	0.08	1.23	1.31	1.14	0.17
613 Aurnga bad Gadana	Bhojpur	Ghaziabad	0.62	4.28	4.90	3.77	1.13
614 Bajhera Bujurg	Bhojpur	Ghaziabad	0.72	1.41	2.13	1.58	0.55
615 Bhakarwa	Bhojpur	Ghaziabad	0.97	5.04	6.01	5.35	0.66
616 Bhatjan Palauta	Bhojpur	Ghaziabad	0.80	3.38	4.18	3.71	0.47
617 Duhari	Bhojpur	Ghaziabad	0.02	0.90	0.92	0.88	0.04
618 Gandunagla	Bhojpur	Ghaziabad	0.01	2.41	2.42	2.05	0.37
619 Jahagirpur	Bhojpur	Ghaziabad	0.36	2.47	2.83	2.20	0.63
620 Jamalipur	Bhojpur	Ghaziabad	0.98	1.16	2.14	1.24	0.90
621 Kadampur	Bhojpur	Ghaziabad	0.05	5.62	5.67	4.61	1.06
622 Khairpur Khairabad	Bhojpur	Ghaziabad	0.35	1.50	1.85	1.78	0.07
623 Latifpur Tibra	Bhojpur	Ghaziabad	0.00	0.00	0.00	0.00	0.00
624 Nagala Bhusa	Bhojpur	Ghaziabad	0.39	1.67	2.06	1.75	0.31
625 Phapphrana	Bhojpur	Ghaziabad	0.66	2.44	3.10	1.23	1.87
626 Pilkhuwa Dehat	Bhojpur	Ghaziabad	0.33	2.85	3.18	2.78	0.40
627 Roshanpur Salemabad	Bhojpur	Ghaziabad	1.01	2.66	3.67	3.35	0.32
628 Saidpur husainpur	Bhojpur	Ghaziabad	1.27	9.54	10.81	7.01	3.80
629 Sakalpur	Bhojpur	Ghaziabad	0.14	2.95	3.09	1.80	1.29
630 Salempur Suriyana	Bhojpur	Ghaziabad	0.14	1.16	1.82	1.52	0.30
631 Sarsai Nawar		Ghaziabad	0.00 5.20	9.22	14.42	12.17	2.25
632 Sherpur	Bhojpur Bhojpur	Ghaziabad	0.24	9.22 1.72	14.42	1.41	2.25 0.55
633 Sikari Khurd	Bhojpur				5.93		0.55
634 Talhaita	Bhojpur Bhojpur	Ghaziabad	0.47 0.21	5.46	5.93 5.65	5.47 5.23	0.46
	Bhojpur	Ghaziabad		5.44			
635 Alipur	Hapur	Ghaziabad	1.71	4.90	6.61	5.37	1.24
636 Babuganj	Hapur	Ghaziabad	0.76	3.50	4.26	3.58	0.68
637 Bachlauta	Hapur	Ghaziabad	2.22	3.74	5.96	5.55	0.41
638 Chhapkauli	Hapur	Ghaziabad	0.64	4.78	5.42	4.42	1.00
639 Dadapara	Hapur	Ghaziabad	0.11	2.11	2.22	2.08	0.14
640 Ghanura	Hapur	Ghaziabad	0.00	1.85	1.85	1.13	0.72
641 Ghirdharpur Tumrail	Hapur	Ghaziabad	0.38	3.48	3.86	3.38	0.48
642 Harsinghpur	Hapur	Ghaziabad	1.09	4.10	5.19	4.76	0.43
643 Hosiarpur	Hapur	Ghaziabad	1.65	0.00	1.65	0.00	1.65
644 Kharkeri	Hapur	Ghaziabad	0.23	2.36	2.59	2.23	0.36
645 Mahmoodpur	Hapur	Ghaziabad	1.25	3.85	5.10	4.52	0.58
646 Malakpur	Hapur	Ghaziabad	0.26	3.54	3.80	3.48	0.32
647 Nalihusainpur	Hapur	Ghaziabad	1.92	4.15	6.07	4.43	1.64
648 Patnamuradpur	Hapur	Ghaziabad	0.21	3.52	3.73	2.97	0.76
649 Raghunathpur	Hapur	Ghaziabad	0.28	4.57	4.85	4.52	0.33
650 Rasulpur	Hapur	Ghaziabad	0.53	7.32	7.85	6.72	1.13
651 Sadai	Hapur	Ghaziabad	2.40	11.55	13.95	11.28	2.67
652 Simrauli	Hapur	Ghaziabad	1.27	2.85	4.12	3.58	0.54
653 Tiyala	Hapur	Ghaziabad	0.71	5.59	6.30	6.05	0.25
654 Upaida	Hapur	Ghaziabad	0.92	9.00	9.92	7.58	2.34
655 Asalat Nagar	Muradnagar	Ghaziabad	0.19	2.84	3.03	2.50	0.53
656 Basantpur Setli	Muradnagar	Ghaziabad	0.02	4.08	4.10	3.40	0.70
657 Didoli	Muradnagar	Ghaziabad	0.37	3.20	3.57	2.60	0.97
658 Gayaspur	Muradnagar	Ghaziabad	0.41	3.04	3.45	2.78	0.67
659 Hisali	Muradnagar	Ghaziabad	0.08	1.90	1.98	1.75	0.23
660 JalalpurRhirar	Muradnagar	Ghaziabad	0.19	4.34	4.53	4.03	0.50
661 Kharjiwan	Muradnagar	Ghaziabad	0.24	3.25	3.49	2.87	0.62
662 Khindaura	Muradnagar	Ghaziabad	0.33	7.93	8.26	6.09	2.17
	managai	Chaziabad	0.00	1.00	0.20	0.00	2.17

663 Kurampur Mangawali	Muradnagar	Ghaziabad	0.73	3.08	3.81	3.35	0.46
664 Mijalrawali	Muradnagar	Ghaziabad	0.09	1.75	1.84	1.67	0.17
665 Mohamadpur	Muradnagar	Ghaziabad	1.58	2.55	4.13	3.72	0.41
666 Mohd.purkadim	Muradnagar	Ghaziabad	0.05	2.70	2.75	2.23	0.52
667 Nekpur savitanagar	Muradnagar	Ghaziabad	1.80	3.73	5.53	5.11	0.42
668 Pegga	Muradnagar	Ghaziabad	0.03	3.07	3.10	2.58	0.52
669 Rawalikalan	Muradnagar	Ghaziabad	1.35	5.15	6.50	3.60	2.90
670 Sarna Muradnagar	Muradnagar	Ghaziabad	1.10	2.43	3.53	3.12	0.41
671 Soda	Muradnagar	Ghaziabad	0.04	7.23	7.27	6.06	1.21
672 Sultanpur	Muradnagar	Ghaziabad	0.02	3.13	3.15	3.13	0.02
673 Akbarpur buklana	Simbhawali	Ghaziabad	1.29	3.30	4.59	3.26	1.33
674 Baksar	Simbhawali	Ghaziabad	0.00	0.00	0.00	0.00	0.00
675 Bhoapur	Simbhawali	Ghaziabad	0.20	1.40	1.60	1.50	0.10
676 Bhovapur	Simbhawali	Ghaziabad	1.01	1.40	2.41	1.50	0.91
677 Jhakhera Rahmatpur	Simbhawali	Ghaziabad	0.00	0.00	0.00	0.00	0.00
678 Khurana jahangirabad	Simbhawali	Ghaziabad	0.20	1.38	1.58	1.28	0.30
679 Naglavarh	Simbhawali	Ghaziabad	0.02	2.14	2.16	2.09	0.07
680 Raserra	Simbhawali	Ghaziabad	0.09	1.76	1.85	1.48	0.37
681 Ratupura	Simbhawali	Ghaziabad	0.36	3.86	4.22	3.77	0.45
682 Shariffpur	Simbhawali	Ghaziabad	0.17	3.98	4.15	3.69	0.46
683 Singanpur Bilahara	Simbhawali	Ghaziabad	0.00	1.05	1.05	1.03	0.02
684 Amral	Tajpur	Ghaziabad	0.00	0.00	0.00	0.00	0.02
685 Atrauli	Tajpur	Ghaziabad	0.00	0.00	0.00	0.00	0.00
686 Auditari	Tajpur	Ghaziabad	0.00	0.00	0.00	0.00	0.00
687 Duhari	Tajpur	Ghaziabad	0.00	0.00	0.00	0.00	0.00
688 Khairpur khairabad	Tajpur	Ghaziabad	0.00	0.00	0.00	0.00	0.00
689 Pilkhua dehat	••				0.00	0.00	0.00
	Tajpur Tajpur	Ghaziabad	0.00	0.00	0.00		0.00
690 Sikarikhurd	Tajpur Tajpur	Ghaziabad	0.00	0.00		0.00	
691 Zahangirpur	Tajpur Darashawar	Ghaziabad	0.00	0.00	0.00	0.00	0.00
692 Amawa Askaran	Barachawar	Ghazipur	0.00	0.00	0.00	0.00	0.00
693 Amhad	Barachawar	Ghazipur	0.00	0.00	0.00	0.00	0.00
694 Asawar	Barachawar	Ghazipur	0.00	0.00	0.00	0.00	0.00
695 Baddopur	Barachawar	Ghazipur	0.00	0.00	0.00	0.00	0.00
696 Barachawar	Barachawar	Ghazipur	0.00	0.00	0.00	0.00	0.00
697 Bharauli kala	Barachawar	Ghazipur	0.00	0.00	0.00	0.00	0.00
698 Bhidari	Barachawar	Ghazipur	0.00	0.00	0.00	0.00	0.00
699 Dubihan	Barachawar	Ghazipur	0.00	0.00	0.00	0.00	0.00
700 Gaura	Barachawar	Ghazipur	0.00	0.00	0.00	0.00	0.00
701 Govindpur	Barachawar	Ghazipur	0.00	0.00	0.00	0.00	0.00
702 Gosalpur	Barachawar	Ghazipur	0.00	0.00	0.00	0.00	0.00
703 Handaspur	Barachawar	Ghazipur	0.00	0.00	0.00	0.00	0.00
704 Kalupur	Barachawar	Ghazipur	0.00	0.00	0.00	0.00	0.00
705 Kamsari	Barachawar	Ghazipur	0.00	0.00	0.00	0.00	0.00
706 Kanhaura	Barachawar	Ghazipur	0.00	0.00	0.00	0.00	0.00
707 Mahuari	Barachawar	Ghazipur	0.00	0.00	0.00	0.00	0.00
708 Narainpur	Barachawar	Ghazipur	0.00	0.00	0.00	0.00	0.00
709 Newada	Barachawar	Ghazipur	0.00	0.00	0.00	0.00	0.00
710 Patar	Barachawar	Ghazipur	0.00	0.00	0.00	0.00	0.00
711 Patiya	Barachawar	Ghazipur	0.00	0.00	0.00	0.00	0.00
712 Sagapali Dayal	Barachawar	Ghazipur	0.00	0.00	0.00	0.00	0.00
713 Sher	Barachawar	Ghazipur	0.00	0.00	0.00	0.00	0.00
714 Tajpur	Barachawar	Ghazipur	0.00	0.00	0.00	0.00	0.00
715 Unchcha deeh	Barachawar	Ghazipur	0.00	0.00	0.00	0.00	0.00
716 Waki Khurd	Barachawar	Ghazipur	0.00	0.00	0.00	0.00	0.00
717 Badhwi	Deokali	Ghazipur	0.00	0.00	0.00	0.00	0.00
718 Bhitari Tarafsadar	Deokali	Ghazipur	0.00	0.00	0.00	0.00	0.00
		-					

719 Chhapara	Deokali	Ghazipur	0.00	0.00	0.00	0.00	0.00
720 Deochandpur	Deokali	Ghazipur	0.00	0.00	0.00	0.00	0.00
721 Dharikhurd	Deokali	Ghazipur	0.00	0.00	0.00	0.00	0.00
722 KusumhiKhund	Deokali	Ghazipur	0.00	0.00	0.00	0.00	0.00
723 Majha	Deokali	Ghazipur	0.00	0.00	0.00	0.00	0.00
724 Malishahpur	Deokali	Ghazipur	0.00	0.00	0.00	0.00	0.00
725 Mudarbha	Deokali	Ghazipur	0.00	0.00	0.00	0.00	0.00
726 Paharpur Kala	Deokali	Ghazipur	0.00	0.00	0.00	0.00	0.00
727 Razapur urf Amapur	Deokali	Ghazipur	0.00	0.00	0.00	0.00	0.00
728 Sihori	Deokali	Ghazipur	0.00	0.00	0.00	0.00	0.00
729 Sirgitha	Deokali	Ghazipur	0.00	0.00	0.00	0.00	0.00
730 Taraon	Deokali	Ghazipur	0.00	0.00	0.00	0.00	0.00
731 Yahipur	Deokali	Ghazipur	0.00	0.00	0.00	0.00	0.00
732 Asana	Kasimabad	Ghazipur	0.00	0.00	0.00	0.00	0.00
733 Badaura	Kasimabad	Ghazipur	0.00	0.00	0.00	0.00	0.00
734 Barar	Kasimabad	Ghazipur	0.00	0.00	0.00	0.00	0.00
735 Chawanpur Gani	Kasimabad	Ghazipur	0.00	0.00	0.00	0.00	0.00
736 Devali	Kasimabad	Ghazipur	0.00	0.00	0.00	0.00	0.00
737 Ichauri	Kasimabad	Ghazipur	0.00	0.00	0.00	0.00	0.00
738 Katyan Lahang	Kasimabad	Ghazipur	0.00	0.00	0.00	0.00	0.00
739 Kawal Patti	Kasimabad	Ghazipur	0.00	0.00	0.00	0.00	0.00
740 Mahdumpur	Kasimabad	Ghazipur	0.00	0.00	0.00	0.00	0.00
741 Maheshpur	Kasimabad	Ghazipur	0.00	0.00	0.00	0.00	0.00
742 Nagawan	Kasimabad	Ghazipur	0.00	0.00	0.00	0.00	0.00
743 Nasiruddinpur	Kasimabad	Ghazipur	0.00	0.00	0.00	0.00	0.00
744 Pali	Kasimabad	Ghazipur	0.00	0.00	0.00	0.00	0.00
745 Ramgarh	Kasimabad	Ghazipur	0.00	0.00	0.00	0.00	0.00
745 Rangan 746 Sanihua	Kasimabad	Ghazipur	0.00	0.00	0.00	0.00	0.00
740 Sannua 747 Shahbajpur	Kasimabad	Ghazipur	0.00	0.00	0.00	0.00	0.00
747 Shanbajpul 748 Sighaut	Kasimabad	•	0.00	0.00	0.00	0.00	0.00
749 Sonebarsa	Kasimabad	Ghazipur Ghazipur	0.00	0.00	0.00	0.00	0.00
750 Badagaon	Sadat	Ghazipur	0.00	0.00	0.00	0.00	0.00
751 Badhaw Khurd	Sadat	•	0.00	0.00	0.00	0.00	0.00
751 Badriaw Knurd 752 Beerbhan	Sadat	Ghazipur	0.00		0.00	0.00	
		Ghazipur		0.00 0.00	0.00		0.00 0.00
753 Bhala Khurd	Sadat	Ghazipur	0.00			0.00 0.00	
754 Bhimapar	Sadat	Ghazipur	0.00	0.00	0.00		0.00
755 Bhogwara	Sadat	Ghazipur	0.00	0.00	0.00	0.00	0.00
756 Bihari	Sadat	Ghazipur	0.00	0.00	0.00	0.00	0.00
757 Daliprai Patti	Sadat	Ghazipur	0.00	0.00	0.00	0.00	0.00
758 Gahani	Sadat	Ghazipur	0.00	0.00	0.00	0.00	0.00
759 Gaura	Sadat	Ghazipur	0.00	0.00	0.00	0.00	0.00
760 Ikara	Sadat	Ghazipur	0.00	0.00	0.00	0.00	0.00
761 Jagdishpur	Sadat	Ghazipur	0.00	0.00	0.00	0.00	0.00
762 Kaimwaliya	Sadat	Ghazipur	0.00	0.00	0.00	0.00	0.00
763 Kaneri	Sadat	Ghazipur	0.00	0.00	0.00	0.00	0.00
764 Makhdoompur	Sadat	Ghazipur	0.00	0.00	0.00	0.00	0.00
765 Mirzapur	Sadat	Ghazipur	0.00	0.00	0.00	0.00	0.00
766 Paliwar	Sadat	Ghazipur	0.00	0.00	0.00	0.00	0.00
767 Shahpur	Sadat	Ghazipur	0.00	0.00	0.00	0.00	0.00
768 shakhamai	Sadat	Ghazipur	0.00	0.00	0.00	0.00	0.00
769 Vrindaban	Sadat	Ghazipur	0.00	0.00	0.00	0.00	0.00
770 Ammarpur	Bansgaon	Gorakhpur	0.00	0.00	0.00	0.00	0.00
771 Bhairopur	Bansgaon	Gorakhpur	0.00	0.00	0.00	0.00	0.00
772 Jinginbhigaon	Bansgaon	Gorakhpur	0.00	0.00	0.00	0.00	0.00
773 Karhal	Bansgaon	Gorakhpur	0.00	0.00	0.00	0.00	0.00
774 Sarsodar	Bansgaon	Gorakhpur	0.00	0.00	0.00	0.00	0.00

775 Bhasaineresh	Brahampur	Gorakhpur	2.38	2.59	4.97	2.70	2.27
776 Brahampur	Brahampur	Gorakhpur	0.00	0.00	0.00	0.00	0.00
777 Jagaroo	Brahampur	Gorakhpur	0.00	0.00	0.00	0.00	0.00
778 Jairampur	Brahampur	Gorakhpur	0.00	0.00	0.00	0.00	0.00
779 Jangal Rasoolpur no. 2	Brahampur	Gorakhpur	0.00	0.00	0.00	0.00	0.00
780 Naduwa Gyanpur	Brahampur	Gorakhpur	0.00	0.00	0.00	0.00	0.00
781 Nauvabari	Brahampur	Gorakhpur	0.00	0.00	0.00	0.00	0.00
782 Gopalpur	Bramhapur	Gorakhpur	0.00	0.00	0.00	0.00	0.00
783 Konason Bersa	Bramhapur	Gorakhpur	0.00	0.00	0.00	0.00	0.00
784 Parsauni	Bramhapur	Gorakhpur	0.00	0.00	0.00	0.00	0.00
785 Bhaluwan	Kauriram	Gorakhpur	0.00	0.00	0.00	0.00	0.00
786 Gaushpur	Kauriram	Gorakhpur	0.00	0.00	0.00	0.00	0.00
787 Jagarnathpur	Kauriram	Gorakhpur	0.00	0.00	0.00	0.00	0.00
788 Jalalpur voriya	Kauriram	Gorakhpur	0.00	0.00	0.00	0.00	0.00
789 Janipur	Kauriram	Gorakhpur	0.00	0.00	0.00	0.00	0.00
790 Pansaur	Kauriram	Gorakhpur	0.00	0.00	0.00	0.00	0.00
791 Sahigaura	Kauriram	Gorakhpur	0.00	0.00	0.00	0.00	0.00
792 Salarpur	Kauriram	Gorakhpur	0.00	0.00	0.00	0.00	0.00
793 Ujahni Hasanpur	Kauriram	Gorakhpur	0.00	0.00	0.00	0.00	0.00
794 Umarsa	Kauriram	Gorakhpur	0.00	0.00	0.00	0.00	0.00
795 Sikrauli	Kurara	Hamirpur	0.30	2.52	2.82	2.07	0.75
796 Berri	Kurara	Hamirpur	1.37	8.85	10.22	6.96	3.26
797 Bhatpura	Kurara	•	0.07	5.93	6.00	5.84	0.16
798 Bicharauli	Kurara	Hamirpur	0.07	5.93 4.95	5.33	5.84 4.75	0.18
799 Bilora		Hamirpur	0.38	4.95 2.37	5.33 3.26	4.75 2.68	0.56
	Kurara	Hamirpur					
800 Chakothi	Kurara	Hamirpur	0.41	1.61	2.02	1.52	0.50
801 Deviganj	Kurara	Hamirpur	0.38	2.66	3.04	2.79	0.25
802 Jakhela	Kurara	Hamirpur	0.00	0.00	0.00	0.00	0.00
803 Jhalikhara	Kurara	Hamirpur	1.88	6.96	8.84	7.20	1.64
804 Kakaraul	Kurara	Hamirpur	0.26	6.47	6.73	6.00	0.73
805 Khandor	Kurara	Hamirpur	0.34	2.02	2.36	1.92	0.44
806 Kusmara	Kurara	Hamirpur	0.50	4.86	5.36	4.44	0.92
807 Mauli	Kurara	Hamirpur	0.35	7.65	8.00	6.25	1.75
808 Para	Kurara	Hamirpur	0.31	3.31	3.62	3.08	0.54
809 Qutubpur	Kurara	Hamirpur	0.41	3.40	3.81	3.37	0.44
810 Bandhur Bujurg	Muskara	Hamirpur	0.76	5.26	6.02	2.78	3.24
811 Bharkhari	Muskara	Hamirpur	0.15	5.72	5.87	5.60	0.27
812 Bihunikala	Muskara	Hamirpur	1.21	8.43	9.64	7.84	1.80
813 BihuniKhurd	Muskara	Hamirpur	0.70	10.50	11.20	9.60	1.60
814 Chani	Muskara	Hamirpur	0.21	5.75	5.96	5.41	0.55
815 Chedi Basyan	Muskara	Hamirpur	0.17	2.27	2.44	1.99	0.45
816 Jalalpur	Muskara	Hamirpur	0.00	0.00	0.00	0.00	0.00
817 Kargaun	Muskara	Hamirpur	0.31	1.95	2.26	2.17	0.09
818 Lodipur Jalalpur	Muskara	Hamirpur	0.25	3.26	3.51	3.23	0.28
819 Muskara	Muskara	Hamirpur	8.29	13.04	21.33	16.38	4.95
820 Pahari Bhitari	Muskara	Hamirpur	1.22	6.26	7.48	6.05	1.43
821 Tihar	Muskara	Hamirpur	0.26	7.25	7.51	6.40	1.11
822 Viwanr	Muskara	Hamirpur	1.24	9.38	10.62	8.89	1.73
823 Adgaon	Rath	Hamirpur	1.25	3.91	5.16	4.74	0.42
824 Atarauli	Rath	Hamirpur	0.10	3.48	3.58	3.06	0.52
825 Aurara	Rath	Hamirpur	1.17	2.13	3.30	3.10	0.20
826 Bakrahi	Rath	Hamirpur	0.48	4.78	5.26	4.47	0.79
827 Barel	Rath	Hamirpur	0.34	1.15	1.49	0.92	0.57
828 Bhsela	Rath	Hamirpur	3.01	1.57	4.58	3.85	0.73
829 Ekthaur	Rath	Hamirpur	0.16	1.51	1.67	0.84	0.83
830 Etora Rath	Rath	Hamirpur	0.10	2.28	2.30	1.80	0.50
	. au	nannpu	0.02	2.20	2.00	1.00	0.00

831 Galhiya	Rath	Hamirpur	0.01	1.93	1.94	1.44	0.50
832 Ghirwar	Rath	Hamirpur	0.30	2.78	3.08	2.30	0.78
833 Jhilbira	Rath	Hamirpur	1.22	1.93	3.15	2.86	0.29
834 Khararkar	Rath	Hamirpur	0.34	4.36	4.70	4.21	0.49
835 Kulhainda	Rath	Hamirpur	2.19	1.53	3.72	2.98	0.74
836 Kurra	Rath	Hamirpur	0.00	1.12	1.12	1.12	0.00
837 Majhgawan	Rath	Hamirpur	1.05	4.30	5.35	4.55	0.80
838 Mavai	Rath	Hamirpur	0.22	3.31	3.53	2.86	0.67
839 Muskarakhurd	Rath	Hamirpur	0.33	2.58	2.91	2.12	0.79
840 Nauranga	Rath	Hamirpur	1.00	5.55	6.55	1.11	5.44
841 Pharigari	Rath	Hamirpur	0.46	2.22	2.68	2.39	0.29
842 Tikaria	Rath	Hamirpur	2.29	1.66	3.95	3.53	0.42
843 Tolarawat	Rath	Hamirpur	0.75	7.40	8.15	6.90	1.25
844 Umaniyan	Rath	Hamirpur	0.36	1.65	2.01	1.67	0.34
845 Jarauli Sherpur	Bilgram	Hardoi	0.00	0.00	0.00	0.00	0.00
846 Kursatkhurd chhehat	Madhoganj	Hardoi	0.00	0.00	0.00	0.00	0.00
847 Kyoti Khwajipur	Madhoganj	Hardoi	0.00	0.00	0.00	0.00	0.00
848 Mithai	Madhoganj	Hardoi	0.00	0.00	0.00	0.00	0.00
849 Mudiyakhera	Madhoganj	Hardoi	0.00	0.00	0.00	0.00	0.00
850 Piparawa	Madhoganj	Hardoi	0.00	0.00	0.00	0.00	0.00
851 Sadarpur	Madhoganj	Hardoi	0.00	0.00	0.00	0.00	0.00
852 Tekhakutil	Madhoganj	Hardoi	0.00	0.00	0.00	0.00	0.00
853 Abha	Tadiyawan	Hardoi	0.00	0.00	0.00	0.00	0.00
		Hardoi	0.00	0.00	0.00	0.00	0.00
854 Adampur	Tadiyawan		0.00	0.00	0.00	0.00	0.00
855 Alinagar 856 Alisabad	Tadiyawan	Hardoi	0.00	0.00	0.00	0.00	0.00
	Tadiyawan	Hardoi					
857 Asari	Tadiyawan	Hardoi	0.00	0.00	0.00	0.00	0.00
858 Ayari	Tadiyawan	Hardoi	0.00	0.00	0.00	0.00	0.00
859 Babarmau	Tadiyawan	Hardoi	0.00	0.00	0.00	0.00	0.00
860 Bahad	Tadiyawan	Hardoi	0.00	0.00	0.00	0.00	0.00
861 Bahokha	Tadiyawan	Hardoi	0.00	0.00	0.00	0.00	0.00
862 Barsawan ahrapur	Tadiyawan	Hardoi	0.00	0.00	0.00	0.00	0.00
863 Bhaisary	Tadiyawan	Hardoi	0.00	0.00	0.00	0.00	0.00
864 Chiraichmau	Tadiyawan	Hardoi	0.00	0.00	0.00	0.00	0.00
865 Gursanda	Tadiyawan	Hardoi	0.00	0.00	0.00	0.00	0.00
866 Hariharpurrani	Tadiyawan	Hardoi	0.00	0.00	0.00	0.00	0.00
867 Jairajpur	Tadiyawan	Hardoi	0.00	0.00	0.00	0.00	0.00
868 Japra	Tadiyawan	Hardoi	0.00	0.00	0.00	0.00	0.00
869 jisniya khurd	Tadiyawan	Hardoi	0.00	0.00	0.00	0.00	0.00
870 Nanakganj	Tadiyawan	Hardoi	0.00	0.00	0.00	0.00	0.00
871 Nanhi	Tadiyawan	Hardoi	0.00	0.00	0.00	0.00	0.00
872 Pala	Tadiyawan	Hardoi	0.00	0.00	0.00	0.00	0.00
873 Patkuan	Tadiyawan	Hardoi	0.00	0.00	0.00	0.00	0.00
874 Phukahtiliyani	Tadiyawan	Hardoi	0.00	0.00	0.00	0.00	0.00
875 Purabahadur	Tadiyawan	Hardoi	0.00	0.00	0.00	0.00	0.00
876 Ramnagar	Tadiyawan	Hardoi	0.00	0.00	0.00	0.00	0.00
877 Royal	Tadiyawan	Hardoi	0.00	0.00	0.00	0.00	0.00
878 Sagrapur	Tadiyawan	Hardoi	0.00	0.00	0.00	0.00	0.00
879 Sakin Rasuapur	Tadiyawan	Hardoi	0.00	0.00	0.00	0.00	0.00
880 Sandila	Tadiyawan	Hardoi	0.00	0.00	0.00	0.00	0.00
881 Sikandarpur	Tadiyawan	Hardoi	0.00	0.00	0.00	0.00	0.00
882 Sisauna	Tadiyawan	Hardoi	0.00	0.00	0.00	0.00	0.00
883 Tadiyawa	Tadiyawan	Hardoi	0.00	0.00	0.00	0.00	0.00
884 Thok Khala	Tadiyawan	Hardoi	0.00	0.00	0.00	0.00	0.00
885 Tilwal	Tadiyawan	Hardoi	0.00	0.00	0.00	0.00	0.00
886 Unautti	Tadiyawan	Hardoi	0.00	0.00	0.00	0.00	0.00

887 Aajhi	Todarpur	Hardoi	0.00	0.00	0.00	0.00	0.00
888 Aalamnagar	Todarpur	Hardoi	0.00	0.00	0.00	0.00	0.00
889 Apari	Todarpur	Hardoi	0.00	0.00	0.00	0.00	0.00
890 Boodanpur	Todarpur	Hardoi	0.00	0.00	0.00	0.00	0.00
891 Faizullapur	Todarpur	Hardoi	0.00	0.00	0.00	0.00	0.00
892 Gauriya	Todarpur	Hardoi	0.00	0.00	0.00	0.00	0.00
893 Kamalpur	Todarpur	Hardoi	0.00	0.00	0.00	0.00	0.00
894 Kapoorpur	Todarpur	Hardoi	0.00	0.00	0.00	0.00	0.00
895 Karawa	Todarpur	Hardoi	0.00	0.00	0.00	0.00	0.00
896 Majhila	Todarpur	Hardoi	0.00	0.00	0.00	0.00	0.00
897 Parsai	Todarpur	Hardoi	0.00	0.00	0.00	0.00	0.00
898 Peela Mahuwa	Todarpur	Hardoi	0.00	0.00	0.00	0.00	0.00
899 Phattepur Gayant	Todarpur	Hardoi	0.00	0.00	0.00	0.00	0.00
900 Raigwa	Todarpur	Hardoi	0.00	0.00	0.00	0.00	0.00
901 Shahruwa	Todarpur	Hardoi	0.00	0.00	0.00	0.00	0.00
902 Umrauli	Todarpur	Hardoi	0.00	0.00	0.00	0.00	0.00
903 Amara	Machhali Shahar	Jaunpur	0.78	4.96	5.74	5.40	0.34
904 Bahniat	Machhali Shahar	Jaunpur	0.35	3.53	3.88	2.66	1.22
905 Bashata	Machhali Shahar	Jaunpur	1.54	3.78	5.32	2.76	2.56
906 Bhitunas	Machhali Shahar	Jaunpur	6.11	4.18	10.29	7.62	2.67
907 Godana	Machhali Shahar	Jaunpur	1.28	2.70	3.98	3.51	0.47
908 Jamalpur	Machhali Shahar	Jaunpur	2.99	1.86	4.85	2.82	2.03
909 Jamuhar	Machhali Shahar	Jaunpur	0.33	4.10	4.43	4.00	0.43
910 Kairunda	Machhali Shahar	Jaunpur	1.54	1.59	3.13	2.25	0.88
911 Karoundi	Machhali Shahar	Jaunpur	0.08	1.42	1.50	1.09	0.00
912 Khajurha	Machhali Shahar	Jaunpur	0.67	1.84	2.51	1.09	1.43
913 Rampurkalan	Machhali Shahar	Jaunpur	0.98	3.03	4.01	2.81	1.43
914 Semarhi	Machhali Shahar	Jaunpur	0.98 3.24	3.66	6.90	3.17	3.73
915 Tilora	Machhali Shahar	-	0.68	5.76	6.44	5.61	0.83
916 Tularpur	Machhali Shahar	Jaunpur	2.01	2.42	0.44 4.43	3.48	0.85
•		Jaunpur		2.42	4.43 5.79	3.40 4.47	1.32
917 Baderi 918 Balia	Madiyahu Madiyahu	Jaunpur	2.81 0.02	2.90 1.83	5.79 1.85	4.47 1.57	0.28
	Madiyahu	Jaunpur					
919 Bibipur	Madiyahu	Jaunpur	1.61	2.49	4.10	3.64	0.46
920 Ganapur	Madiyahu	Jaunpur	2.30	3.56	5.86	5.34	0.52
921 Jagarnathpur	Madiyahu	Jaunpur	0.33	1.91	2.24	1.59	0.65
922 Jamua	Madiyahu	Jaunpur	0.30	2.81	3.11	2.72	0.39
923 Kurani	Madiyahu	Jaunpur	2.11	4.02	6.13	3.42	2.71
924 Mahmadpur	Madiyahu	Jaunpur	0.12	2.86	2.98	2.43	0.55
925 Malsil	Madiyahu	Jaunpur	0.95	4.27	5.22	5.18	0.04
926 Meja	Madiyahu	Jaunpur	0.36	2.61	2.97	2.95	0.02
927 Mitepar	Madiyahu	Jaunpur	0.05	2.39	2.44	1.89	0.55
928 Mokajpur	Madiyahu	Jaunpur	0.11	2.38	2.49	2.47	0.02
929 Orilla	Madiyahu	Jaunpur	0.42	3.87	4.29	4.24	0.05
930 Purva	Madiyahu	Jaunpur	0.07	4.42	4.49	4.35	0.14
931 Raiya	Madiyahu	Jaunpur	2.77	2.48	5.25	2.16	3.09
932 Sivra	Madiyahu	Jaunpur	0.78	2.70	3.48	2.81	0.67
933 Ahmadpur	Mungrabadshahpur		1.17	1.89	3.06	2.76	0.30
934 Bambanyua	Mungrabadshahpur	-	1.72	6.09	7.81	7.46	0.35
935 Bhikpue	Mungrabadshahpur	-	1.11	6.35	7.46	6.53	0.93
936 Bhushahpur	Mungrabadshahpur	-	2.49	2.04	4.53	3.72	0.81
937 Chaundali	Mungrabadshahpur	-	0.81	2.85	3.66	2.43	1.23
938 Chilapur	Mungrabadshahpur	-	2.62	2.23	4.85	4.53	0.32
939 Gauriyadih	Mungrabadshahpur	-	0.80	4.81	5.61	4.82	0.79
940 Itahara	Mungrabadshahpur	-	2.48	3.48	5.96	4.09	1.87
941 Jaipalpur	Mungrabadshahpur	-	1.47	2.77	4.24	3.33	0.91
942 Jhakania	Mungrabadshahpur	Jaunpur	1.32	3.92	5.24	4.61	0.63

943 Madardih	Mungrabadshahpur	-	0.30	1.55	1.85	1.32	0.53
944 Mundav	Mungrabadshahpur	-	0.06	2.43	2.49	2.25	0.24
945 Phatupurkalah	Mungrabadshahpur	-	2.18	3.45	5.63	3.08	2.55
946 Raipur	Mungrabadshahpur	-	0.30	1.49	1.79	1.48	0.31
947 Rampur	Mungrabadshahpur	Jaunpur	3.05	4.26	7.31	5.98	1.33
948 Sarairenda	Mungrabadshahpur	Jaunpur	0.77	1.47	2.24	2.11	0.13
949 Shoasa	Mungrabadshahpur	Jaunpur	0.42	2.77	3.19	2.83	0.36
950 Sinery	Mungrabadshahpur	Jaunpur	2.97	4.40	7.37	6.15	1.22
951 Bijampur Puraini	Chail	Kaushambi	0.00	0.00	0.00	0.00	0.00
952 Chalauli	Chail	Kaushambi	0.00	0.00	0.00	0.00	0.00
953 Fatehpur Sahavpur	Chail	Kaushambi	0.00	0.00	0.00	0.00	0.00
954 Jalalpur Shana	Chail	Kaushambi	0.00	0.00	0.00	0.00	0.00
955 Kadra	Chail	Kaushambi	0.00	0.00	0.00	0.00	0.00
956 Paharpur Sudhwar	Chail	Kaushambi	0.00	0.00	0.00	0.00	0.00
957 Shekhpur rasolpur	Chail	Kaushambi	0.00	0.00	0.00	0.00	0.00
958 Vilaspur	Chail	Kaushambi	0.00	0.00	0.00	0.00	0.00
959 Mohammedapur	Chail	Kaushambi	0.00	0.00	0.00	0.00	0.00
•							
960 Rasoolabad	Chail	Kaushambi	0.00	0.00	0.00	0.00	0.00
961 Adil	Manjhanpur	Kaushambi	0.00	0.00	0.00	0.00	0.00
962 Bandhawa rajvar	Manjhanpur	Kaushambi	0.00	0.00	0.00	0.00	0.00
963 Gaushpur Tikari	Manjhanpur	Kaushambi	0.00	0.00	0.00	0.00	0.00
964 Jajauli	Manjhanpur	Kaushambi	0.00	0.00	0.00	0.00	0.00
965 Arai Sumerpur	Mooratganj	Kaushambi	0.00	0.00	0.00	0.00	0.00
966 Ashraphpur	Mooratganj	Kaushambi	0.00	0.00	0.00	0.00	0.00
967 Badhui	Mooratganj	Kaushambi	0.00	0.00	0.00	0.00	0.00
968 Balihawandeh	Mooratganj	Kaushambi	0.00	0.00	0.00	0.00	0.00
969 Baraisalem	Mooratganj	Kaushambi	0.00	0.00	0.00	0.00	0.00
970 Birauli	Mooratganj	Kaushambi	0.00	0.00	0.00	0.00	0.00
971 Chakmahpur	Mooratganj	Kaushambi	0.00	0.00	0.00	0.00	0.00
972 Fareedpur Chaktajpur	Mooratganj	Kaushambi	0.00	0.00	0.00	0.00	0.00
973 Darveshpur	Mooratganj	Kaushambi	0.00	0.00	0.00	0.00	0.00
974 Gramin Bharwari	Mooratganj	Kaushambi	0.00	0.00	0.00	0.00	0.00
975 Husainpur	Mooratganj	Kaushambi	0.00	0.00	0.00	0.00	0.00
976 jagdeespur	Mooratganj	Kaushambi	0.00	0.00	0.00	0.00	0.00
977 Kazipur Junaidpur	Mooratganj	Kaushambi	0.00	0.00	0.00	0.00	0.00
978 Malak Muinuddinpur	Mooratganj	Kaushambi	0.00	0.00	0.00	0.00	0.00
979 Malak Maindudinpur 979 MalakBharat	Mooratganj	Kaushambi	0.00	0.00	0.00	0.00	0.00
		Kaushambi	0.00	0.00	0.00	0.00	0.00
980 MalakNagar	Mooratganj						
981 Mauli	Mooratganj	Kaushambi	0.00	0.00	0.00	0.00	0.00
982 Mohiuddinpur Gaus	Mooratganj	Kaushambi	0.00	0.00	0.00	0.00	0.00
983 Patti Narwar	Mooratganj	Kaushambi	0.00	0.00	0.00	0.00	0.00
984 Pharidpur	Mooratganj	Kaushambi	0.00	0.00	0.00	0.00	0.00
985 Rasoolpurkaji	Mooratganj	Kaushambi	0.00	0.00	0.00	0.00	0.00
986 Sakara	Mooratganj	Kaushambi	0.00	0.00	0.00	0.00	0.00
987 Santa	Mooratganj	Kaushambi	0.00	0.00	0.00	0.00	0.00
988 Shakha Baripur	Mooratganj	Kaushambi	0.00	0.00	0.00	0.00	0.00
989 Siriyawakala	Mooratganj	Kaushambi	0.00	0.00	0.00	0.00	0.00
990 Badhara	Bishunpur	Kushinagar	2.05	4.11	6.16	5.77	0.39
991 Badhparana	Bishunpur	Kushinagar	0.00	0.00	0.00	0.00	0.00
992 Chiraihava	Bishunpur	Kushinagar	0.00	0.00	0.00	0.00	0.00
993 Dhauhara	Bishunpur	Kushinagar	1.11	2.84	3.95	3.54	0.41
994 Dubauli Bhamnauli	Bishunpur	Kushinagar	0.15	2.66	2.81	1.96	0.85
995 Jangalshahpur	Bishunpur	Kushinagar	0.75	2.94	3.69	3.06	0.63
996 Kanhi Chhapra	Bishunpur	Kushinagar	0.16	4.48	4.64	4.40	0.24
997 Liladhar Chhapra	Bishunpur	Kushinagar	0.10	1.03	1.14	0.95	0.24
998 Motipurchhapara	Bishunpur	Kushinagar	0.00	0.00	0.00	0.95	0.19
	Distrutiput	Nusilliayal	0.00	0.00	0.00	0.00	0.00

999 Nandlal chhapara	Bishunpur	Kushinagar	0.00	0.00	0.00	0.00	0.00
1000 Purnaha bujurg	Bishunpur	Kushinagar	0.12	1.23	1.35	1.11	0.24
1001 Sarpatahi	Bishunpur	Kushinagar	0.28	2.25	2.53	2.13	0.40
1002 Sirsiya	Bishunpur	Kushinagar	0.02	1.08	1.10	1.09	0.01
1003 Sonval	Bishunpur	Kushinagar	0.36	6.26	6.62	6.13	0.49
1004 Tripokpur khurd	Bishunpur	Kushinagar	0.05	1.88	1.93	1.84	0.09
1005 Virid Ramnagar	Bishunpur	Kushinagar	0.11	1.47	1.58	1.37	0.21
1006 Nandlal Chhapra	Kushinagar	Kushinagar	0.22	1.42	1.64	1.27	0.37
1007 Adrauna	Ramkola	Kushinagar	1.41	6.03	7.44	7.10	0.34
1008 AgawaBazar	Ramkola	Kushinagar	0.85	4.35	5.20	4.66	0.54
1009 Ahirauli	Ramkola	Kushinagar	1.76	2.33	4.09	3.64	0.45
1010 Badharababu	Ramkola	Kushinagar	0.26	3.22	3.48	0.75	2.73
1011 Bagaharkhurd	Ramkola	Kushinagar	0.38	2.77	3.15	2.78	0.37
1012 Barvamahadewa	Ramkola	Kushinagar	0.04	8.34	8.38	8.17	0.21
1013 Chandarpur	Ramkola	Kushinagar	0.15	5.59	5.74	4.15	1.59
1014 Karana	Ramkola	Kushinagar	0.33	3.09	3.42	2.48	0.94
1015 Khairrawa	Ramkola	Kushinagar	0.21	2.48	2.69	2.37	0.32
1016 Kushai	Ramkola	Kushinagar	0.24	2.49	2.73	1.97	0.76
1017 Kushha	Ramkola	Kushinagar	0.47	13.34	13.81	11.50	2.31
1018 Motipakar	Ramkola	Kushinagar	0.12	1.87	1.99	1.64	0.35
1019 Pappur	Ramkola	Kushinagar	1.14	4.19	5.33	4.45	0.88
1020 Parsoni	Ramkola	Kushinagar	0.85	1.35	2.20	0.96	1.24
1021 Pidari	Ramkola	Kushinagar	0.08	2.13	2.21	1.95	0.26
1022 Soharawa	Ramkola	Kushinagar	0.64	1.96	2.60	2.52	0.08
1023 Baghparana	Bishunpur	Kushinagar	0.82	1.72	2.54	2.52	0.02
1024 Ahamadpur Khera	Bakshi ka Talab	Lucknow	0.00	0.00	0.00	0.00	0.00
1025 Asanaha	Bakshi ka Talab	Lucknow	0.00	0.00	0.00	0.00	0.00
1026 Banauga	Bakshi ka Talab	Lucknow	0.00	0.00	0.00	0.00	0.00
1027 Bargadikala	Bakshi ka Talab	Lucknow	0.00	0.00	0.00	0.00	0.00
1028 Chandanapur	Bakshi ka Talab	Lucknow	0.00	0.00	0.00	0.00	0.00
1029 Devarai Kala	Bakshi ka Talab	Lucknow	0.00	0.00	0.00	0.00	0.00
1030 Dudhra	Bakshi ka Talab	Lucknow	0.00	0.00	0.00	0.00	0.00
1031 Jaikhanwa	Bakshi ka Talab	Lucknow	0.00	0.00	0.00	0.00	0.00
1032 Karaudi	Bakshi ka Talab	Lucknow	0.00	0.00	0.00	0.00	0.00
1033 Kusarana	Bakshi ka Talab Bakabi ka Talab	Lucknow	0.00	0.00	0.00	0.00	0.00
1034 Lughauti	Bakshi ka Talab	Lucknow	0.00	0.00	0.00	0.00	0.00
1035 Malapur	Bakshi ka Talab	Lucknow	0.00	0.00	0.00	0.00	0.00
1036 Malookpur	Bakshi ka Talab	Lucknow	0.00	0.00	0.00	0.00	0.00
1037 Masautipur	Bakshi ka Talab	Lucknow	0.00	0.00	0.00	0.00	0.00
1038 Nagaha	Bakshi ka Talab Bakabi ka Talab	Lucknow	0.00	0.00	0.00	0.00	0.00
1039 Rampur Devai	Bakshi ka Talab Bakabi ka Talab	Lucknow	0.00	0.00	0.00	0.00	0.00
1040 Sultanpur	Bakshi ka Talab Chinhat	Lucknow	0.00	0.00	0.00	0.00	0.00
1041 Akloonagar		Lucknow Lucknow	0.00	0.00	0.00	0.00	0.00
1042 Allunagar Diguria	Chinhat		0.00	0.00	0.00	0.00	0.00 0.00
1043 Anaurkala 1044 Baikhmau	Chinhat	Lucknow	0.00	0.00	0.00	0.00	
1045 Bamamau	Chinhat Chinhat	Lucknow Lucknow	0.00 0.00	0.00 0.00	0.00 0.00	0.00 0.00	0.00 0.00
1046 Bhaila	Chinhat	Lucknow	0.00	0.00	0.00	0.00	0.00
			0.00				
1047 Bhalesamai 1048 Bharwara	Chinhat Chinhat	Lucknow Lucknow	0.00	0.00 0.00	0.00 0.00	0.00 0.00	0.00 0.00
1048 Bharwara 1049 Bharwari	Chinhat	Lucknow	0.00	0.00	0.00	0.00	0.00
1049 Bharwan 1050 Chandana Cell	Chinhat	Lucknow	0.00	0.00	0.00	0.00	
	Chinhat		0.00	0.00	0.00	0.00	0.00 0.00
1051 Chandiyamau 1052 Deoria	Chinhat	Lucknow Lucknow	0.00	0.00	0.00	0.00	0.00
1052 Deona 1053 Dhantigara Cell	Chinhat	Lucknow	0.00	0.00	0.00	0.00	0.00
1053 Dhaniigara Ceil 1054 Dugwar	Chinhat	Lucknow	0.00	0.00	0.00	0.00	0.00
1034 Dugwai	Ommat	LUCKIOW	0.00	0.00	0.00	0.00	0.00

1055 Ganeshpurrahmanpur	Chinhat	Lucknow	0.00	0.00	0.00	0.00	0.00
1056 Ghatigara	Chinhat	Lucknow	0.00	0.00	0.00	0.00	0.00
1057 Jhaila	Chinhat	Lucknow	0.00	0.00	0.00	0.00	0.00
1058 Juggaur	Chinhat	Lucknow	0.00	0.00	0.00	0.00	0.00
1059 Kamalpur Poorabgaon	Chinhat	Lucknow	0.00	0.00	0.00	0.00	0.00
1060 Karnalpur	Chinhat	Lucknow	0.00	0.00	0.00	0.00	0.00
1061 Kharagpur	Chinhat	Lucknow	0.00	0.00	0.00	0.00	0.00
1062 Laulai	Chinhat	Lucknow	0.00	0.00	0.00	0.00	0.00
1063 Laxipur Mauli	Chinhat	Lucknow	0.00	0.00	0.00	0.00	0.00
1064 Mahaura	Chinhat	Lucknow	0.00	0.00	0.00	0.00	0.00
1065 Makdumpur	Chinhat	Lucknow	0.00	0.00	0.00	0.00	0.00
1066 Maleshemau	Chinhat	Lucknow	0.00	0.00	0.00	0.00	0.00
1067 Marhanpur	Chinhat	Lucknow	0.00	0.00	0.00	0.00	0.00
1068 Mutakpur	Chinhat	Lucknow	0.00	0.00	0.00	0.00	0.00
1069 Naraharpur	Chinhat	Lucknow	0.00	0.00	0.00	0.00	0.00
1070 Naubastakalan	Chinhat	Lucknow	0.00	0.00	0.00	0.00	0.00
1071 Nijampur malhaur	Chinhat	Lucknow	0.00	0.00	0.00	0.00	0.00
1072 Nizampur	Chinhat	Lucknow	0.00	0.00	0.00	0.00	0.00
1073 Palahari	Chinhat	Lucknow	0.00	0.00	0.00	0.00	0.00
1074 Palhari Cell	Chinhat	Lucknow	0.00	0.00	0.00	0.00	0.00
1075 Panama	Chinhat	Lucknow	0.00	0.00	0.00	0.00	0.00
1076 Papnamau	Chinhat	Lucknow	0.00	0.00	0.00	0.00	0.00
1077 Raiya	Chinhat	Lucknow	0.00	0.00	0.00	0.00	0.00
1078 Sanaura	Chinhat	Lucknow	0.00	0.00	0.00	0.00	0.00
1079 Sarai Sekh	Chinhat	Lucknow	0.00	0.00	0.00	0.00	0.00
1080 Saraura	Chinhat	Lucknow	0.00	0.00	0.00	0.00	0.00
1081 Semra	Chinhat	Lucknow	0.00	0.00	0.00	0.00	0.00
1082 Semra Shah	Chinhat	Lucknow	0.00	0.00	0.00	0.00	0.00
1083 Tashmipur Mauti	Chinhat	Lucknow	0.00	0.00	0.00	0.00	0.00
1084 Tivaripur	Chinhat	Lucknow	0.00	0.00	0.00	0.00	0.00
1085 UttarDhauna	Chinhat	Lucknow	0.00	0.00	0.00	0.00	0.00
1086 Vokhmau	Chinhat	Lucknow	0.00	0.00	0.00	0.00	0.00
	Kakori		0.00	0.00	0.00	0.00	0.00
1087 Amethiya Salempur		Lucknow					
1088 Ati.Town area	Kakori	Lucknow	0.00	0.00	0.00 0.00	0.00	0.00
1089 Baharoo	Kakori	Lucknow	0.00	0.00		0.00	0.00
1090 Basraila	Kakori	Lucknow	0.00	0.00	0.00	0.00	0.00
1091 Bhallia	Kakori	Lucknow	0.00	0.00	0.00	0.00	0.00
1092 Dashari	Kakori	Lucknow	0.00	0.00	0.00	0.00	0.00
1093 Dona	Kakori	Lucknow	0.00	0.00	0.00	0.00	0.00
1094 Fatehganj	Kakori	Lucknow	0.00	0.00	0.00	0.00	0.00
1095 Gosalalpur	Kakori	Lucknow	0.00	0.00	0.00	0.00	0.00
1096 Hardoiya Lalnagar	Kakori	Lucknow	0.00	0.00	0.00	0.00	0.00
1097 Mahiyatmau	Kakori	Lucknow	0.00	0.00	0.00	0.00	0.00
1098 Maliya	Kakori	Lucknow	0.00	0.00	0.00	0.00	0.00
1099 Mohammadpurkusum	Kakori	Lucknow	0.00	0.00	0.00	0.00	0.00
1100 Muzaffar nagar Palia	Kakori	Lucknow	0.00	0.00	0.00	0.00	0.00
1101 Naharu	Kakori	Lucknow	0.00	0.00	0.00	0.00	0.00
1102 Rasoolpur	Kakori	Lucknow	0.00	0.00	0.00	0.00	0.00
1103 Saifalpur	Kakori	Lucknow	0.00	0.00	0.00	0.00	0.00
1104 Sakara	Kakori	Lucknow	0.00	0.00	0.00	0.00	0.00
1105 Salempur Pataura	Kakori	Lucknow	0.00	0.00	0.00	0.00	0.00
1106 Sherpur Mau	Kakori	Lucknow	0.00	0.00	0.00	0.00	0.00
1107 Shivri	Kakori	Lucknow	0.00	0.00	0.00	0.00	0.00
1108 Sikarauri	Kakori	Lucknow	0.00	0.00	0.00	0.00	0.00
1109 Siura	Kakori	Lucknow	0.00	0.00	0.00	0.00	0.00
1110 Ahamadabad	Malihabad	Lucknow	0.00	0.00	0.00	0.00	0.00

1111 Allupur	Malihabad	Lucknow	0.00	0.00	0.00	0.00	0.00
1112 Bhadauli	Malihabad	Lucknow	0.00	0.00	0.00	0.00	0.00
1113 Bhatohiya	Malihabad	Lucknow	0.00	0.00	0.00	0.00	0.00
1114 Daulatpur	Malihabad	Lucknow	0.00	0.00	0.00	0.00	0.00
1115 Fatehnagar	Malihabad	Lucknow	0.00	0.00	0.00	0.00	0.00
1116 Gadhisjarkha	Malihabad	Lucknow	0.00	0.00	0.00	0.00	0.00
1117 Ghusauli	Malihabad	Lucknow	0.00	0.00	0.00	0.00	0.00
1118 Hamirapur	Malihabad	Lucknow	0.00	0.00	0.00	0.00	0.00
1119 Jauria	Malihabad	Lucknow	0.00	0.00	0.00	0.00	0.00
1120 Jindaur	Malihabad	Lucknow	0.00	0.00	0.00	0.00	0.00
1121 Kahla	Malihabad	Lucknow	0.00	0.00	0.00	0.00	0.00
1122 Kaithulia	Malihabad	Lucknow	0.00	0.00	0.00	0.00	0.00
1123 Kasmandakhurd	Malihabad	Lucknow	0.00	0.00	0.00	0.00	0.00
1124 Kasmandikala	Malihabad	Lucknow	0.00	0.00	0.00	0.00	0.00
1125 Khalispur	Malihabad	Lucknow	0.00	0.00	0.00	0.00	0.00
1126 Kharauha	Malihabad	Lucknow	0.00	0.00	0.00	0.00	0.00
1127 Madhopur	Malihabad	Lucknow	0.00	0.00	0.00	0.00	0.00
1128 Madwana	Malihabad	Lucknow	0.00	0.00	0.00	0.00	0.00
1129 Mandauli	Malihabad	Lucknow	0.00	0.00	0.00	0.00	0.00
1130 Mawaikala	Malihabad	Lucknow	0.00	0.00	0.00	0.00	0.00
1131 Roosena	Malihabad	Lucknow	0.00	0.00	0.00	0.00	0.00
1132 Ruknapur	Malihabad	Lucknow	0.00	0.00	0.00	0.00	0.00
1133 Sarawa	Malihabad	Lucknow	0.00	0.00	0.00	0.00	0.00
1134 Sukhaula	Malihabad	Lucknow	0.00	0.00	0.00	0.00	0.00
			0.00		0.00	0.00	0.00
1135 Tarauna	Malihabad	Lucknow		0.00	0.00 5.40		
1136 `Bakayan	Hasayan	Maha Maya Nagar	0.00	5.40		5.33	0.07
1137 Amritpur	Hasayan	Maha Maya Nagar	0.68	1.06	1.74	1.18	0.56
1138 Badabdulhaipur	Hasayan	Maha Maya Nagar	0.81	3.69	4.50	4.02	0.48
1139 Badi	Hasayan	Maha Maya Nagar	1.62	2.31	3.93	3.46	0.47
1140 Barsouli	Hasayan	Maha Maya Nagar	0.62	3.10	3.72	2.85	0.87
1141 Basai bawas	Hasayan	Maha Maya Nagar	1.74	5.98	7.72	6.02	1.70
1142 Bhaikuri	Hasayan	Maha Maya Nagar	1.11	3.64	4.75	4.06	0.69
1143 Biramai Nagla	Hasayan	Maha Maya Nagar	0.75	5.12	5.87	5.46	0.41
1144 Biramai Nagla Vision	Hasayan	Maha Maya Nagar	0.76	5.12	5.88	5.46	0.42
1145 Ginauli Kishanpur	Hasayan	Maha Maya Nagar	0.80	3.75	4.55	3.88	0.67
1146 Inayatpur	Hasayan	Maha Maya Nagar	0.18	5.37	5.55	4.34	1.21
1147 Itarni	Hasayan	Maha Maya Nagar	0.08	1.19	1.27	1.14	0.13
1148 Jaraira	Hasayan	Maha Maya Nagar	0.17	3.90	4.07	3.57	0.50
1149 Jarinpur	Hasayan	Maha Maya Nagar	0.55	2.43	2.98	2.71	0.27
1150 Kalupur	Hasayan	Maha Maya Nagar	1.90	2.88	4.78	4.15	0.63
1151 Kanou	Hasayan	Maha Maya Nagar	1.01	5.23	6.24	5.70	0.54
1152 Mathurapur	Hasayan	Maha Maya Nagar	0.19	2.09	2.28	1.09	1.19
1153 Na patti devari	Hasayan	Maha Maya Nagar	1.65	5.09	6.74	6.63	0.11
1154 Nagalameea	Hasayan	Maha Maya Nagar	2.35	2.28	4.63	4.38	0.25
1155 Nagla Shakat	Hasayan	Maha Maya Nagar	1.32	2.34	3.66	1.60	2.06
1156 Naraee	Hasayan	Maha Maya Nagar	1.10	3.45	4.55	3.22	1.33
1157 Para	Hasayan	Maha Maya Nagar	0.64	7.47	8.11	7.30	0.81
1158 Pularimugulgathi	Hasayan	Maha Maya Nagar	1.55	6.45	8.00	7.61	0.39
1159 Sighauli	Hasayan	Maha Maya Nagar	0.95	1.81	2.76	2.46	0.30
1160 Alhaipur	Hathras	Maha Maya Nagar	1.83	9.29	11.12	10.80	0.32
1161 Bagharoo	Hathras	Maha Maya Nagar	0.22	2.67	2.89	2.04	0.85
1162 Bahanpur	Hathras	Maha Maya Nagar	3.10	2.11	5.21	0.00	5.21
1163 Barabhana	Hathras	Maha Maya Nagar	1.16	8.80	9.96	7.28	2.68
1164 Devinagar	Hathras	Maha Maya Nagar	1.23	2.76	3.99	3.72	0.27
1165 Gangkauli	Hathras	Maha Maya Nagar	0.04	2.09	2.13	0.71	1.42
1166 Gijrauli	Hathras	Maha Maya Nagar	0.67	2.33	3.00	2.07	0.93

1167 Hathras Dehat	Hathras	Maha Maya Nagar	4.44	11.85	16.29	14.94	1.35
1168 Jalalpur	Hathras	Maha Maya Nagar	1.83	0.90	2.73	0.66	2.07
1169 Kalwaari	Hathras	Maha Maya Nagar	0.28	2.60	2.88	1.96	0.92
1170 Lakhanoo	Hathras	Maha Maya Nagar	0.23	1.91	2.14	1.05	1.09
1171 Maho	Hathras	Maha Maya Nagar	1.89	3.16	5.05	4.13	0.92
1172 Shahjadpur	Hathras	Maha Maya Nagar	2.81	1.52	4.33	3.79	0.54
1173 Sokhana	Hathras	Maha Maya Nagar	0.52	5.23	5.75	5.23	0.52
1174 Tharfara	Hathras	Maha Maya Nagar	0.20	2.93	3.13	2.88	0.25
1175 Vagau	Hathras	Maha Maya Nagar	0.22	2.66	2.88	2.04	0.84
1176 Vahanpur	Hathras	Maha Maya Nagar	3.10	2.11	5.21	4.64	0.57
1177 Anigari	Mursan	Maha Maya Nagar	0.07	2.07	2.14	2.04	0.10
1178 Chachpurmataila	Mursan	Maha Maya Nagar	0.48	1.97	2.45	1.79	0.66
1179 Chitawar	Mursan	Maha Maya Nagar	0.40	2.17	2.57	2.13	0.44
1180 Daudabanka	Mursan	Maha Maya Nagar	0.20	2.27	2.47	1.70	0.77
1181 Gaujia	Mursan	Maha Maya Nagar	0.60	2.95	3.55	2.40	1.15
1182 Guwarari	Mursan	Maha Maya Nagar	0.42	1.55	1.97	1.68	0.29
1183 Khera Baramai	Mursan	Maha Maya Nagar	0.54	1.65	2.19	1.60	0.59
1184 Khutipuri	Mursan	Maha Maya Nagar	0.09	2.66	2.75	2.33	0.42
1185 Kunvarpur nayabas	Mursan	Maha Maya Nagar	0.71	3.78	4.49	3.33	1.16
1186 Nagla Babu	Mursan	Maha Maya Nagar	1.82	3.75	5.57	3.78	1.79
1187 Nagla Daya	Mursan	Maha Maya Nagar	0.95	3.49	4.44	2.25	2.19
1188 Patakhas	Mursan	Maha Maya Nagar	0.22	1.79	2.01	1.54	0.47
1189 Pitawar	Mursan	Maha Maya Nagar	0.39	2.17	2.56	2.13	0.43
1190 Tuksan	Mursan	Maha Maya Nagar	1.49	2.26	3.75	1.95	1.80
1191 Agrana Jarara	Shikandara Rao	Maha Maya Nagar	0.13	3.74	3.87	3.18	0.69
1192 Agsauli	Shikandara Rao	Maha Maya Nagar	6.33	7.00	13.33	8.52	4.81
1193 Bajidpur	Shikandara Rao	Maha Maya Nagar	0.44	4.91	5.35	4.76	0.59
1194 Barai Shahpur	Shikandara Rao	Maha Maya Nagar	0.17	5.02	5.19	4.27	0.92
1195 Baratarkhas	Shikandara Rao	Maha Maya Nagar	0.11	2.75	2.86	2.36	0.50
1196 Bargawan	Shikandara Rao	Maha Maya Nagar	0.00	0.00	0.00	0.00	0.00
1197 Barishahpur	Shikandara Rao	Maha Maya Nagar	0.17	5.01	5.18	4.27	0.91
1198 Bhaikara	Shikandara Rao	Maha Maya Nagar	1.58	3.70	5.28	0.00	5.28
1199 Dandesari	Shikandara Rao	Maha Maya Nagar	1.78	5.08	6.86	5.80	1.06
1200 Ganthari shahpur	Shikandara Rao	Maha Maya Nagar	0.54	2.69	3.23	2.53	0.70
1201 Guraitha Sultanpur	Shikandara Rao	Maha Maya Nagar	0.47	2.80	3.27	2.46	0.81
1202 Kachaura	Shikandara Rao	Maha Maya Nagar	0.58	12.34	12.92	0.00	12.92
1203 Kijarpur	Shikandara Rao	Maha Maya Nagar	0.25	4.17	4.42	4.22	0.20
1204 Liha Alampur	Shikandara Rao	Maha Maya Nagar	0.25	2.81	3.06	2.93	0.13
1205 Mauchirail	Shikandara Rao	Maha Maya Nagar	0.31	3.83	4.14	3.16	0.98
1206 Misi Mirzapur	Shikandara Rao	Maha Maya Nagar	0.43	3.04	3.47	3.01	0.46
1207 Naglajalal	Shikandara Rao	Maha Maya Nagar	2.50	2.94	5.44	5.31	0.13
1208 Nainagla Nahar	Shikandara Rao	Maha Maya Nagar	0.58	3.30	3.88	3.41	0.47
1209 Nauthraispur	Shikandara Rao	Maha Maya Nagar	0.38	0.25	0.63	0.00	0.63
1210 NijraGokulpur	Shikandara Rao	Maha Maya Nagar	0.22	1.45	1.67	1.52	0.15
1211 Pacho	Shikandara Rao	Maha Maya Nagar	1.28	4.68	5.96	4.17	1.79
1212 Pipal gawan	Shikandara Rao	Maha Maya Nagar	0.47	6.25	6.72	6.35	0.37
1213 Sujavalpur	Shikandara Rao	Maha Maya Nagar	2.78	7.79	10.57	9.26	1.31
1214 Tikari Kala	Shikandara Rao	Maha Maya Nagar	0.60	7.84	8.44	6.91	1.53
1215 Varatarkhas	Shikandara Rao	Maha Maya Nagar	0.11	2.75	2.86	2.36	0.50
1216 Wasidpur	Shikandara Rao	Maha Maya Nagar	0.44	4.91	5.35	4.75	0.60
1217 Amhera	Bevar	Mainpuri	0.18	2.29	2.47	2.00	0.47
1218 Aragsarai	Bevar	Mainpuri	0.37	9.90	10.27	9.07	1.20
1219 Bagpur	Bevar	Mainpuri	1.21	3.39	4.60	4.07	0.53
1220 Barauli 1221 Boibara	Bevar	Mainpuri	0.25	3.90	4.15	2.66	1.49
1221 Bajhera	Bevar	Mainpuri	1.12	9.59	10.71	9.15 7.74	1.56
1222 Beverdehat	Bevar	Mainpuri	1.60	8.10	9.70	7.74	1.96

1223 Bhaisroli	Bevar	Mainpuri	0.80	7.16	7.96	6.94	1.02
1224 Gangarvala	Bevar	Mainpuri	0.23	3.15	3.38	2.51	0.87
1225 Gariachinkora	Bevar	Mainpuri	4.07	4.78	8.85	6.08	2.77
1226 Jasmai	Bevar	Mainpuri	1.50	2.51	4.01	2.53	1.48
1227 Jot	Bevar	Mainpuri	3.61	5.65	9.26	5.57	3.69
1228 Madhukarpur	Bevar	Mainpuri	0.64	4.40	5.04	4.52	0.52
1229 Mallamai	Bevar	Mainpuri	1.42	6.10	7.52	5.90	1.62
1230 Murai	Bevar	Mainpuri	0.38	4.70	5.08	3.80	1.28
1231 Nunari	Bevar	Mainpuri	0.20	4.13	4.33	3.62	0.71
1232 Paraukha	Bevar	Mainpuri	1.52	11.24	12.76	10.48	2.28
1233 Pertapur	Bevar	Mainpuri	0.55	3.52	4.07	3.22	0.85
1234 Rumpura	Bevar	Mainpuri	0.37	0.00	0.37	0.00	0.37
1235 Sakatbevar	Bevar	Mainpuri	0.84	4.46	5.30	4.17	1.13
1236 Tigwan	Bevar	Mainpuri	0.22	6.67	6.89	5.71	1.18
1237 Todarpur	Bevar	Mainpuri	0.62	4.38	5.00	3.45	1.55
1238 Dharmgadpur	Mainpuri	Mainpuri	2.36	4.86	7.22	6.23	0.99
1239 Kakan	Mainpuri	Mainpuri	0.55	5.88	6.43	5.31	1.12
1240 Ravibhanpur	Mainpuri	Mainpuri	2.53	10.71	13.24	10.73	2.51
1241 Sikandarpur	Mainpuri	Mainpuri	0.99	5.64	6.63	5.19	1.44
1242 Baghi	Narainpur	Mirzapur	0.57	3.65	4.22	2.67	1.55
1243 Bharehta	Narainpur	Mirzapur	1.31	7.71	9.02	4.48	4.54
1244 Bhawanipur	Narainpur	Mirzapur	0.66	3.26	3.92	2.87	1.05
1245 Dixitpur	Narainpur	Mirzapur	0.45	6.14	6.59	4.02	2.57
1246 Gangpur	Narainpur	Mirzapur	0.49	6.61	7.10	5.76	1.34
1247 Kailhut	Narainpur	Mirzapur	0.11	5.14	5.25	4.56	0.69
1248 Kolinddog	Narainpur	Mirzapur	0.42	2.35	2.77	2.30	0.47
1249 Pachewra	Narainpur	Mirzapur	0.27	10.45	10.72	7.82	2.90
1250 Samaspur	Narainpur	Mirzapur	1.19	6.79	7.98	7.48	0.50
1251 Shivpur	Narainpur	Mirzapur	0.72	4.25	4.97	2.16	2.81
1252 Shukulpur	Narainpur	Mirzapur	0.58	3.79	4.37	3.05	1.32
1253 Sikia	Narainpur	Mirzapur	7.60	1.98	9.58	1.99	7.59
1254 Zalalpurmaphi	Narainpur	Mirzapur	1.54	8.78	10.32	8.32	2.00
1255 Basaridubeypur	Pahadi	Mirzapur	0.38	3.14	3.52	2.32	1.20
1256 Dariram	Pahadi	Mirzapur	2.33	7.71	10.04	8.54	1.50
1257 Dati	Pahadi	Mirzapur	0.43	6.97	7.40	6.21	1.19
1258 Hinauti	Pahadi	Mirzapur	1.07	4.41	5.48	4.57	0.91
1259 Jausara	Pahadi	Mirzapur	0.33	2.08	2.41	1.61	0.80
1260 Padadi	Pahadi	Mirzapur	1.25	8.05	9.30	6.30	3.00
1261 Sagarsamar	Pahadi	Mirzapur	0.64	3.52	4.16	3.25	0.91
1262 Ataraulikhurd	Rajgarh	Mirzapur	1.37	5.33	6.70	3.94	2.76
1263 Badgaon	Rajgarh	Mirzapur	0.95	2.55	3.50	1.93	1.57
1264 Ban imiliya	Rajgarh	Mirzapur	1.68	4.46	6.14	3.45	2.69
1265 Baradih	Rajgarh	Mirzapur	1.18	2.70	3.88	1.58	2.30
1266 Bhedi	Rajgarh	Mirzapur	0.65	1.93	2.58	1.45	1.13
1267 Chaukhara	Rajgarh	Mirzapur	0.00	0.00	0.00	0.00	0.00
1268 Dadara	Rajgarh	Mirzapur	0.51	4.59	5.10	4.87	0.23
1269 Darban	Rajgarh	Mirzapur	1.80	2.23	4.03	2.59	1.44
1270 Dhaunha	Rajgarh	Mirzapur	0.00	0.00	0.00	0.00	0.00
1271 Jangal mahal	Rajgarh	Mirzapur	1.68	8.25	9.93	8.50	1.43
1272 Khutahan	Rajgarh	Mirzapur	0.39	1.89	2.28	1.94	0.34
1273 Kudi	Rajgarh	Mirzapur	1.43	3.79	5.22	3.62	1.60
1274 Patihata	Rajgarh	Mirzapur	1.73	7.79	9.52	7.92	1.60
1275 Rajgarh	Rajgarh	Mirzapur	1.35	6.11	7.46	5.59	1.87
1276 Sonpur	Rajgarh	Mirzapur	1.72	2.44	4.16	2.75	1.41
1277 Tedua kala	Rajgarh	Mirzapur	4.36	2.60	6.96	6.74	0.22
1278 Bidapur	Seekhad	Mirzapur	0.00	0.00	0.00	0.00	0.00

1279 Domanpur	Seekhad	Mirzapur	1.51	3.77	5.28	4.38	0.90
1280 Ghanuta	Seekhad	Mirzapur	3.83	6.70	10.53	5.86	4.67
1281 Kela Bela	Seekhad	Mirzapur	0.58	2.72	3.30	2.54	0.76
1282 Khanpur	Seekhad	Mirzapur	0.32	2.54	2.86	2.37	0.49
1283 Khera	Seekhad	Mirzapur	1.24	5.58	6.82	5.35	1.47
1284 Lalpur	Seekhad	Mirzapur	1.41	1.61	3.02	1.92	1.10
1285 Magaraha	Seekhad	Mirzapur	1.00	0.00	1.00	0.00	1.00
1286 Sonvarsa	Seekhad	Mirzapur	0.10	2.23	2.33	1.51	0.82
1287 Sursi	Seekhad	Mirzapur	0.57	3.87	4.44	4.26	0.18
1288 Votala	Seekhad	Mirzapur	1.24	2.86	4.10	3.03	1.07
1289 Atariya	Bhagatpur Tanda	Moradabad	0.39	1.39	1.78	1.13	0.65
1290 Bahorankala	Bhagatpur Tanda	Moradabad	0.26	1.24	1.50	1.32	0.18
1291 Bhagatpur	Bhagatpur Tanda	Moradabad	0.46	3.71	4.17	3.94	0.23
1292 Bhurahanpur	Bhagatpur Tanda	Moradabad	0.50	3.89	4.39	4.34	0.05
1293 Hamirpur	Bhagatpur Tanda	Moradabad	0.33	3.51	3.84	3.49	0.35
1294 Kaurbaku	Bhagatpur Tanda	Moradabad	0.42	3.31	3.73	3.47	0.26
1295 Kukurjhundi	Bhagatpur Tanda	Moradabad	0.46	2.58	3.04	2.79	0.25
1296 Lalpur Bardi	Bhagatpur Tanda	Moradabad	0.40	2.50	3.49	2.90	0.23
1297 Niwadkhas	- ·	Moradabad	0.83	2.04 1.80	2.71	2.90	0.09
	Bhagatpur Tanda		0.73			2.70	
1298 Padiyanagla	Bhagatpur Tanda	Moradabad		2.31	3.04		0.60
1299 Raninagar	Bhagatpur Tanda	Moradabad	0.27	3.10	3.37	2.91	0.46
1300 Sikampur Pandey	Bhagatpur Tanda	Moradabad	0.32	2.39	2.71	2.39	0.32
1301 Sirsawan Gawn	Bhagatpur Tanda	Moradabad	0.66	1.99	2.65	2.55	0.10
1302 Udmavala	Bhagatpur Tanda	Moradabad	0.28	1.75	2.03	1.57	0.46
1303 Virpurfatheulla	Bhagatpur Tanda	Moradabad	0.39	1.67	2.06	2.01	0.05
1304 yadiya Nagla	Bhagatpur Tanda	Moradabad	0.73	2.31	3.04	2.44	0.60
1305 Kuramirpur	Chhajlait	Moradabad	0.97	5.61	6.58	4.12	2.46
1306 Salempur	Chhajlait	Moradabad	2.37	7.45	9.82	8.21	1.61
1307 Akbar pur Chedari	Chhajlat	Moradabad	0.70	4.35	5.05	4.13	0.92
1308 Barkheda	Chhajlat	Moradabad	0.60	3.70	4.30	4.06	0.24
1309 Budameerpur	Chhajlat	Moradabad	0.00	0.00	0.00	0.00	0.00
1310 Fatehpur vishnoi	Chhajlat	Moradabad	1.60	6.55	8.15	7.45	0.70
1311 Kuramirpur	Chhajlat	Moradabad	0.97	5.61	6.58	4.12	2.46
1312 Kurikhana	Chhajlat	Moradabad	2.92	7.12	10.04	9.58	0.46
1313 Salempur	Chhajlat	Moradabad	2.37	7.45	9.82	8.21	1.61
1314 Akkaillari	Mundapande	Moradabad	1.83	10.31	12.14	12.03	0.11
1315 Bhakarakash	Mundapande	Moradabad	0.68	5.82	6.50	5.98	0.52
1316 Birpur Bairyar	Mundapande	Moradabad	1.53	8.74	10.27	10.10	0.17
1317 Dalapatpur	Mundapande	Moradabad	3.72	23.63	27.35	22.76	4.59
1318 Daulari	Mundapande	Moradabad	1.45	6.39	7.84	6.74	1.10
1319 Daulatpur	Mundapande	Moradabad	1.25	3.56	4.81	4.35	0.46
1320 Dhaturamega	Mundapande	Moradabad	0.96	6.57	7.53	6.99	0.54
1321 GaneshGhat	Mundapande	Moradabad	0.55	4.10	4.65	4.65	0.00
1322 Macharia	Mundapande	Moradabad	0.46	4.88	5.34	3.94	1.40
1323 Mathpur	Mundapande	Moradabad	3.40	5.94	9.34	7.67	1.67
1324 Mo.Mulukpur	Mundapande	Moradabad	1.06	2.80	3.86	3.34	0.52
1325 Murapande	Mundapande	Moradabad	1.01	9.50	10.51	10.04	0.47
1326 Sihorabaje	Mundapande	Moradabad	1.08	4.08	5.16	4.67	0.49
1327 Virpurthan	Mundapande	Moradabad	1.41	4.08	5.59	4.07 5.14	0.45
1328 Achauli	Pawasa	Moradabad	0.98	4.18 3.08	4.06	3.67	0.45
1329 AlipurBhurug	Pawasa Pawasa	Moradabad	0.98	3.08 2.47	4.00 3.28	2.78	0.59
1330 Atrasi		Moradabad		2.47 3.31	3.20 4.40	2.78 4.16	0.50
	Pawasa		1.09				
1331 Bhawanipur	Pawasa	Moradabad	0.35	2.48	2.83	2.60	0.23
1332 Chchera	Pawasa	Moradabad	0.58	1.63	2.21	1.75	0.46
1333 Datavali	Pawasa	Moradabad	0.35	2.20	2.55	2.29	0.26
1334 Dhuraitha	Pawasa	Moradabad	0.74	2.95	3.69	3.66	0.03

1335 Esapur Musapur	Pawasa	Moradabad	0.10	4.16	4.26	4.14	0.12
1336 Govindpur	Pawasa	Moradabad	0.50	4.54	5.04	4.53	0.51
1337 Hasanpur Munjehta	Pawasa	Moradabad	0.84	3.17	4.01	3.04	0.97
1338 Havatpur	Pawasa	Moradabad	0.53	2.40	2.93	2.80	0.13
1339 Kisauli	Pawasa	Moradabad	0.85	4.96	5.81	5.68	0.13
1340 Laharaknagar	Pawasa	Moradabad	0.98	2.81	3.79	3.42	0.37
1341 Mo. Pur Vavaee	Pawasa	Moradabad	0.45	4.93	5.38	5.26	0.12
1342 Nuryasarai	Pawasa	Moradabad	1.17	3.72	4.89	2.91	1.98
1343 Pawasa	Pawasa	Moradabad	1.83	3.24	5.07	3.75	1.32
	Pawasa			1.67		1.92	0.16
1344 Rasoolpur Dhatra		Moradabad	0.41		2.08		
1345 Rudayan	Pawasa	Moradabad	0.07	3.82	3.89	3.65	0.24
1346 Saifkhasrai	Pawasa	Moradabad	2.16	4.74	6.90	6.02	0.88
1347 Saijana	Pawasa	Moradabad	0.16	1.77	1.93	1.85	0.08
1348 Saudhan	Pawasa	Moradabad	1.20	6.01	7.21	6.05	1.16
1349 Sher Khan Sarai	Pawasa	Moradabad	2.16	2.83	4.99	4.08	0.91
1350 Sikandar pur sarai	Pawasa	Moradabad	0.24	2.87	3.11	2.74	0.37
1351 Vasla	Pawasa	Moradabad	0.73	3.12	3.85	2.42	1.43
1352 Visauli	Pawasa	Moradabad	0.84	4.96	5.80	5.67	0.13
1353 Akatyarpur	Sambhal	Moradabad	0.72	2.40	3.12	2.96	0.16
1354 Baripurmajhora	Sambhal	Moradabad	0.66	2.11	2.77	2.73	0.04
1355 Bhartal Sirsi	Sambhal	Moradabad	0.80	3.52	4.32	4.28	0.04
1356 Bhartalmadapur	Sambhal	Moradabad	0.83	2.82	3.65	3.63	0.02
1357 Fatehullaganj	Sambhal	Moradabad	0.33	2.34	2.67	2.14	0.53
1358 Firojpur				2.34 1.54	2.54	2.14	0.33
	Sambhal	Moradabad	1.00				
1359 Haratalyadapur	Sambhal	Moradabad	0.82	2.82	3.64	3.63	0.01
1360 Hujaratnagar	Sambhal	Moradabad	1.50	6.78	8.28	8.09	0.19
1361 Kamalpur	Sambhal	Moradabad	0.67	1.94	2.61	2.34	0.27
1362 Khagupur	Sambhal	Moradabad	0.96	2.33	3.29	3.24	0.05
1363 Lodhisarai	Sambhal	Moradabad	0.74	1.74	2.48	2.13	0.35
1364 Mandali Samaspur	Sambhal	Moradabad	0.69	3.13	3.82	3.80	0.02
1365 Manni Khera	Sambhal	Moradabad	0.62	2.02	2.64	2.62	0.02
1366 Mohammadpurmalani	Sambhal	Moradabad	0.65	1.91	2.56	2.18	0.38
1367 Mukararpur	Sambhal	Moradabad	0.80	2.19	2.99	2.51	0.48
1368 Rahtol	Sambhal	Moradabad	0.70	2.66	3.36	3.00	0.36
1369 Rampur Alias Yarpur	Sambhal	Moradabad	0.26	1.12	1.38	1.30	0.08
1370 Ruknuuddinpur	Sambhal	Moradabad	0.78	3.08	3.86	3.37	0.49
1371 Salarpur Kala	Sambhal	Moradabad	0.78	2.85	3.63	2.48	1.15
1372 Sisota	Sambhal	Moradabad	0.79	2.89	3.68	3.56	0.12
1373 Sithauli	Sambhal	Moradabad	0.75	2.00	2.79	2.45	0.34
1374 Turtipur	Sambhal	Moradabad	0.39	2.63	3.02	2.97	0.05
-	Sambhal	Moradabad	0.39	3.08	3.86	3.37	0.03
1375 Vazidpur sarai							
1376 Bhagatpur	Tanda	Moradabad	0.46	3.71	4.17	3.94	0.23
1377 Kukurbhundi	Tanda	Moradabad	0.46	2.58	3.04	2.80	0.24
1378 AlipurBhurug	Budana	Muzafaranagar	1.35	8.90	10.25	9.34	0.91
1379 Gadi Nawabad	Budana	Muzafaranagar	0.02	4.99	5.01	3.59	1.42
1380 Kuralasi	Budana	Muzafaranagar	1.02	2.56	3.58	3.22	0.36
1381 Mohd.Purram Singh	Budana	Muzafaranagar	1.14	2.84	3.98	2.86	1.12
1382 Parsauli	Budana	Muzafaranagar	0.15	4.77	4.92	4.29	0.63
1383 Rasoolpur Dandi	Budana	Muzafaranagar	0.85	2.47	3.32	2.98	0.34
1384 Shah Dabbar	Budana	Muzafaranagar	1.13	1.89	3.02	2.75	0.27
1385 Shikarpur	Budana	Muzafaranagar	0.80	2.61	3.41	3.37	0.04
1386 Baradunwa	Amaria	Pilibhit	0.84	0.00	0.84	0.00	0.84
1387 Barat Boss	Amaria	Pilibhit	0.24	3.82	4.06	3.50	0.56
1388 Bhauni	Amaria	Pilibhit	0.69	2.17	2.86	2.36	0.50
1389 Dhundhari	Amaria	Pilibhit	0.00	4.72	5.49	4.84	0.65
1390 Githania	Amaria	Pilibhit	0.92	5.12	6.04	5.75	0.29
	Anana		0.92	0.12	0.04	5.15	0.29

1391 Jitnia	Amaria	Pilibhit	0.91	5.11	6.02	5.74	0.28
1392 Khairi	Amaria	Pilibhit	0.21	2.99	3.20	3.14	0.06
1393 Khamriya Dalallan	Amaria	Pilibhit	0.30	6.04	6.34	4.52	1.82
1394 Madhopur	Amaria	Pilibhit	3.32	1.28	4.60	1.43	3.17
1395 Muda	Amaria	Pilibhit	0.55	3.37	3.92	3.27	0.65
1396 Mugala Khera	Amaria	Pilibhit	0.52	2.94	3.46	3.07	0.39
1397 Sahgawan Nagria	Amaria	Pilibhit	0.01	3.20	3.21	3.01	0.20
1398 Shahbajzpur	Amaria	Pilibhit	1.39	2.29	3.68	2.30	1.38
1399 Shahgana	Amaria	Pilibhit	0.01	3.20	3.21	3.01	0.20
1400 Sherpur Kala	Amaria	Pilibhit	3.78	15.62	19.40	16.79	2.61
1401 Sukatiya	Amaria	Pilibhit	0.46	1.54	2.00	1.64	0.36
1402 Sunara	Amaria	Pilibhit	1.12	4.15	5.27	4.25	1.02
1403 Udaipur	Amaria	Pilibhit	1.16	5.60	6.76	5.50	1.26
1404 Barat	Bose	Pilibhit	2.45	3.82	6.27	3.50	2.77
1405 Barahi	Pooranpur	Pilibhit	0.43	1.61	2.04	1.65	0.39
1406 Chandia Hazara	Pooranpur	Pilibhit	1.23	8.80	10.03	6.81	3.22
1400 Chandia Hazara 1407 Dilawarpur	•	Pilibhit	1.23	7.85	9.46	5.11	4.35
•	Pooranpur		2.60	3.32	9.40 5.92	3.74	4.35 2.18
1408 Gabhia Sahrai	Pooranpur	Pilibhit					
1409 Gopalpur	Pooranpur	Pilibhit	0.76	2.69	3.45	2.91	0.54
1410 Jadopur	Pooranpur	Pilibhit	1.22	3.40	4.62	3.34	1.28
1411 Maharajpur	Pooranpur	Pilibhit	0.75	1.77	2.52	1.51	1.01
1412 Muzaffar nagar	Pooranpur	Pilibhit	1.03	3.20	4.23	2.69	1.54
1413 Narayanpur bujurg	Pooranpur	Pilibhit	0.13	1.61	1.74	1.28	0.46
1414 Nauzrata nakataha	Pooranpur	Pilibhit	1.08	3.95	5.03	3.18	1.85
1415 Pipria Dulai	Pooranpur	Pilibhit	1.57	4.81	6.38	4.59	1.79
1416 Purainata Maharajpur	Pooranpur	Pilibhit	1.48	8.45	9.93	8.42	1.51
1417 Sabalpur	Pooranpur	Pilibhit	2.12	2.62	4.74	3.86	0.88
1418 Sabalpur khas	Pooranpur	Pilibhit	2.12	2.62	4.74	3.86	0.88
1419 Shahbajpur	Pooranpur	Pilibhit	1.38	2.29	3.67	2.30	1.37
1420 Sherpur	Pooranpur	Pilibhit	3.78	15.62	19.40	16.79	2.61
1421 Sherpur Makrand	Pooranpur	Pilibhit	0.90	2.55	3.45	2.60	0.85
1422 Simrata Ghughpai	Pooranpur	Pilibhit	1.13	4.14	5.27	4.25	1.02
1423 Sirsa	Pooranpur	Pilibhit	1.35	3.46	4.81	3.88	0.93
1424 Tadagulabrai	Pooranpur	Pilibhit	0.67	2.43	3.10	2.36	0.74
1425 Tandola	Pooranpur	Pilibhit	0.53	1.73	2.26	1.72	0.54
1426 Amari Bhujurg	Bihar	Pratapgarh	1.58	2.76	4.34	3.52	0.82
1427 Baroo	Bihar	Pratapgarh	0.65	0.00	0.65	0.00	0.65
1428 Bedhangopalpur	Bihar	Pratapgarh	0.00	0.00	0.00	0.00	0.00
1429 Bikra	Bihar	Pratapgarh	1.45	2.90	4.35	3.35	1.00
1430 Chakved	Bihar	Pratapgarh	2.60	4.26	6.86	5.96	0.90
1431 Dedarpatti	Bihar	Pratapgarh	2.49	7.31	9.80	7.34	2.46
1432 Kanupur	Bihar	Pratapgarh	1.21	7.38	8.59	6.84	1.75
1433 Khatghara	Bihar	Pratapgarh	0.91	3.76	4.67	3.99	0.68
1434 Kotahin	Bihar	Pratapgarh	3.55	4.25	7.80	5.76	2.04
1435 Phoolpur Rama	Bihar	Pratapgarh	0.00	0.00	0.00	0.00	0.00
1436 Puwasi	Bihar	Pratapgarh	0.77	3.35	4.12	0.52	3.60
1437 Ramdas Patti	Bihar	Pratapgarh	0.55	3.53	4.08	3.29	0.79
1438 Sabalgarh	Bihar	Pratapgarh	0.00	0.00	0.00	0.00	0.00
1439 Sarai Indrawat	Bihar	Pratapgarh	1.70	4.92	6.62	5.47	1.15
1440 Shakardah	Bihar	Pratapgarh	0.72	13.35	14.07	10.89	3.18
	Bihar		0.72	3.56	4.46	3.06	3.18 1.40
1441 Silavarpur		Pratapgarh Bratapgarh	0.90 1.53	3.50 6.83	4.46 8.36	3.06 6.18	1.40 2.18
1442 Siya 1442 UmoriKotilo	Bihar Bibar	Pratapgarh					
1443 UmariKotila	Bihar	Pratapgarh	0.65	4.37 5.65	5.02	4.28	0.74
1444 Varna	Bihar	Pratapgarh	2.63	5.65	8.28	5.08	3.20
1445 Vedhan Gopalpur	Bihar	Pratapgarh	1.52	4.20	5.72	4.68	1.04
1446 Amarpur Vari	Gaura	Pratapgarh	1.32	4.29	5.61	4.41	1.20

1447 Bhirnarainpur	Gaura	Pratapgarh	1.89	3.31	5.20	3.08	2.12
1448 Dhanua	Gaura	Pratapgarh	3.37	3.02	6.39	5.32	1.07
1449 Kalimuradpur	Gaura	Pratapgarh	0.74	6.26	7.00	5.66	1.34
1450 Kanvera	Gaura	Pratapgarh	1.42	2.77	4.19	3.40	0.79
1451 Rahtehua	Gaura	Pratapgarh	1.65	6.53	8.18	5.02	3.16
1452 Sandilla	Gaura	Pratapgarh	1.50	6.85	8.35	6.43	1.92
1453 Shahpur	Gaura	Pratapgarh	3.08	6.75	9.83	7.88	1.95
1454 Sujhah	Gaura	Pratapgarh	1.03	3.21	4.24	3.58	0.66
1455 Sultanpur	Gaura	Pratapgarh	1.80	5.60	7.40	5.76	1.64
1456 Karka	Gaura	Pratapgarh	0.66	3.83	4.49	2.79	1.70
1457 Mahthore	Gaura	Pratapgarh	0.26	1.88	2.14	1.53	0.61
1458 Muar Adharganj	Gaura	Pratapgarh	1.56	8.63	10.19	8.16	2.03
1459 Nodera	Gaura	Pratapgarh	3.09	10.59	13.68	12.42	1.26
1460 Pathatia	Gaura	Pratapgarh	3.19	6.06	9.25	7.51	1.74
1461 Purekhara Rai	Gaura	Pratapgarh	1.41	3.30	4.71	3.99	0.72
1462 Sukhamishrapur	Gaura	Pratapgarh	1.17	7.31	8.48	6.93	1.55
1463 Raghunathpur	Hapur	Pratapgarh	0.28	4.57	4.85	4.52	0.33
1464 Ahamadabad	Saidnagar	Rampur	0.00	3.06	3.06	2.62	0.44
1465 Baijani	Saidnagar	Rampur	0.10	3.99	4.09	3.92	0.17
1466 Chhurakjundi	Saidnagar	Rampur	2.10	4.04	6.14	0.00	6.14
1467 Dalilnagar	Saidnagar	Rampur	0.10	2.01	2.11	1.77	0.34
1468 Hospurnagdi	Saidnagar	Rampur	2.03	3.95	5.98	5.78	0.20
1469 Jagatpur	Saidnagar	Rampur	0.39	3.04	3.43	2.86	0.57
1470 Khijarpur	Saidnagar	Rampur	1.24	2.55	3.79	3.30	0.49
1471 Kiudpur	Saidnagar	Rampur	1.24	2.55	3.79	3.31	0.48
1472 Mursena	Saidnagar	Rampur	1.11	4.06	5.17	4.12	1.05
1473 Nagaliakasganj	Saidnagar	Rampur	0.00	2.82	2.82	1.55	1.03
1474 Nagila	Saidnagar	Rampur	0.00	2.82	2.83	1.55	1.27
1475 Naseemganj	Saidnagar	Rampur	2.12	3.82	2.03 5.94	5.67	0.27
1476 Nawabganj	Saidnagar		0.11	1.97	2.08	1.85	0.27
÷ .	-	Rampur	0.11	3.42	3.82	3.65	0.23
1477 Pranpur 1478 Ranuanagla	Saidnagar	Rampur	0.40	3.42 4.17	3.82 4.19	3.80	0.17
÷	Saidnagar	Rampur	1.51	4.17	6.02	5.45	0.59
1479 Saidnagar 1480 Sarkadi	Saidnagar	Rampur	0.30		1.38	5.45 1.19	
	Saidnagar	Rampur	0.30	1.08 1.72	2.57	1.19	0.19 1.13
1481 Surajpur	Saidnagar	Rampur Sont Kohir pagar	0.85		2.57	2.95	
1482 Aatakalan	Bhagauli	Sant Kabir nagar Sant Kabir nagar		3.00 12.22		2.95 9.72	0.18
1483 Baghnagar	Bhagauli	0	1.83		14.05		4.33
1484 Pacheti	Bhagauli	Sant Kabir nagar	0.34	1.21	1.55	1.16	0.39
1485 Rashara	Bhagauli	Sant Kabir nagar	0.45	2.68	3.13	2.79	0.34
1486 Samda	Bhagauli	Sant Kabir nagar	0.07	1.95	2.02	1.51	0.51
1487 Udsara	Bhagauli	Sant Kabir nagar	0.71	3.17	3.88	3.36	0.52
1488 Bhabhauri	Digh	Sant Kabir nagar	1.18	2.75	3.93	2.87	1.06
1489 Bhapura	Digh	Sant Kabir nagar	0.00	0.00	0.00	0.00	0.00
1490 Chechua	Digh	Sant Kabir nagar	1.46	1.69	3.15	2.94	0.21
1491 Ithara	Digh	Sant Kabir nagar	0.00	0.00	0.00	0.00	0.00
1492 Kachchanpur	Digh	Sant Kabir nagar	0.56	3.83	4.39	3.95	0.44
1493 Kurikhurd	Digh	Sant Kabir nagar	0.00	0.00	0.00	0.00	0.00
1494 Navdhan	Digh	Sant Kabir nagar	1.19	3.66	4.85	2.67	2.18
1495 Norpar	Digh	Sant Kabir nagar	0.41	0.00	0.41	0.00	0.41
1496 Betora	Haser Bhazar	Sant Kabir nagar	0.07	3.82	3.89	3.64	0.25
1497 Bandupur	Nathnagar	Sant Kabir nagar	0.68	2.42	3.10	2.33	0.77
1498 Bhagwanpur Purvi	Nathnagar	Sant Kabir nagar	0.18	1.16	1.34	1.30	0.04
1499 Gaighat	Nathnagar	Sant Kabir nagar	2.15	2.52	4.67	4.42	0.25
1500 Gaunora	Nathnagar	Sant Kabir nagar	0.18	1.32	1.50	1.42	0.08
1501 Jalimpur	Nathnagar	Sant Kabir nagar	0.00	0.00	0.00	0.00	0.00
1502 Karsar	Nathnagar	Sant Kabir nagar	0.01	2.73	2.74	1.97	0.77

1503 Lakhnohar	Nathnagar	Sant Kabir nagar	0.27	2.03	2.30	2.16	0.14
1504 Molanapur	Nathnagar	Sant Kabir nagar	0.01	1.60	1.61	1.60	0.01
1505 Natwa	Nathnagar	Sant Kabir nagar	0.46	1.98	2.44	2.33	0.11
1506 Rewata	Nathnagar	Sant Kabir nagar	0.72	1.35	2.07	2.04	0.03
1507 Taryapar	Nathnagar	Sant Kabir nagar	0.49	2.42	2.91	2.84	0.07
1508 Aurai	Aurai	Sant Ravidas nagar	5.08	3.99	9.07	7.32	1.75
1509 Babusarai	Aurai	Sant Ravidas nagar	0.92	4.65	5.57	4.95	0.62
1510 Bairakhas	Aurai	Sant Ravidas nagar	0.97	3.73	4.70	4.40	0.30
1511 Banauli	Aurai	Sant Ravidas nagar	0.52	1.14	1.66	1.19	0.47
1512 Barigaun	Aurai	Sant Ravidas nagar	1.62	2.40	4.02	3.59	0.43
1513 Basantapur	Aurai	Sant Ravidas nagar	2.52	3.57	6.09	6.07	0.02
1514 Bhaktapur	Aurai	Sant Ravidas nagar	1.67	2.29	3.96	1.60	2.36
1515 Bharatpur	Aurai	Sant Ravidas nagar	0.39	2.27	2.66	2.47	0.19
1516 Dhamahapur	Aurai	Sant Ravidas nagar	0.16	4.16	4.32	3.98	0.34
1517 Ghatampur	Aurai	Sant Ravidas nagar	0.21	2.32	2.53	2.15	0.38
1518 Kaiyarmau	Aurai	Sant Ravidas nagar	2.25	5.31	7.56	6.81	0.75
1519 Katari	Aurai	Sant Ravidas nagar	2.10	3.45	5.55	3.63	1.92
1520 Lasmada	Aurai	Sant Ravidas nagar	0.71	3.46	4.17	4.01	0.16
1521 Madhopur	Aurai	Sant Ravidas nagar	0.82	2.05	2.87	2.63	0.24
1522 Madhorampur	Aurai	Sant Ravidas nagar	0.82	2.00	2.86	2.63	0.23
1523 Mahathuwa	Aurai	Sant Ravidas nagar	1.63	2.60	4.23	2.95	1.28
1524 Newada	Aurai	Sant Ravidas nagar	1.12	4.24	5.36	4.96	0.40
1525 Pipargaon	Aurai	Sant Ravidas nagar	1.04	2.71	3.75	3.09	0.66
1526 Sahasepur	Aurai	Sant Ravidas nagar	0.71	3.46	4.17	4.01	0.16
1527 Saripur	Aurai	Sant Ravidas nagar	1.06	2.97	4.03	3.20	0.83
1528 Sayar	Aurai	Sant Ravidas nagar	0.74	3.79	4.53	3.49	1.04
1529 Siur	Aurai	Sant Ravidas nagar	3.51	3.74	7.25	6.40	0.85
1530 Tiuri	Aurai	Sant Ravidas nagar	0.49	2.50	2.99	2.52	0.05
1531 Trilokpur	Aurai	Sant Ravidas nagar	0.45	2.30	2.39	2.32	0.47
1532 Varigaun	Aurai	Sant Ravidas nagar	1.62	2.40	4.02	3.59	0.20
1533 Varjikala	Aurai	Sant Ravidas nagar	0.09	1.29	1.38	1.35	0.43
1534 Ahamadpur	Bhadohi	Sant Ravidas nagar	0.09	0.00	0.49	0.00	0.03
1535 Amwakhurd	Bhadohi	Sant Ravidas nagar	0.49 3.59	4.61	8.20	0.00 5.60	2.60
1536 Balushasan	Bhadohi	Sant Ravidas nagar	0.58	4.01	4.68	2.40	2.00
1537 Chaubepur	Bhadohi	Sant Ravidas nagar	0.38	3.42	3.86	2.40 3.45	0.41
1538 Chauri	Bhadohi	Sant Ravidas nagar	0.44	4.34	4.73	4.21	0.52
1539 Chaurikhas	Bhadohi	Sant Ravidas nagar	5.85	4.34 5.44	11.29	9.92	1.37
1540 Gangapur	Bhadohi	Sant Ravidas nagar	0.23	2.75	2.98	2.97	0.01
1540 Gangapur 1541 Harichanpur	Bhadohi	Sant Ravidas nagar	0.23	5.33	2.98 5.94	5.68	0.01
1542 Hariyanva	Bhadohi	Sant Ravidas nagar	0.48	8.56	9.04	7.98	1.06
1543 Jadupur	Bhadohi	Sant Ravidas nagar	0.40	5.28	6.21	5.58	0.63
1544 Jheenkhal	Bhadohi	Sant Ravidas nagar	0.93	2.70	3.11	2.60	0.03
1545 Katamansingh	Bhadohi	Sant Ravidas nagar	0.41	3.30	3.43	3.29	0.31
1546 Kukrauri		0	0.13	0.00	0.07	0.00	0.14
	Bhadohi Bhadahi	Sant Ravidas nagar	0.07	0.00 3.07	3.82	0.00 3.65	0.07
1547 Lathiya 1548 Madaraha	Bhadohi Bhadohi	Sant Ravidas nagar Sant Ravidas nagar	0.75	3.07	3.82 3.92	3.05 3.78	0.17
		Sant Ravidas nagar	0.15	3.74	3.92 3.93	3.78 3.49	0.14
1549 Madhopur ampur	Bhadohi	•					
1550 Maiharadop patti	Bhadohi	Sant Ravidas nagar	2.32	4.14	6.46	5.64	0.82
1551 Naudau	Bhadohi	Sant Ravidas nagar	0.35	2.27	2.62	2.29	0.33
1552 Pargaspur	Bhadohi Bhadahi	Sant Ravidas nagar	0.09	5.59	5.68	5.05 7.67	0.63
1553 Rama	Bhadohi Bhadahi	Sant Ravidas nagar	1.02	7.22	8.24	7.67	0.57
1554 Sonbhadra	Bhadohi Bhadahi	Sant Ravidas nagar	0.35	0.00	0.35	0.00	0.35
1555 Surahan	Bhadohi	Sant Ravidas nagar	0.53	5.05	5.58	5.27	0.31
1556 Bankar uparvar	Diha	Sant Ravidas nagar	0.00	0.00	0.00	0.00	0.00
1557 Godhna	Diha Diba	Sant Ravidas nagar	2.53	5.98	8.51	6.30	2.21
1558 Mahuari	Diha	Sant Ravidas nagar	0.88	1.65	2.53	2.10	0.43

1559 Sujatpur	Diha	Sant Ravidas nagar	5.12	0.00	5.12	0.00	5.12
1560 Waripur	Diha	Sant Ravidas nagar	0.00	0.00	0.00	0.00	0.00
1561 Bhanupur	Suriyava	Sant Ravidas nagar	0.00	0.00	0.00	0.00	0.00
1562 Bhikari rampur	Suriyava	Sant Ravidas nagar	0.19	6.84	7.03	5.28	1.75
1563 Bhimsen	Suriyava	Sant Ravidas nagar	0.79	2.35	3.14	2.98	0.16
1564 Chatripur	Suriyava	Sant Ravidas nagar	0.85	0.00	0.85	0.00	0.85
1565 Haripatti	Suriyava	Sant Ravidas nagar	0.09	3.30	3.39	3.16	0.23
1566 Kharagpur	Suriyava	Sant Ravidas nagar	1.29	1.53	2.82	1.79	1.03
1567 Kolhua	Suriyava	Sant Ravidas nagar	0.30	1.29	1.59	1.14	0.45
1568 Laganvari	Suriyava	Sant Ravidas nagar	0.01	0.00	0.01	0.00	0.01
1569 Manupur	Suriyava	Sant Ravidas nagar	1.21	1.72	2.93	2.15	0.78
1570 Manashahpur	Suriyava	Sant Ravidas nagar	1.31	1.50	2.81	2.17	0.64
1571 Mardanshadpur	Suriyava	Sant Ravidas nagar	0.34	3.18	3.52	3.22	0.30
1572 Sarai Ramsah	Suriyava	Sant Ravidas nagar	0.46	1.53	1.99	1.82	0.17
1573 Tulapurbahaduran	Suriyava	Sant Ravidas nagar	1.68	2.63	4.31	3.60	0.71
1574 Akhtmarpur Bathaura	Dadraul	Shahjahanpur	0.00	0.00	0.00	0.00	0.00
1575 Gandhar	Dadraul	Shahjahanpur	0.40	3.01	3.41	3.27	0.14
1576 Ghulamkheda	Dadraul	Shahjahanpur	0.04	1.96	2.00	1.70	0.30
1577 Gulam Khera	Dadraul	Shahjahanpur	7.88	1.96	9.84	1.70	8.14
1578 Kakarghata	Dadraul	Shahjahanpur	0.51	3.26	3.77	3.71	0.06
1579 Kapdw katka	Dadraul	Shahjahanpur	0.08	2.50	2.58	2.52	0.06
1580 Kiutwapur	Dadraul	Shahjahanpur	0.62	2.07	2.69	2.63	0.06
1581 Mahmadpur	Dadraul	Shahjahanpur	1.31	1.94	3.25	2.81	0.44
1582 Maujampur	Dadraul	Shahjahanpur	1.14	4.11	5.25	4.29	0.96
1583 Mudigawan	Dadraul	Shahjahanpur	0.21	2.28	2.49	2.34	0.15
1584 Mutihasa	Dadraul	Shahjahanpur	0.36	1.83	2.19	1.54	0.65
1585 Akbarpur	Ekauna	Shrawasti	0.29	2.29	2.58	2.29	0.29
1586 Bethaura Masreeak	Ekauna	Shrawasti	0.64	4.25	4.89	4.17	0.72
1587 Bhalhaiya Dasodhi	Ekauna	Shrawasti	0.39	2.56	2.95	2.49	0.46
1588 Bituhani	Ekauna	Shrawasti	0.00	0.00	0.00	0.00	0.00
1589 Dakhai	Ekauna	Shrawasti	0.27	2.89	3.16	3.02	0.14
1590 Gopalpur	Ekauna	Shrawasti	0.53	3.18	3.71	3.20	0.51
1591 Khawapokhar	Ekauna	Shrawasti	0.47	1.71	2.18	1.75	0.43
1592 Madara	Ekauna	Shrawasti	0.89	2.82	3.71	3.29	0.42
1593 Puredenamgarh	Ekauna	Shrawasti	0.68	4.87	5.55	4.39	1.16
1594 Rajgarh Gularia	Ekauna	Shrawasti	0.89	3.67	4.56	3.13	1.43
1595 Saverapur 1596 Sonarai	Ekauna	Shrawasti Shrawasti	0.97 0.00	3.81 0.00	4.78 0.00	3.69 0.00	1.09 0.00
	Ekauna	Shrawasti	0.00			0.00	0.00
1597 Asraphnagar 1598 Aggapur	Hariharpurrani	Shrawasti	0.00	0.00 0.00	0.00 0.00	0.00	0.00
1599 Bairihawa	Sirisiya Sirisiya	Shrawasti	0.00	0.00	0.00	0.00	0.00
1600 Bakva	Sirisiya	Shrawasti	0.00	0.00	0.00	0.00	0.00
1601 Bhagwanpur	Sirisiya	Shrawasti	0.00	0.00	0.00	0.00	0.00
1602 Jogin Bharia	Sirisiya	Shrawasti	0.00	0.00	0.00	0.00	0.00
1603 Madargarh	Sirisiya	Shrawasti	0.00	0.00	0.00	0.00	0.00
1604 Marthakala	Sirisiya	Shrawasti	0.00	0.00	0.00	0.00	0.00
1605 Maryaroshangarh	Sirisiya	Shrawasti	0.00	0.00	0.00	0.00	0.00
1606 Parsodna	Sirisiya	Shrawasti	0.00	0.00	0.00	0.00	0.00
1607 Piparhawa zowagaon	Sirisiya	Shrawasti	0.00	0.00	0.00	0.00	0.00
1608 Purewal	Sirisiya	Shrawasti	0.00	0.00	0.00	0.00	0.00
1609 SaMharpurwa	Sirisiya	Shrawasti	0.00	0.00	0.00	0.00	0.00
1610 Shahpur Purerivdin	Sirisiya	Shrawasti	0.00	0.00	0.00	0.00	0.00
1611 Sirsiya	Sirisiya	Shrawasti	0.00	0.00	0.00	0.00	0.00
1612 TalabGhora	Sirisiya	Shrawasti	0.00	0.00	0.00	0.00	0.00
1613 Tendua Ratanpur	Sirisiya	Shrawasti	0.00	0.00	0.00	0.00	0.00
1614 Vishanpurlohari	Sirisiya	Shrawasti	0.00	0.00	0.00	0.00	0.00
		Sinanaoa	0.00	0.00	0.00	0.00	0.00

1615 Gendharia	Vishesvarganj	Behraich	0.00	0.00	0.00	0.00	0.00
1616 Jhuri kuiya	Vishesvarganj	Behraich	0.00	0.00	0.00	0.00	0.00
1617 Kanchhar	Vishesvarganj	Behraich	0.00	0.00	0.00	0.00	0.00
1618 Bhanwar	Bakhani	Sonebhadra	1.44	5.93	7.37	7.36	0.01
1619 Gohana	Bakhani	Sonebhadra	0.22	7.29	7.51	6.52	0.99
1620 Hathiyan	Bakhani	Sonebhadra	0.04	12.39	12.43	11.63	0.80
1621 Shesstola	Bakhani	Sonebhadra	0.04	8.12	8.16	8.13	0.03
1622 Sundari	Bakhani	Sonebhadra	0.61	5.01	5.62	4.38	1.24
1623 Baharadol	Duddhi	Sonebhadra	3.58	7.44	11.02	7.86	3.16
1624 Dumardeeha	Duddhi	Sonebhadra	0.70	9.14	9.84	3.76	6.08
1625 Dumhan	Duddhi	Sonebhadra	0.24	4.80	5.04	4.63	0.41
1626 Hathwani	Duddhi	Sonebhadra	3.78	9.31	13.09	11.50	1.59
1627 Jharokala	Duddhi	Sonebhadra	0.09	9.03	9.12	7.82	1.30
1628 Jorukhad	Duddhi	Sonebhadra	0.42	7.73	8.15	7.79	0.36
1629 Karhia	Duddhi	Sonebhadra	0.59	12.97	13.56	13.51	0.05
1630 Katauli	Duddhi	Sonebhadra	0.05	6.18	6.23	3.76	2.47
1631 Maldeva	Duddhi	Sonebhadra	0.13	5.32	5.45	4.80	0.65
1632 Rajkhad	Duddhi	Sonebhadra	3.58	7.44	11.02	7.86	3.16
1633 Vidar	Duddhi	Sonebhadra	2.81	13.31	16.12	14.07	2.05
1634 Baramarufpur	Dostpur	Sultanpur	1.41	2.56	3.97	2.61	1.36
1635 Gose Singhpur	Dostpur	Sultanpur	2.11	5.68	7.79	6.82	0.97
1636 Kaletha Gosarpur	Dostpur	Sultanpur	0.78	4.56	5.34	5.26	0.08
1637 Katghara Patti	Dostpur	Sultanpur	1.57	2.77	4.34	3.95	0.39
1638 Khalispur Durga	Dostpur	Sultanpur	0.57	2.13	2.70	2.66	0.04
1639 Marathuna	Dostpur	Sultanpur	0.98	2.17	3.15	2.70	0.45
1640 Mustafabad Sariya	Dostpur	Sultanpur	1.58	2.38	3.96	3.52	0.44
1641 Naramghaipur	Dostpur	Sultanpur	1.75	1.38	3.13	2.75	0.38
1642 Rhiakpur	Dostpur	Sultanpur	3.07	2.79	5.86	4.40	1.46
1643 Hamzabad	Margatpur	Sultanpur	0.05	3.06	3.11	2.99	0.12
1644 Kharsarai	Margatpur	Sultanpur	0.49	1.46	1.95	1.81	0.14
1645 Meghan	Margatpur	Sultanpur	0.09	2.01	2.10	1.92	0.18
1646 Motigarpur	Margatpur	Sultanpur	0.98	5.07	6.05	1.33	4.72
1647 Sri Rampur Labhauti	Margatpur	Sultanpur	1.54	1.72	3.26	2.61	0.65
1648 Labha Bankata	Motigharpur	Sultanpur	0.57	1.67	2.24	1.87	0.37
1649 Motigarpur pathkholi	Motigharpur	Sultanpur	0.98	5.06	6.04	1.33	4.71
1650 Bhiki	Musafirkhana	Sultanpur	2.46	4.27	6.73	5.36	1.37
1651 Chandopur	Musafirkhana	Sultanpur	0.66	3.41	4.07	3.23	0.84
1652 Dadara	Musafirkhana	Sultanpur	1.76	9.57	11.33	7.76	3.57
1653 GhajanpurDuhraia	Musafirkhana	Sultanpur	1.59	8.34	9.93	7.83	2.10
1654 Gunnaur	Musafirkhana	Sultanpur	1.58	5.45	7.03	5.60	1.43
1655 Jarwashivpur	Musafirkhana	Sultanpur	0.22	3.57	3.79	2.89	0.90
1656 Kochhit	Musafirkhana	Sultanpur	0.53	6.35	6.88	5.60	1.28
1657 Lohta	Musafirkhana	Sultanpur	0.53	6.35	6.88	5.60	1.28
1658 Madha Bhusunda	Musafirkhana	Sultanpur	1.12	3.50	4.62	3.07	1.55
1659 Maheshpur	Musafirkhana	Sultanpur	0.27	4.62	4.89	3.99	0.90
1660 Palia sariya	Musafirkhana	Sultanpur	0.43	3.00	3.43	2.43	1.00
1661 Pindara	Musafirkhana	Sultanpur	1.30	5.42	6.72	4.66	2.06
1662 Pindara Mahraj	Musafirkhana	Sultanpur	0.69	4.78	5.47	4.56	0.91
1663 Pindara Thakur	Musafirkhana	Sultanpur	0.09	3.20	3.33	2.43	0.91
1664 Puremohamad	Musafirkhana	Sultanpur	0.13	2.78	3.33 3.07	2.43 2.41	0.90
1665 Rasulabad	Musafirkhana	Sultanpur	1.68	2.78 3.54	5.07 5.22	2.41 3.60	1.62
1666 Sadipur	Musafirkhana	Sultanpur	4.90	3.54 4.14	5.22 9.04	3.60 7.80	1.62
1667 Shalpur	Musafirkhana	Sultanpur	4.90 0.88	4.14	9.04 5.70	7.60 4.42	1.24
1668 Surpur	Musafirkhana	Sultanpur	0.88	4.82 5.14	5.70 5.87	4.42 5.31	0.56
	wusallinialia	Sultanpur Total	0.73 1043.25	5.14 4346.78	5.87 5390.03	5.31 4338.00	0.56 1052.03
					2230100		

## Appendix - IV

## (Reference para2.3) page 15

SL. NO.	NAME OF GRAM PANCHAYAT	NAME OF KSHETRA PANCHAYAT	DISTRICT	PERIOD OF INSPECTION	AMOUNT (RS.)
1.	DHADHRA	RAJGARH	MIRZAPUR	2003-4 & 2004-05	39515
2.	KUDI	RAJGARH	MIRZAPUR	2003-04	38527
3.	CHAUKHADA	RAJGARH	MIRZAPUR	2003-04	28300
4.	JANGALMAHAL	RAJGARH	MIRZAPUR	2003-04	21000
5.	SONEPUR	RAJGARH	MIRZAPUR	2003-04 & 2004-05	14150
6.	SAHSEPUR	AURAI	SANTRAVIDAS NAGAR	2003-04 & 2004-05	63339
7.	BABOO SARAI	AURAI	SANTRAVIDAS NAGAR	2003-04 & 2004-05	52535
8.	BHAKTAPUR	AURAI	SANTRAVIDAS NAGAR	2003-04 & 2004-05	39826
9.	TRILOKPUR	AURAI	SANTRAVIDAS NAGAR	2003-04 & 2004-05	36716
10.	SAAYAR	AURAI	SANTRAVIDAS NAGAR	2003-04 & 2004-05	30016
11.	NEVADA	AURAI	SANTRAVIDAS NAGAR	2003-04& 2004-05	26899
12.	SARIPUR	AURAI	SANTRAVIDAS NAGAR	2003-04 & 2004-05	20240
13.	VANAULI	AURAI	SANTRAVIDAS NAGAR	2004-05	18118
14.	LASMADHA	AURAI	SANTRAVIDAS NAGAR	2003-04	13328
15.	KATARI	AURAI	SANTRAVIDAS NAGAR	2003-04 & 2004-05	12039
16.	GHATAMPUR	AURAI	SANTRAVIDAS NAGAR	2003-04 & 2004-05	9832
17	TIOORI	AURAI	SANTRAVIDAS NAGAR	2003-04 & 2004-05	6680
				Total	471060

		(Referenc		<u>ndix V</u> 2. 6) pa		3	(Rs.	in lakh)
Name of ZPs	Amount received from govern- ment	Amount distri- buted	Amour refund govern includi interes Date of depo- sit	ed to ment ng	Bala nce	Amount recover- able including interest	Balance amount including interest not deposited	Remarks
Allaha- bad	247.69	223.49	Aug 84	15.08	9.12	172.60	61.24	The money invested to boost the target of National Saving in the District.
Sant Kabeer Nagar	68.81	68.81		-	-	71.75	25.20	Rs. 2.15 lakh spent as own receipt.
Bareilly	133.98	90.91	July 84 & Feb 92	43.82	-	118.55	10.05	Rs. 10.05 lakh spent on establishme nt.
Rampur	72.06	67.03		5.03	-	-	37.20	Rs. 17.20 lakh earned as interest on depsit was credited into Zila Nidhi and spent as own income.
TOTAL	522.54	450.24		63.93	9.12	362.90	133.69	29.40

## Appendix-VI (Reference Para2.9) page no.20 Non-deduction of Income Tax and not deposit the deducted amount.

					(Rs. in lakh)
S1.	Name of	District	Amount of	Non	Amount deducted
No.	KP/ZP		Payment	deduction of	as Income Tax but
				Income Tax	not deposited .
1	Ekauna	Shravasti	33.26	.74	0
2	Gilaula	Shravasti	48.08	1.08	0
3	Gajaraula	J.P. Nagar	5.27	.12	0
4	Navabganj	Bareilly	6.16	.14	0
5	Jaspura	Banda	0.77	.01	0
6	Kheragarh	Agra	1.38	0	0.03
7	Bikapur	Faizabad	40.37	0	0.91
8	Ghanaura	J.P. Nagar	2.38	0	0.05
9	Pahari	Mirzapur	47.78	0	1.07
10	Dhanpatganj	Sultanpur	61.79	0	1.38
11	Z.P.	Moradabad	20.47	0.46	0
	Moradabad				
		Total	267.71	2.55	3.44

## Appendix-VII List of Incomplete works Reference para 2.10 page no. 21

			Year 2000-01	Amount in Rs.		
Sl.	Sl.of	КР	Name of project	Estimated	Amount	Expended
No.	list			cost	realized	amount
1	1	Jasara	Banda road to Haradi	495000	495000	255768
2	3	Mauaima	Banka Jalalpur to Ghoorghat	168400	168400	120356
3	4	Saidabad	Dharadhan Tanki to Pandit ka Pura Marg	500000	500000	124110
4	6	Handia	Tela road to Mahakhara Marg	378800	378800	240691
			Total	1542200	1542200	740925
			Year 2001-02			
1	8	Jasara	Kuri to Patel Nagar Sampark marg	652900	489675	343702
2	9	Shankargarh	Chandra to Pipraon	75300	753000	629238
3	12	Kaundhiyara	Construction of Pulia on Khulli Beri Nala	72600	544500	544500
4	13	Kaundhiyara	Construction of Pulia on nala in front of Jokanai Degree College	43800	328500	328500
5	14	Kaundhiyara	Sodhiya Gaharwari to Ucer Basti via Mohariya Yadav Basti	345524	259143	259143
6	15	Kaundhiyara	Construction of R.C. Pulia on Padokhada Nala	739985	554913	554913
7	16	Shankargarh	Blasting koop in villege Raniganj Paguvar	245000	183750	183750
8	17	Shankargarh	Koop near the house of Buddhi Lala Kol in Gadha Katara	115000	86250	86250
9	18	Shankargarh	Construction of drinking water koop in villege Sonvarsha	245000	183750	183750
10	19	Chaka	Triveni Haritpatti Yojana 2001-2002	1000000	750000	750000
11	20	Soraon	Nali, Kharanja and toilet in Tehsil Campus	389100	291825	291825
12	21	Jasara	Pratappur via Harijan Basti to Parvezabad near Bahadur's house	991500	743625	743625
13	22	Karchhana	Kachcha-Pakka Nala from Jal nigam to Basariya	930000	697500	697500
14	23	Karchhana	Bhirpur Bhaganpur marg to Khai Mahewa	390000	292500	292500
			Total	6235709	6158931	5889196
			Year 2002-03			
1	21	Mauaima	Shahi marg pakki road in Maudostpur	556000	556000	224808
2	24	Meja	Kalyanpur minor to Radhika's house via Bhagwandin's house	223100	223100	166750
3	30	Bahadurpur	Ramaipur to Dalapur sampark marg	251000	251000	90596
4	36	Koraon	Usari villege to Dilwa	624400	624400	431520
5	46	Uruva	Ramnagar Auta to Sonversa upto Rambali's house	307700	307700	252996
6	47	Kaurihar	Kathgaon Pakki road to canal sampark marg	343000	343000	144478
7	54	Kaurihar	Lucknow Highway to Rasulpur sampark marg	210000	210000	69948
8	60	Mauaima	Nala, Bari nahar to Ramphal ki Inari in Dubahi villege	251000	251000	110098
9	76	Meja	Construction of koop in front of house of Ramlakhan in Salaiya Khurd	191600	191600	85800
10	81	Uruva	Villege Nevrhiya to Jamua	336000	336000	264480
11	82	Uruva	Bigahana Talab works	224000	224000	201840
12	84	Manda	Sardar Patel Vidyalaya Bharari Baraha Kala to Kapoori	281100	281100	83520
13	88	Meja	Villege Pasana main road to Ashok nagar	245900	245900	176320
14	98	Uruva	Ramnagar Bisahijan marg to Nibaiya Talab	154500	154500	87000
15	105	Dhanupur	Khidirpur to Dudhara sampark marg	205600	205600	93728

16	106	Handia	Seva to Sahila sampark marg	274600	274600	137460
17	112	Chaka	Baswar to Bhoruvar sampark marg	110800	110800	101094
18	135	Shankargarh	Lalai Bhelaon road to mandir talab	386100	386100	285360
19	138	Dhanupur	Dhanupur Madhopur sampark marg	137000	137000	89668
20	140	Uruva	Paranipur Bhaipara to Yadav Basti Ganga Ghat	148000	148000	51040
21	142	Dhanupur	Bhopatpur to Bahupur Chaka sampark marg	280400	280400	124178
22	143	Dhanupur	Kangapur to Holapur sampark marg	194700	194700	100688
23	149	Shankargarh	Dhanshyam Tripathi's house to Harijan Basti	738600	738600	274026
24	153	Manda	Dharaon Nara sampark marg	329600	329600	162342
25	158	Chaka	Lavayan Ghat to Shmshan Ghat	129200	129200	73080
26	162	Handia	Sarai Kastooriya sampark marg	190500	190500	176610
27	165	Shankargarh	Pratap pur Chauraha to Pratap pur Ghat	645900	645900	493400
28	172	Shankargarh	Kariya Khurd to Bemari villege sampark marg	256200	256200	194880
29	176	Holagarh	Kalyanpur to Birsingh sampark marg	181000	181000	129746
30	178	Koraon	Main road to Khatik Basti	236000	236000	132240
31	179	Shankargarh	Pashchim Tola Koop Nirman in Mauhariya Kala	278300	278300	165524
32	184	Handia	G.T. road to Upardaha sampark marg	133600	133600	105560
33	185	Meja	Lakhapur Harvari to Pahar sampark marg	256400	256400	60320
34	186	Koraon	Khiri Koharar marg to Meja road upto Bihari Basti Purva Khurd	104600	104600	51040
35	191	Shankargarh	Sonpura to Tikarauhi sampark marg	336800	336800	286520
36	202	Shankargarh	Harijan Basti to Derva villege	697100	697100	453232
37	203	Shankargarh	Lalai Bhelaon road to Raipatana villege	614800	614800	219240
38	210	Manda	Koop nirman in Manda	191600	191600	80760
39	213	Shankargarh	Repairing of koop in Benauri villege	36600	36600	37600
40	220	Holagarh	Nansai to Banwari ka Pura sampark marg	232000	232000	60088
41	224	Shankargarh	Koop nirman in Bhagdeva	191590	191590	104790
42	225	Shankargarh	Sampark marg in front of Ram Lakhan Singh's house in Chaukatha	772400	772400	630244
43	226	Shankargarh	Koop nirman in Late Virendra Singh Patrakar in Basahara Uparhar	211800	211800	208086
			Total	12701090	12701090	7472698
			Year 2003-04			
1	3	Mauaima	Pakki road to Mukimulla's villege sampark marg	974300	974300	123900
2	4	Dhanupur	Mishripur to Baramatpur sampark marg	181000	181000	150104
3	5	Dhanupur	Dhanupur marg to Karari Bhadauli sampark marg	307500	307500	231768
4	6	Dhanupur	Maro Kauri marg to Chakasarang	188000	188000	137228
5	7	Dhanupur	Sirsa Marro road to Kharahara	289000	289000	204160
6	11	Dhanupur	Sadarpur to Kiraon sampark marg	257000	257000	169128
7	15	Soraon	Padiladham to GT road via railway puliya marg	144500	144500	46980
8	16	Soraon	Talab khudai in villege Chandapur (Malaka)	548000	548000	334776
9	17	Soraon	Allahabad-Faizabad marg to Lal Khatoon sampark marg	853000	853000	282760
10	21	Bahadurpur	Remaining work of nala from Banni to Fatooha	368800	368800	150800
11	30	Phoolpur	Hemapur Muslim Basti to Salamapur school	289000	289000	129340
12	31	Phoolpur	Hansrajpur -Chakara chauraha to Alipur up to	233900	233900	111940
			Chhotelal Yadav's house			
13 14	37 47	Pratappur Saidabad	Chnotelal Yadav's house     Barua Ojh to Aran Kala     Haripur to Nibaraha Devidham via Sarai	266000 327000	266000 327000	139780 216920

			Mansoor			
15	51	Saidabad	Soling work in Janaki Mandir campus on Saidabad-Asadhiya road	136700	136700	87000
16	65	Kaurihar	Silt clearing of Gauhaniya talab in Banai Ka Pura	151600	151600	136880
17	66	Kaurihar	Silt clearing of nala from Lehdabara villege to Railway line	205674	205674	64264
18	69	Kaurihar	Silt clearing of Talab in Rahimabad	299000	299000	69484
19	70	Kaurihar	Chilla Munjabta to Ganja sampark marg	225445	225445	152192
20	71	Kaurihar	Manatara canal bridge to Railway line via Baribojh	308000	308000	204340
21	72	Kaurihar	Upto Smt. Sima Devi's house in Asarauli 364400 36 villege		364400	37900
22	73	Kaurihar	Kajiya canal to Sahabpur road	726200	726200	389000
23	77	Baharia	Nala work from Malak Mai Bhaisahai to Parandih via Pratappur	237000	237300	73080
24	89	Baharia	Atanpur Ram Singh Yadav's house to Rajepur	267000	267000	117740
25	92	Handia	Handia-Dhanupur marg to Arai Yadav Basti	404800	404800	105000
26	100	Karchhana	Filling of soil in Balapur Balika Vidyalaya	259600	259600	129920
27	101	Karchhana	Birpur to Bhunda via Khatikan	326100	326100	162400
28	107	Kaundhiyara	Naugavan Khitiriya to Majhigavan canal patti sampark marg	171800	171800	97440
29	108	Kaundhiyara	Karma-Karchhana marg to Sitaram Tivari's Vidyalaya sampark marg	299600	299600	103900
30	109	Kaundhiyara	Dankoo ka Pura to Naugavan sampark marg	233900	233900	95816
31	110	Kaundhiyara	Majhigavan to Gaura Sampark marg	175200	175200	83056
32	112	Kaundhiyara	Talab Safai in Indrajit Patel's house in villege Banpurva	423300	423300	221096
33	113	Kaundhiyara	Samtalikaran in the campus of Prabharaj Inter 249500 249500			194880
34	114	Kaundhiyara	marg			358328
35	115	Jasara	Ghoorpur-Karma marg to Prabharaj Inter College	239900	239900	194880
36	118	Jasara	Samtalikaran of field of Gandhi Shantiniketan Degree College Gauhaniya	535100	535100	389760
37	119	Jasara	Atarsuiya Mauja Bhadilwa to Chamu	243400	243400	165648
38	120	Jasara	Ghoorpur-Pratappur marg to Manakvar sampark marg	109700	109700	66526
39	121	Jasara	Tikari Kanjasa (Kanti) sampark marg	61300	61300	32480
40	123	Jasara	Budavan Dera to Dental College sampart marg at Allahabad-Rewa marg	275700	275700	227360
41	126	Shankargarh	Repairing of koop and construction of Nali in Domahar Bhelaon	282900	282900	160530
42	127	Shankargarh	Filling of soil and construction of koop in J.B.V. Baghla	322200	322200	97440
43	131	Shankargarh	Blasting koop in villege Tendua	254200	254200	194048
44	138	Shankargarh	Ramapar to Fariha Gosai Pahari Khurd sampark marg	995600	995600	439480
45	139	Shankargarh	Lalai sadak to Bindo Devi Pradhan	255400	255400	129920
46 47	140 141	Shankargarh Shankargarh	Allahabad-Rewa road to Bansi villege Majhiyari Lakosha to Kohariya minor canal patti	249400 159400	249400 159400	129698 97440
48	143	Shankargarh	Damodar Nala work in Korari Part-2	875400	875400	42240
40	145	Shankargarh	Talab safai in Jhajhara Pandey	514700	514700	227360
50	149	Shankargarh	Bajaddi Adivasi Basti Dihar Salaiya Bindbasti Salaiya upto Majhiyari	997700	997700	292320

51	151	Shankargarh	Mavaiya Mod to Lohara sampark marg	556200	556200	243600
52	152	Shankargarh	Mado to Deori bridgh sampark marg	686300	684300	446480
53	157	Shankargarh	Gadamar Mandir to Kariya Rajbaha	196900	196900	97440
54	164	Shankargarh	Lohagara Kivtan to Bara Gauhani marg	711800	711800	292320
55	166	Shankargarh	Motilal's house to Mustafa's house in Lakhanpur	145400	145400	97440
56	168	Shankargarh	Allahabad-Rewa road to Mukhya nahar Saraiya Khurd	636500	636500	243600
57	173	Shankargarh	Salaiya raxel to Mutuk ke mojara	277300	277300	129920
58	174	Shankargarh	Talab safai in Kariya Khurd	464300	464300	199752
59	175	Shankargarh	Madanpur villege to Lalapur road via Pasiyan Basti	434200	434200	194880
60	178	Shankargarh	Pahari to Dadaicha sampark marg	228900	228900	97440
61	181	Shankargarh	Osa Bari Nahar to Gangadhar's house	225300	225300	146160
62	188	Shankargarh	Construction of Koop in Tikarauhi Harijan Basti	254200	254200	142048
63	189	Shankargarh	Repairing of koop in villege Janawa	114400	114400	44904
64	190	Shankargarh	Construction of koop in Kaparaura	254200	254200	14300
65	191	Shankargarh	Repairing of koop in Gadamar	118400	118400	98172
66	194	Shankargarh	Juhi to Kothi sampark marg	362500	362500	260000
67	196	Shankargarh	Lakhanpur to Banda sampark marg	420500	420500	289473
68	198	Shankargarh	Kanak nagar pakki road to Masuriadin's house	521300	521300	349402
69	201	Meja	Talab safai in Salaiya Kala (Meja)	280400	280400	135200
70	204	Meja	Talab safai in Pausiya Chauhan	366000	366000	194880
71	205	Meja	Meja-Koraon marg to Aurai Pipraon via Debar	491600	491600	308502
72	206	Meja	Talab safai in Kurki Meja	298600	298600	139200
73	207	Meja	Itawa Kala to Mahuri sampark marg	526600	526600	274700
74	209	Uruva	Bedauli to Mata Badal's chakki	130400	130400	71920
75	210	Uruva	Talab safai in Janki Ganj	266000	266000	125860
76	211	Uruva	Talab safai in Monai villege	322000	322000	139200
77	213	Uruva	Sirsa-Dighiya marg to Monai railway line	138300	138300	125628
78	216	Uruva	Ramnagar Paranipur marg to Sudiya Baba Mandir	728300	728300	115000
79	218	Manda	Mahuari sampark marg in Chapartala	324400	324400	104400
80	220	Manda	Bela Chauhan sampark marg	121900	121900	40600
81	223	Manda	Manda Baraundha marg to Kushwaha Basti	728000	728000	119016
82	224	Manda	Baraha Kalan to Dighiya sampark marg	692900	692900	577266
83	226	Koraon	Salaiya to Chaihara nala upto Ghoogha	276000	276000	104400
84	227	Koraon	Koraon Draamanganj road to Rajapur	185000	185000	90480
85	228	Koraon	Semari Primary Pathshala to Tiwari ka Pura Dilwa	307000	307000	139200
86	230	Koraon	Nevdhiya to Adivasi Basti	254000	254000	104400
87	231	Koraon	Gajariya Pakki road to Bihari Talab	218100	218100	104400
88	232	Koraon	Nagaipur Bhauraha sampark marg	307000	307000	104400
89	233	Koraon	Blasting koop near Hariprasad Singh's house in Jamua Devaghat	254200	254200	51040
90	234	Koraon	Talab safai in Gajani	347100	347100	174000
91	235	Koravn	Safai of Chauhan Talab	378600	378600	174000
92	236	Chaka	Sarangapur to Palpur Shmshan Ghat	220800	220800	102080
93	237	Chaka	Mavaiya to Bhagwatdas Baba's Mandir	192400	192400	105560
94	245	Shankargarh	Construction of blasting koop in Koilahi Pahar	278200	278200	121000
95	246	Shankargarh	Construction of koop in Deori	254000	254000	14200
			Total	33086619	33084919	15448293

			Year 2004-05			
1	52	Kaurihar	Nala safai from Tikari to Ganga river	271000	271000	227360
2	53	Kaurihar	Yadavpur to Bichhailepur sampark marg	659000	659000	277704
3	54	Kaurihar	Tewara to Harirampur sampark marg	225000	225000	97440
4	55	Kaurihar	Ibrahimpur road to Shahabad Dharmshala upto Ibrahimpur villege	300000	300000	75922
5	56	Kaurihar	Construction of Nala from Todar ka pura to river	137000	137000	65772
6	57	Kaurihar	Construction of Nala from Mubarakpur bridge to Pakki road via Naraha	154000	154000	55216
7	59	Saidabad	Jalalpur school to Gulchappa via Buapur	435000	435000	81200
8	60	Saidabad	GT road Bheski to Marahapur link road	327000	327000	103530
9	61	Saidabad	Nimihava Talab to Salempur Barethi sampark marg	277000	277000	48720
10	66	Saidabad	GT road canal to Vidyadhar's house sampark marg	79000	79000	41412
11	67	Saidabad	Saidabad-Sirasa marg to Dumduma Nala work	200000	200000	25984
12	70	Saidabad	Bhawanipur to Fatehpur Mafi sampark marg	120000	120000	32480
13	71	Saidabad	Saidabad-Valipur link road to Baldiha Amar Nath Yadav's house	283000	283000	110432
14	72	Dhanupur	Baramadpur to Chaur Bind Basti sampark marg	290000	290000	152250
15	73	Dhanupur	Talab Khudai in villege Mamarakha	350000	350000	85260
16	74	Dhanupur	Marro to Kauri sampark marg	248000	248000	90132
17	75	Dhanupur	Talab khudai/safai in villege Adhani majara Kharahara	340000	340000	148636
18	76	Dhanupur	Sirasa-Kharahara marg to Raj Narayan's house	244000	244000	73080
19	77	Dhanupur	Kukudha canal to Sadarepur sampark marg via Bhavapur	294700	294700	86768
20	78	Handia	Talab khudai/safai in villege Samaha	374000	374000	187572
21	79	Handia	Nabbe Chauraha to Bhadohi border via Ramnathi villege	245000	245000	40600
22	80	Handia	Nala khudai from Chhote Lal Maurya's field to Bhavari bridge	439000	439000	64960
23	81	Handia	Mahakhari school to Dhantulasi sampark marg	161000	161000	103530
24	84	Handia	Talab khudai in Baraut near Bajarang Bali Mandir	219000	219000	59160
25	144	Karchhana	Talab Khudai in Birpur	583000	583000	199752
26	145	Karchhana	Talab Khudai in Dhari	392000	392000	169592
27	147	Jasara	Chandi to Bode ka Pura sampark marg	381000	381000	124190
28	148	Jasara	Basahara-Manpur sampark marg to Bela Mundi	240000	240000	166460
29	149	Jasara	Talab Khudai and Safai in Gauhani	300000	300000	170694
30	150	Jasara	Nala safai from Majhiyari to Chandi Rampur	488000	488000	97440
31	154	Shankargarh	Nala safai from Sidh Tikat to Kherahat	429000	429000	97440
32	155	Shankargarh	Sidh Tikat to Sonabarsha sampark marg	319000	319000	146160
33	156	Shankargarh	Surval Fultara to Nari Bari sampark marg	527000	527000	280952
34	157	Shankargarh	Nala safai in Bhodi	535000	535000	82824
35	158	Shankargarh	Kalyanpur to Bandhwa sampark marg	341000	341000	124236
36	159	Shankargarh	Nala safai in Talapar	341000	341000	98658
37	160	Shankargarh	Talab safai in villege Jorvat	487000	487000	124236

38	161	Shankargarh	Ghoorpur-Lalapur marg to Shambhua ka pura	640000	640000	109620
			sampark marg			
39	162	Shankargarh	Talab safai in Kapari	639000	639000	162400
			Total	13313700	13313700	4489774
			Grand Total	68604618	66800840	34040886

(Reference to 1 and 15) page no.25										
S1.	Name of	Kchhetra	District	Muster roll voucher	Amount					
No.	GP's	Panchayat		no./ year	Rs.					
1	Babu Sarai	Aurai	Sant Ravidas	1 to 6,33,51,52,53/	95874					
			Nagar	2004-05						
2	Gaujiya	Mursan	Mahamaya	29/2003-04	6000					
			Nagar							
3	Asakhai	Jasara	Allahabad	1/2003-04	36604					
4	Akbarpur	Simbhawali	Ghaziabad	10,11,13,19 to 22,25 to	57871					
	Buklana			30,32 to 34,65 to 68,						
				70,71,74/ 2004-05						
5	Prempur	Nawabganj	Bareilly	2004-05	3536					
	Murarpur									
6	Aurangzebpur	Kiratpur	Bijnor	37/2004-05	5650					
				Total	205535					

Appendix-VIII (Reference to Para 13) page no.25

- 1. This report has been prepared for submission to the Government of Uttar Pradesh in accordance with the terms of Technical Guidance and Supervision (TGS) of the audit of accounts of Urban Local bodies (ULBs) by the Comptroller & Auditor General of India as envisaged by the Eleventh Finance Commission.
- 2. This report has three chapters. CHAPTER-I contains a brief introduction of the functioning of various levels of the ULBs in the state with the observations on accounts, CHAPTER-II contains a Review on Sanitation and Solid Waste Management in the Nagar Nigams and CHAPTER-III deals with audit of transactions of these bodies.
- 3. The cases mentioned in the report are those, which came to notice in the course of test audit/inspection of accounts during the year 2005-06 and earlier year. During the period from April 2005 to March 2006, accounting and other records of 5 Nagar Nigams, 16 Nagar Palika Parisads and 32 Nagar Panchayats were inspected. Test audit of all the 5 Nagar Nigams and 16 Nagar Palika Parisad was conducted under section 20(1) of C&AG`s DPC Act, 1971.

### **CHAPTER I**

#### AN OVERVIEW OF THE URBAN LOCAL BODIES

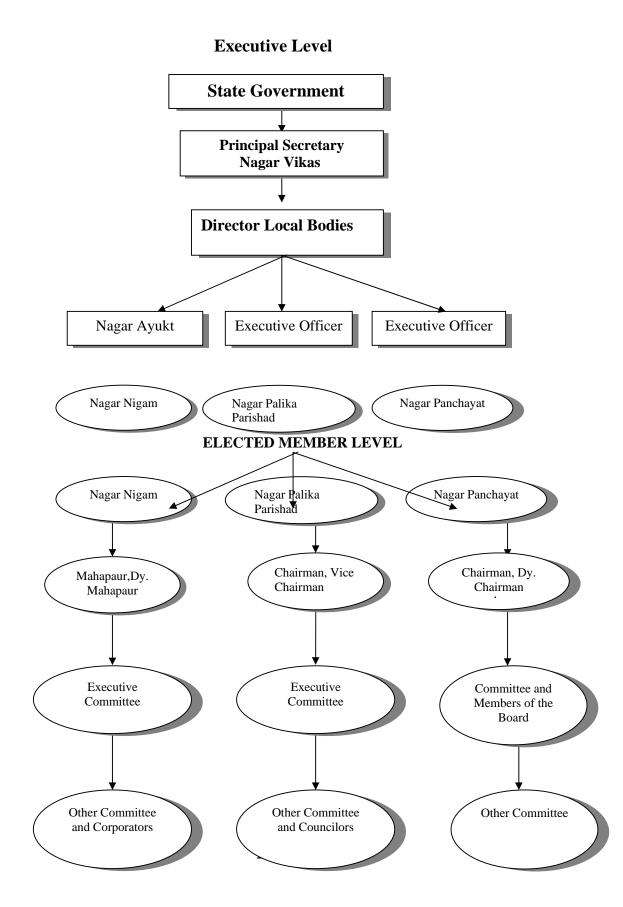
#### 1.1 Introduction

The 74<sup>th</sup> Constitutional Amendment paved the way for decentralization of powers, transfer and devolution of more functions and funds to the local bodies. Consequently, more diversified responsibilities were developed upon the three-tier structure; Nagar Nigams (NNs), Nagar Palika Parishads (NPPs) and Nagar Panchyats (NPs). To incorporate the provisions of 74<sup>th</sup> Constitutional Amendment, the legislature of Uttar Pradesh enacted the Uttar Pradesh Local Self Government Laws (Amendment) Act 1994. Nagar Nigams are governed by UP Nagar Nigam Act 1959 whereas both the Nagar Palika Parishads and Nagar Panchayats are governed by UP Nagar Palika Act 1916.

The Eleventh Finance Commission (EFC) recommended that the Comptroller and Auditor General of India shall be responsible for exercising control and supervision over the proper maintenance of the accounts and their audit for all three tiers/levels of Panchyati Raj Institutions and Urban Local Bodies (ULBs). Accordingly, the State Government has entrusted the work of exercising control and supervision over the proper maintenance of accounts of ULBs and their audit to C&AG under section 20(1) of the C&AG's (Duties, Powers and Conditions of Service) Act 1971.

### 1.2 Organizational Setup

Administrative organization of Urban Local Bodies



While the Mayor heads the Nagar Nigam, the President heads both Nagar Palika Parishads and Nagar Panchayats. The elected representative namely Mayor/President exercise their powers and discharge the duties through committee of elected members i.e. corporators, councilors and members of boards. Nagar Ayukt in case of Nagar Nigam and Executive Officers in case of Nagar Palika Parishads and Nagar Panchayats are administrative heads. General information regarding ULBs in UP is as under:-

Name of	No. of	Area	Population as	Officers/Employees		
Authority	Unit	(Sq. Km.)	per year 2001			
			Census	General	Safai	Total
					Karmchari	
N.N	12	1426.56	13149873	15381	21145	36526
N. P. P.	194	1971.33	13392824	13269	19093	32362
N. P	422	1762.28	6020378	3658	5272	8930
Total	628	5160.17	32563075	32308	45510	77818

#### **1.3 Functioning of the ULBs**

The ULBs execute their function through various committees viz. Planning and Development Committee, Education Committee, Water Management Committee, Works Committee, Health and Welfare Committee, Administrative Committee etc. They also identify the beneficiaries under various schemes e.g. housing, self-employment etc. based on the income criteria and social backwardness.

#### **1.4** Audit Arrangements

Under section 142 (2) of UP Nagar Nigam Act 1959, *Mukhya Nagar Lekha Parikshak* is the Primary Auditor of the accounts of Nagar Nigam. There is no provision for primary auditors in UP Nagar Palika Act 1916 to conduct audit of Nagar Palika Parishads and Nagar Panchayats. The Director Local Funds Audit (*DLFA*) acts as statutory auditor of all three tiers of ULBs. The C& AG of India also conducts test audit under Section 20(1) of the C&AG (DPC) Act, 1971 and extends technical guidance and support to DLFA.

#### **1.5** Audit Coverage

The test audit of 5 Nagar Nigams<sup>1</sup>, 16 Nagar Palika Parishads<sup>2</sup> and 32 Nagar Panchayats<sup>3</sup> was conducted during the year 2005-06. The audit covered

<sup>&</sup>lt;sup>1</sup> Allahabad, Ghaziabad, Gorakhpur, Lucknow and Meerut.

transaction audit and financial audit, comprising comments on accounts. The important audit findings are cited in the succeeding paragraphs.

#### **1.6** Allocation of Funds

The First State Finance Commission recommended allocation based on the criteria of 80 *per cent* according to population and 20 *per cent* according to area for devolution of 7 *per cent* of net proceeds of total tax revenue of the state government to ULBs and determined their inter-se-percentage share. Accordingly, 3.12 *per cent* of net proceeds are earmarked each for Nagar Nigams and Nagar Palika Parishads and 0.76 *per cent* for Nagar Panchayats. These grants are further allocated among the NNs, NPPs and NPs on the basis of percentage of total population, population of SC/ST, social backwardness and revenue earned from their own resources.

#### **1.7** Sources of Funds

For execution of various developmental works, the Government of India and State Government provide funds in the form of grants. The funds of ULBs are availed from the following sources:-

(i) Grants assigned under the recommendations of the Eleventh Finance Commission (EFC).

(ii) Allocation of 7 *per cent* of net proceeds of total tax revenue of the State Government under the recommendations of the First State Finance Commission (FSFC).

(iii) Funds remitted by the respective departments for functions transferred to the ULBs.

(iv) Revenue earned by the ULBs out of their own resources i.e. taxes, rent, fees, issue of licenses, tehbazari, taxi stands etc.

#### 1.8 Release of Funds

The State Government (Finance Department) release grants on the recommendations of EFC and SFC to the ULBs through allotment orders under intimation to the Director Local Bodies. Withdrawal of the grants from

<sup>&</sup>lt;sup>2</sup> Achhnera, Admadpur, Samshabad, Mubarakpur, Ballia, Basti, Faizabad, Sandi, Sandila, Khalilabad, Golagokarnnath, Charkhari, Mau, Gopiganj, Sitapur and Sultanpur.

<sup>&</sup>lt;sup>3</sup> Dayalbagh, Shwamibagh, Handia, Lalgopalganj, Mauaima, Phoolpur, Sankargarh, Azamatgarh, Nizamabad, Jarwal, Risiya, Bisaratganj, Meerganj, Richchha, Shergarh, Gosainganj, Khaga, Fariha, Jasarana, Sadat, Saidpur, Khetasarai, Zafarabad, Gosainganj, Mahona, Kachhwa, Kemari, Shahabad, Gyanpur, Ikauna, Kadipur and Gangapur.

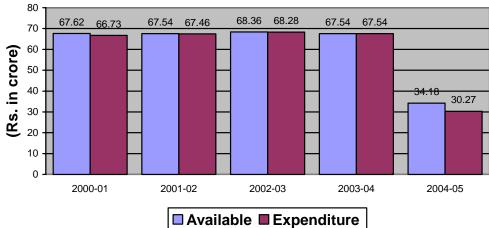
treasury depends upon the current liquidity status of the State. Besides, the funds for implementing centrally sponsored schemes and central sector schemes are released to the state administration, which in turn releases the same to various implementing agencies at the district level. The funds released under EFC and SFC during the last five years (2000-01 to 2004-05) and expenditure incurred there against are as follows:-

#### **ELEVENTH FINANCE COMMISSION (ULB)**

#### (**Rs. in crore**)

Year	Funds released	Expenditure
2000-01	67.62	66.73
2001-02	67.54	67.46
2002-03	68.36	68.28
2003-04	67.54	67.54
2004-05	34.18	30.27



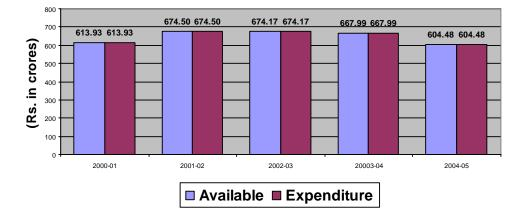


#### STATE FINANCE COMMISSION (ULB)

	•	<b>``</b>
120	ın	crore)
11.0.		$\mathbf{U}$

Year	Funds released	Expenditure
2000-01	613.93	613.93
2001-02	674.50	674.50
2002-03	674.17	674.17
2003-04	667.99	667.99
2004-05	604.48	604.48

State Finance Commission (ULB)



### **1.9 Internal Control**

Audit observation on financial irregularities and deficiencies in initial account/records noticed during audit but could not be settled on spot are communicated to Head of Office and as well as departmental authorities through Inspection Reports (IRs). The serious and most important irregularities are reported to Government and a statement is also sent to Government showing the outstanding observations over 5 to 16 years old to expedite the same at department level.

Appropriate Internal Control Mechanism at Nagar Nigams to watch the settlement of A.G.'s Audit Paras and fix the accountability at different level were not available. Due to lack of such mechanism 640 Audit Paras (252 numbers of Part-II A and 388 numbers of Part –II B) were outstanding as on 31<sup>st</sup> March 2005.

S1.	Name of Unit	Tota	1	Upto 94-95 to 00-01 to 0		03-04 04-05		5					
No.		Unse	ttled	^	1993-94		99-00 02-03						
		Para	s										
		Part	II	Para	II	Para	Π	Para	Π	Para II		Para II	
		A	В	А	В	А	В	А	В	А	В	А	В
1.	Agra	29	66	18	29	4	28	6	6	1	3	0	0
2.	Aligarh	4	7	0	0	0	0	2	4	2	3	0	0
3.	Allahabad	29	32	18	14	6	14	5	4	0	0	0	0
4.	Barelly	14	37	0	0	7	15	5	17	2	5	0	0
5.	Ghaziabad	19	49	5	15	2	24	6	0	4	3	2	7
6.	Gorakhpur	7	2	0	0	0	0	1	1	0	0	6	1
7.	Jhansi	0	16	0	10	0	0	0	6	0	0	0	0
8.	Kanpur	58	50	32	17	4	16	12	8	0	0	10	9
9.	Lucknow	36	23	4	7	19	0	6	6	4	6	3	4
10.	Meerut	35	56	13	5	7	12	3	22	6	9	6	8
11.	Muradabad	0	14	0	14	0	0	0	0	0	0	0	0
12.	Varanasi	21	36	10	16	2	5	5	9	4	6	0	0
	Total	252	388	100	127	51	114	51	83	23	35	27	29

#### Outstanding Para of Nagar Nigams upto 2004-05

Reminders were sent to ULBs but reply not received.

#### 1.10 Financial Position (2004-05) of ULBs Audited

The financial position of ULBs as detailed in **Appendix I to III** during 2004-05 was as under:

#### Rs. in crore)

Local Body	Opening	Received	Total	Expenditure	Closing	
	Balance				Balance	
NN	105.59	317.31	422.90	303.84	119.06	
NPP	12.44	49.72	62.16	44.43	17.73	
NP	6.97	14.12	21.09	11.81	9.28	
Total	125.00	381.15	506.15	360.08	146.07	

Expenditure thus did not keep pace with the available resources, indicating poor planning and financial resource management by ULBs.

#### **<u>1.11 Non-maintenance of Asset Register</u>**

Asset Register is an important part of annual statement of accounts to ascertain the position of assets. At the end of the financial year physical verification of assets as well as certification is got done so that correct position of the assets be verified. The amount of recovery in case of loss and theft etc. can not be ascertained if the register has not been maintained. The Asset Register was however not maintained in all test checked 5 NNs, 16 NPPs and 32 NPs.

#### **1.12 Certification of Accounts**

With no specific provisions in the State Act/Rules, certification of Account by the Director Local Fund Audit (DLFA) was not in vogue in any of NNs, NPPs, and NPs test checked. In the absence of certification, the authenticity of the final accounts can not be vouchsafed and no opinion on the true and fair view of the accounts of these bodies could be given in audit.

#### 1.13 Unpaid Liabilities of Rs. 3.99 crore

The loan for various schemes of Nagar Nigam Meerut viz Rs. 5.89 crore for improvement of road network, Rs. 3.47 crore for improvement of Drainage network, Rs. 2.72 crore for improvement of water supply system and Rs. 2.23 crore for Sewerage Re-habilitation was provided by National Capital Area Scheme Board Delhi between October 99 to August, 2001 with the condition that the loan would be refunded through the State Government in five installments along with the interest @ 12% p.a.. In case of the loan not being repaid in time, penal interest @ 2.75 % p.a. would also be charged. It was noticed that against the outstanding liabilities for Rs.6.95 core (Principal: Rs.5.82 crore and interest: Rs.1.13 crore), the State Government refunded to the Board Rs. 1.36 crore from Stamp Duty (March 2003) and Rs. 1.60 crore was got adjusted from the amount payable to Nigam from State Finance Commission Grants (March, 2001). The payment of the balance amount (principal: Rs. 2.86 crore and interest: Rs. 1.13 crore) was not made till March 2005.

#### **<u>1.14 Loss of Rs. 1.05 lakh</u>**

An amount of Rs. 1.05 lakh was irregularly deposited by Nagar Palika Parishad Shamshabad, Agra in District Co-operative Bank, a non scheduled bank, in the year 1977. Due to embezzlement in the bank, the amount could not be drawn (July 2005) resulting in loss to the Parishad.

#### **<u>1.15</u>** Non reconciliation of Accounts

In two NNs (Gorakhpur and Ghaziabad) difference of Rs. 8.29 crore between the closing balance of the cash book as on 31-3-2005 and the balances shown in the pass books of Bank/treasury were not reconciled whereas in other 3 Nagar Nigams, (Allahabad, Lucknow and Meerut) and test checked 16 Nagar Palika Parishads and 32 Nagar Panchayats, bank reconciliation statements were not prepared. Un-reconciled balances reflect incorrect financial position of the local bodies and possibility of occurrence of fraud/embezzlement/misappropriation of fund can not be ruled out.

#### 1.16 Blockage of fund Rs. 2.26 crore

Nagar Nigam, Allahabad received a grant of Rs. 15.98 crore (April 1999) from the State Finance Commission for liquidation of old liabilities of the State Electricity Board. Out of the grants so received, Rs. 2.26 crore was lying unutilized (Oct. 2006) in the Personal Ledger Account.

#### 1.17 Conclusion :

- 1 No appropriate internal control mechanism existed in NNs to watch the settlement of outstanding paras.
- 2 The financial resource management of ULBs suffered due to poor planning.
- 3 Non maintenance of asset registers deprived the ULBs of detection of the cases of theft, loss and misappropriation of the assets created at the cost of public expenses.
- 4 Non reconciliation of balances of cash book with those of bank accounts periodically involved the risk of fraud and misappropriation of funds.
- 5 There was no internal control mechanism in NNs to review the IRs and the Audit Reports.

#### **<u>1.18 Recommendations</u>**

view of the above audit findings, following recommendations are made:

- Internal controls with reference to systems in connection with maintenance of accounts should be strengthened.
- Asset register should essentially be maintained.
- The financial resource management should be strengthened through the adequate planning.
- Reconciliation of balances of Cash Book with bank accounts and Personal Ledger Account should invariably be done on regular basis.

• Committee should be set up for monitoring and settlement of audit objections raised in the Audit Reports.

#### <u>Chapter II</u>

#### Sanitation and Solid Waste Management

Solid Waste Management is one of the most essential services and needs to be provided satisfactorily so that health and sanitation is maintained and the environment is well protected. This necessitates provision of minimum levels of service to ensure that all roads/streets and public places are cleaned daily and the waste generated in the city is handled properly giving due care to environmental aspects. Every municipal authority shall be responsible for collection, segregation, storage, transportation, processing and disposal of municipal solid waste in accordance with compliance criteria and procedure laid down in Schedule I to IV of the Municipal Solid Waste (Management & Handling) Rules, 2000 framed by Government of India (GOI). The review of the scheme for the period 2001-02 to 2005-06 revealed that the program suffered due to inadequacy of the control system, poor monitoring and slackness in its implementation. The salient points noticed were as under:

#### Highlights

Roads/ streets were not swept regularly and due to improper control over sweepers, cleaning of ordinary localities was inadequate.

#### Paragraph 2.6.2.1 (ii), (iii) & (iv)

Irregular expenditure to the tune of Rs 16.73 crore was incurred on deployment of sweepers on agreement.

#### Paragraph 2.6.2.2

None of the Nagar Nigams test checked had evolved adequate system for collection, segregation and disposal of solid waste.

#### Paragraph 2.6.3.1 & 2.6.3.1

NN Lucknow and Ghaziabad did not transport the full quantity of the Municipal Solid Waste generated despite having sufficient capacity for transportation.

#### Paragraph 2.6.3.3(i),(ii) & (iii)

Utilization of transportation capacity of the NN Ghaziabad was not optimal and the expenditure on diesel was doubtful.

#### Paragraph 2.6.3.3 (iv)

Treatment Plant locked out for want of 'assured MSW', which was to be supplied by NN Lucknow as per agreement.

#### Paragraph 2.6.3.5

7 Landfill site was not identified in any of the Nagar Nigams test checked. No objection certificate for landfill site obtained by NN Ghaziabad was irregular as intimation provided to UPPCB regarding availability and ownership of identified land was not based on facts.

#### Paragraph 2.6.3.7

8 Additional payment of Rs 15.16 lakh was incurred on account of custom duty due to inordinate delay in finalization of purchase/ procurement of carcass plant.

#### Paragraph 2.6.3.8

#### 2.1 Introduction

Solid Waste Management (SWM) is an obligatory function of Urban Local Bodies (ULBs). To deal with waste management in all the ULBs, the Government of Uttar Pradesh (GOUP) adopted (March 2001) the provisions of Municipal Solid Waste (Management & Handling) Rules 2000 (MSW Rules) and Bio-medical Waste (Management & Handling) Rules 1998 (BMW Rules) and amendment thereof in 2000 enacted by the Government of India (GOI). The GOUP also accepted the recommendations of the committee constituted by The Hon'ble Supreme Court of India.

#### 2.2 Audit objectives

The objectives of the review were to:

- vevaluate the effectiveness of sanitation, deployment and management of the sweepers in NNs;
- evaluate the effective implementation of parameters of management of Municipal Solid Waste;
- ascertain the implementation of rules and procedure of MSW Rules 2000; and
- > ascertain the implementation of rules and procedure of BMW Rules 1998.

#### 2.3 Audit criteria

The criteria used to the review on 'Sanitation and Solid Waste Management' were:

- Municipal Solid Waste (Management & Handling) Rules, 2000
- Bio-medical Waste (Management & Handling) Rules, 1998
- Uttar Pradesh Nagar Nigam Act, 1959
- Health Manual of Uttar Pradesh Government
- Orders and guidelines issued by the State Government

#### 2.4 Audit methodology and scope

The review of Sanitation and Solid Waste Management was conducted during August to October 2005 covering the period from 2001-06 and supplemented by information collected in March 2007 to evaluate the effectiveness of 'Sanitation and Solid Waste Management' measures taken by three out of 12 Nagar Nigams in the state. With a view to ascertain the efficacy of solid waste management, data and statistical details were collected from the records of Nagar Nigams Lucknow, Gorakhpur and Ghaziabad. Besides, records of State Department of Urban Development, Uttar Pradesh Pollution Control Board (UPPCB), Director, Local Bodies were also examined.

#### 2.5 Funding pattern

The Nagar Nigams (NNs) allocate funds out of the grants received on the recommendations of State Finance Commission (SFC) and Eleventh Finance Commission (EFC) besides funds from their own sources. Fifty *per cent* of grant received on the recommendations of the Twelfth Finance Commission during 2005-06 was specially earmarked for solid waste management.

#### 2.6 Audit findings

The audit findings are discussed in the succeeding paragraphs.

#### 2.6.1 Financial outlay

During 2001-06, the budget provision and expenditure incurred there against

by the three test checked NNs was as follows:-(**Rs in crore**)

Name of NNs	2001-02		2002-03		2003-04		2004-05		2005-06	
	Budget Provision	Expen- diture	Budget provision	Expendit- ure	Budget provision	Expen- diture	Budget provision	Expendi- ure	Budget provisi on	Expen-diture
Lucknow	32.47	31.92	33.51	32.01	34.56	34.44	36.36	35.82	47.81	36.81
Ghaziabad	15.50	13.20	16.45	12.99	17.59	15.60	19.91	16.13	21.33	17.46
Gorakhpur	Was not made available			9.63	8.76	10.22	9.53	12.62	11.45	

(i) Though the allotment of funds and expenditure there against showed an increasing trend, the funds were allocated without formulation of project for implementation of MSW Rules. In spite of utilizing approximately 90 per cent

of the funds allocated for sanitation and SWM during 2001-06, none of the facilities required under the Rules were provided up to desired level. Thus, the unsatisfactory level of facilities envisaged in SWM could be attributed to non-formulation of projects.

(ii) Out of the budget provision for sanitation and waste management during 2004-05, NN Ghaziabad irregularly diverted and incurred expenditure of Rs 42.66 lakh on other items, thus defeating the objective of budget provision.

#### 2.6.2 Sanitation

#### 2.6.2.1 Roads/Streets sweeping

Laws governing ULBs make it obligatory to ensure daily cleaning/ sweeping of public roads / streets / other public places and disposal of waste collected through road sweeping and door-to-door collection. According to norms prescribed for cleaning of roads as envisaged in Health Manual, requirements and deployment of sweepers during 2004-05 were as follows:

Name of	Population	Number	Requirement	Number of sweepers deployed				Shortag
NNs	(as per 2001	of	of sweepers					e
	Census)	wards	(28 sweepers	Regul	Casual	Contract	Total	(-)
			per 10000	ar		basis		Excess
			population)					(+)
Lucknow	2185927	110	6121	2875	450	1468	4793	-1328
Gorakhpur	349787	29	629*			629	629	
	272914	31	764	660	303		963	+199
Ghaziabad	962938	60	2696	983	531	1281	2795	+99

Above statement and records of the test checked NNs revealed that:

(i) No effective mechanism was in force for monitoring the sanitation work. The sanitation work was being monitored by the Sanitary Inspectors of the concerned NNs whose activities were confined only to point out the deficiencies in the sweeping work. Moreover, neither there was any system in the NNs to deal with the complaints received from the residents of the area relating to the sanitation nor complaints registers were maintained for monitoring the position.

(ii) In NN Lucknow, against the requirement of 6121 only 4793 sweepers were deployed for sweeping the roads/ streets & public places. Due to shortage of sweepers, only some roads were swept daily while some of them

<sup>\*</sup> Sweepers deployed in 29 wards by the contractors.

occasionally and some areas covered by launching special drives. Total sweepers deployed were reduced to 4680 (February 2007) which adversely affected the sweeping operations and resulted in unhygienic environmental condition.

(iii) In NN Gorakhpur, roads/streets of 29 out of 60 wards involving a population of 349787 were swept on contract basis during 2004-05. In remaining 31 wards (involving 272914 population), against the requirement of 764 regular/casual sweepers, 963 were deployed. Despite deployment of excess sweepers in these wards, 85 roads/streets and 72 roads/streets of five wards were swept only twice and thrice respectively in a week whereas most of the streets of the other eleven wards were swept weekly due to improper control over sweepers. Insanitation of these roads/streets led to unhygienic environmental condition.

(iv) In case of NN Ghaziabad, in 25 wards having posh localities, sweepers were deployed twice the number of their requirement. In remaining 35 wards, sweepers were deployed up to 78 per cent less than the requirement. Due to excess deployment of sweepers in posh localities, the NN could not provide effective cleanliness in 35 wards.

### 2.6.2.2 Irregular expenditure on deployment of individual sweepers on agreement

GOUP order $\lambda$  allowed that wherever necessary, work may be given on agreement basis but deployment of workers on agreement basis was forbidden. Contrary to the provisions of the Government order, NN Lucknow entered into an agreement (2004-05) on plain paper with individual sweepers on payment of Rs 57/- per day and deployed them in the required area / ward for sweeping. NN Ghaziabad also received applications from individuals for deployment as sweeper on agreement basis and engaged them in a group of 10-20 sweepers. One of the engaged sweepers was named as contractor. Wages of Rs 81.40 per sweeper per day was fixed and cheques on account of wages of sweepers were drawn in favour of Nagar Swasthya Adhikari and disbursed @ Rs 81/- per sweeper per day deducting Rs 0.40 as income tax and trade tax.

<sup>&</sup>lt;sup>λ</sup> वित्त संसाधन (केन्द्रीय सहायता) अनुभाग, उ0प्र0 शासन, शासनादेश संख्या0 10∕ दस—सं0वि0नि0—1—2001 दिनांक 9—1—2001

Thus, NN Lucknow and Ghaziabad incurred irregular expenditure to the tune of Rs 5.50 crore and Rs11.23 crore (**Appendix-IV**) respectively during 2001-05 on deployment of the sweepers on agreement basis. Deployment of individual workers or a group of workers on agreement basis was in violation of the Government orders.

#### 2.6.2.3 Avoidable expenditure

NN Ghaziabad deployed 1281 sweepers without executing agreement during 2004-05 fixing their wages at Rs 74 and 10% of Rs 74 as contractor's profit per sweeper per day. The NN treated individual sweeper as a contractor and paid their wages @ Rs 81.40 per day after adding 10 per cent contractor's profit against the payable wages of Rs 74 per day. Thus, additional payment @ Rs 7.40 per sweeper per day as contractor profit rendered the avoidable expenditure of Rs 34.60 lakh during the year.

#### 2.6.2.4 Unadjusted/un recovered advance

Out of advances made in NN Gorakhpur during 1995-2000 and NN Ghaziabad during 1998-2003 to staff/private parties for procurement/ supply of items pertaining to sanitation and solid waste management, a sum of Rs 1.41 crore and Rs 0.54 crore respectively were lying unadjusted/ un recovered till February 2007.

#### 2.6.3 Solid Waste Management (SWM)

#### 2.6.3.1 Improper collection and segregation of Municipal Solid Waste

(i) As per provisions laid down in MSW Rules-2000, house to house collection of MSW should be made on daily basis. No system was evolved in the test checked NNs for collection of solid waste resulting in littering in open spaces, road sides and drains treating it as receptacles of waste. NN Lucknow started house to house collection of MSW in 6 out of 110 wards during June 2003 but stopped the service from December 2004 due to lock out of treatment plant installed at Village Aurangabad Jagir on Lucknow – Bijanur Road. NN Gorakhpur also started (September 2005) house to house collection in 6 out of 60 wards. The house to house collection of MSW was however being done only (February 2007) in 10 colonies instead of being done ward wise. NN Ghaziabad had not evolved (February 2007) any system in this regard.

(ii) As prescribed, MSW was required to be segregated at source into biodegradable waste, recyclable waste and hazardous waste by using separate

coloured bins at household level and collection centers. No action was taken by any NN test checked in this regard. Mixed waste collected during street sweeping was being dumped at secondary collection sites. The littering by stray animals and rag pickers all over the places resulted in unhygienic conditions around the secondary collection centers.

#### 2.6.3.2 Disposal of MSW in unauthorized colonies

NNs were responsible for implementation of provisions of MSW Rules within the territorial area of the municipality. Ghaziabad had 153 unauthorized colonies which lacked essential infrastructure facilities. No arrangement was made for disposal of MSW generated in these colonies. According to Government policies, these colonies could either be evicted or regularized by collecting the cost of land and development fees from the occupants and MSW Rules were to be complied. No action was taken in this regard by GDA. Thus, the inhabitants of these colonies continued to live in unhygienic conditions resulting in problems of environmental deterioration and health risk.

#### 2.6.3.3 Transportation of MSW

To avoid littering of MSW the primary storage facilities should be attended daily for clearing of waste. Quantity of waste generated and transported per day by three NNs is given below

Name of NNs	MSW generated (Metric Ton)	MSW transported (Metric Ton)	Capacity of the vehicle used in transportation of MSW (Metric Ton) (Appendix- v)	MSW transported as per cent of capacity of the vehicles
Lucknow	1500	1100	1986	73.33
Gorakhpur	300	300	566	100
Ghaziabad	550	447.90	1132.50	81.44

Source: As per information provided by the NNs test checked.

Above statement and records of the NNs test checked revealed that:-

(i) NN Lucknow and Ghaziabad could not transport the MSW generated in full despite having sufficient capacity for transportation which proved that the management could not ensure the optimum utilization of fleet of vehicles available. Besides, the accumulated waste left un- disposed of contributed to environmental pollution in addition to being a health hazard to human beings.

(ii) NN Lucknow used 45 vehicles, which were neither closed nor covered. Hence littering of MSW on roads, spreading of foul odour in the squatter areas and its visibility to public could not be prevented.

(iii) In NN Lucknow, actual consumption of diesel could not be ascertained in audit as un metered vehicles having capacity to transport 1986 MT were used for transporting 1100 MT per day. Thus, consumption of diesel in excess of the requirement could not be ruled out.

(iv) NN Ghaziabad transported 447.50 MT MSW per day through the vehicles having capacity to transport MSW 1132.50 MT. Records of 2004-05 revealed that while diesel consumption indicated utilization of full fleet of vehicles with capacity to transport 1132.50 metric ton per day, only 447.50 metric ton of MSW were transported which was far below the solid waste generated in NN Ghaziabad. Thus, utilization of vehicles to its capacity by the Nagar Nigam was not optimal and the expenditure on diesel was doubtful.

#### 2.6.3.4 Solid waste storage centre

MSW Rules directed the Municipal authorities to establish and maintain storage facilities in such a manner that they do not create unhygienic and insanitary conditions. These were to be so designed that stored waste is not exposed to the open atmosphere. The position of secondary collection centers established up to February 2007 was as under:-

Name of NNs	Number of	of DP Bins		er of RC	Number of Parav Ghar <sup>#</sup>		
1113	Open	Closed	Open Closed		Open	Closed	
Lucknow	- Open	158	671	- Closed	-	-	
Gorakhpur	-	200	225	-	20	-	
Ghaziabad	-	180	60	-	2	-	

In NN Lucknow, Gorakhpur and Ghaziabad, 671, 245 and 62 secondary collection centers respectively were on open spaces due to shortage of dumper bins. As such, littering of MSW in open space by stray animals, rag pickers and spreading of foul odour could not be prevented and overflow and multiple handling of MSW could not be avoided.

<sup>&</sup>lt;sup>#</sup> Permanent structure which is a secondary collection centre of MSW.

#### 2.6.3.5 Treatment of MSW

(i) With a view to utilize MSW for energy recovery under the National Pilot Programme launched by Government of India Ministry of Nonconventional Energy Sources (MNES), Lucknow Nagar Nigam (LNN) entered (February 1997) into an agreement with M/S Enkem Engineers Private Limited, Chennai (EEPL).

As per agreement, LNN transferred (March 1997) to M/S EEPL possession of 5 acres of land on lease rent at the rate of Rupee one per square meter for 30 years. Nagar Nigam Lucknow had to supply free of cost 300 metric ton assured MSW comprising of the prescribed characteristics of moisture contents, volatile and non volatile solid. M/S EEPL was to give organic residue to LNN for its own use for environmental up-gradation at its public places at the rate of five *per cent* of total production of organic residue. The firm was also to give one *per cent* of the sale value of net (after EEPL's plant consumption) proceeds of power sold to Uttar Pradesh State Electricity Board. In the mean time M/S EEPL, informed (November 1997) that they had formed a new company named 'Asia Bioenergy (India) Limited (ABIL)' to execute the plant. Consequently, an agreement between M/S ABIL and LNN was signed in April 2001 on the same terms and conditions as agreed between M/S EEPL and LNN.

M/S ABIL installed (June 2003) MSW plant (Rs 76 crore) comprising a 5 Mega Watt (MW) power generation and bio-fertilizer plant with the investment by promoters, loan from financial institutions and subsidy from MNES. Further, M/S ABIL locked out (December 2004) the plant for want of assured MSW and served legal notice to LNN claiming compensation. Due to lock out of the plant, the NN was dumping (February 2007) untreated MSW at the site of the plant in open area without taking adequate precautions to minimize pollution of air, water, etc.

LNN neither claimed the revenue due from sale of power nor received any organic residue from M/S ABIL during the period June 2003 to December 2004. In addition, lease rent amounting to Rs 156899/- was also not received for the period March 1997 to December 2004. Thus, failure of LNN in providing assured MSW to the firm, the untreated MSW had to be dumped in

19

open area thereby polluting air and water besides depriving of the benefit of additional energy and bio fertilizer.

(ii) NN Gorakhpur and Ghaziabad disposed off MSW on road side and low lying areas without any treatment causing environmental hazards. NN Gorakhpur entered (July 2005) into an agreement with a firm to set up a plant for conversion of MSW into organic manure compost, recycling the waste and other product from the compost and unwanted rejects on built, own & operate basis at the firm's own capital investment. But the same could not be materialized (February 2007) for want of no objection certificate from UPPCB and land from Gorakhpur Development Authority. NN Ghaziabad had not taken (February 2007) any action in this regard.

#### 2.6.3.6 Non improvement of existing landfill sites

The existing landfill sites were to be developed according to the specification prescribed under scheduled-I of MSW Rules by 31 December 2001. The NNs test checked had no landfill site. The un-segregated and untreated MSW was dumped along the road and low-lying areas near habitations without compressing and covering the MSW with inert material. Contamination of ground water and environmental pollution could not therefore be ruled out.

#### 2.6.3.7 Identification of landfill sites for future use

(i) According to the implementation schedule laid down in Schedule I of MSW Rules 2000, landfill sites for future use and making site(s) ready for operation was to be identified by 31-12-2002. GOUP, further, framed an implementation schedule on 17 January 2005. Accordingly, landfill sites were to be identified by 20 February 2005 and its development to be made by 20 August 2005 as per norms prescribed in schedule III of the MSW Rules 2000. Development Authorities were responsible for identifying the landfill sites based on examination of environmental issues that would be large enough to last for 20-25 years in order to be handed over to the concerned NN for its development, operation and maintenance. Development Authorities Lucknow, Gorakhpur and Ghaziabad had not handed over (February 2007) the sites to the concerned NNs.

(ii) NN or an operator of a facility on behalf of NN was required to obtain authorization from UPPCB for setting up waste processing and disposal facilities including landfill. None of the NN except Ghaziabad could get No Objection Certificate (NOC) from UPPCB till February 2007 due to nonfulfilling the compliance criteria of different parameters of MSW Rules.

The Tenth Five Year Plan contemplated requirement of one acre of land for every 10000 population for landfill site in NNs. NN Ghaziabad identified 47 acres against the requirement of 96.29 acre land at village Dunda Heda adjoining at village Chipiyana for 20 years. The site was to be developed for providing facilities of processing and disposal of 400 m ton of MSW per day. However, out of 47 acres of land, ownership of 33 acres falling under jurisdiction of district Gautam Budha Nagar was not transferred (February 2007) to NN Ghaziabad. Despite the availability of only 14 acres of the land, NN misreported the facts to UPPCB regarding availability of 47 acres of land with ownership rights. As a result, the UPPCB issued (August 2004) NOC in favour of NN. Thus, NOC obtained by NN was irregular and illegal. Moreover, no developmental work at the site had been done except for construction of boundary wall as of February 2007.

(iii) Ministry of Urban Development, GOI approved (September 2005) a project costing Rs 13.52 crore for Solid Waste Management in NN Ghaziabad and released Rs 12.76 crore (September 2005 and July 2006) to GOUP. The state Government transferred Rs 9.26 crore (December 2005 to September 2006) to the executing agency Construction and Design Services UP Jal Nigam, Gautam Budh Nagar. The project was not implemented till February 2007 due to poor planning and non availability of the required landfill site.

#### 2.6.3.8 Avoidable expenditure on carcass plant

GOI approved (March 1995) establishment of a modern carcass By-products utilization centre in Ghaziabad on priority basis at an estimated cost of Rs 2.70 crore to be shared between GOI (Rs 2.16 crore) and GOUP/ NN (Rs 0.54 crore). GOI released its share between March 1995 and March 1998. NN Ghaziabad invited tenders for establishment of the plant in 1996 and tenders received up to December 1996 were sent to Government of Uttar Pradesh Urban Development Department in December1997 for acceptance. The committee set up by the department accepted the lowest tender quoted by M/s Food Processing Equipment Company (contractor) at Rs 1.67 crore in May, 1998 and directed NN to execute agreement within 15 days of the date of acceptance of tender. The agreement was executed in September, 1998

without any penalty clause for commissioning of the plant. Due to delay in import (December 1999) of plant and machinery by the firm, NN had to pay additional custom duty of Rs.15.16 lakh on account of custom duty hike. The installation and commissioning of plant was made at a cost of Rs.2.38 crore in May, 2000 after a delay of one year of its stipulated date (May, 1999). In the absence of any penalty clause in the agreement, no penalty could be imposed on the firm, besides payment of additional custom duty of Rs 15.16 lakh by the NN.

#### 2.6.3.9 Functioning of illegal slaughter houses

Modernization of existing slaughter houses was also emphasized in the Rules. In NN Ghaziabad, illegal slaughterhouses were being run in open places. These open slaughterhouses were potent hazards for nearby Air Force station besides causing environmental pollution. No action was taken for modernization of existing slaughter houses in the NN till February 2007. Although the GOI approved (July 1998) a project amounting to Rs 8.96 crore for establishing a modern slaughterhouse at Ghaziabad on priority basis with assistance of GOI and GOUP/NN in the ratio of 50:50, it was yet to be established (February 2007 due to non approval of the project by NN's board. Even the existing slaughter house being run by the NN was situated in densely populated area and lacked basic facilities like electricity, waste disposal and over all hygiene/ sanitation condition was not following prescribed safety/ health norms.

#### 2.6.4 Bio medical waste

#### 2.6.4.1 Disposal of bio medical waste

(i) Bio medical waste comprises of infectious organic and pathological waste, needles and other sharp instruments, discarded medicines and cytotoxic drugs generated during diagnosis, treatment, immunization of human beings and animals or research activities in the production or testing of biological. Institutions generating biomedical waste include hospitals, nursing homes, veterinary institutions, animal houses, clinical laboratories, etc. As per information collected in June 2005 and March 2007 from UPPCB, total

biomedical	waste	generated	and	their	treatment	in
211 ULBs <sup>#</sup> of	the State w	ere as under:-				

Year	Number of	Bio	medical	Bio	medical	Untreated	bio	Untreated	
	hospital/nur-	waste	generated	waste	treated per	medical	waste	bio medical	
	sing homes	per	day	day		per	day	waste.	
		(in metric ton )		(in metric ton )		(in metric ton)		(in percent)	
2004-05	3045		32	7		25		78.13	
2005-06	3320	33.76		8.9		24.86		73.64	
Untreated	Untreated biomedical waste was being mixed with MSW without proper								

treatment. Inadequate treatment and improper handling and management of biomedical waste cause health risk to health care personal, waste workers and inmates of the institutions and this also is a potential environmental hazard.

(ii) NN Lucknow installed (November 2000) an incinerator plant at a cost of Rs 24.36 lakh having capacity 75 Kg / hour for processing of biomedical waste. The plant was processing only 50 Kg / hour biomedical waste as its one burner was out of order since July 2003 which was repaired after long delay in March 2005. Out of 394 hospitals / nursing homes, 334 were registered with NN's incinerator plant. Incinerator charges of Rs 25.92 lakh was yet to be recovered by NN, Lucknow from 266 hospitals / nursing homes as of February 2007. Thirty hospitals/ nursing homes were not providing their biomedical wastes to NN for processing which was being disposed off by mixing with domestic waste. Besides, the incinerator plant installed by the NN was running without scrubber (pollution control device), causing environmental pollution as of June 2006. However, it was installed in July 2006.

(iii) In Gorakhpur, 308 hospitals/ nursing homes generated 1500 Kg biomedical waste per day. The city had no incinerator /suitable common disposal facility for the treatment of the biomedical waste. This hazardous waste was mixed with MSW and disposed off without its treatment in a scientific manner causing health problems and environmental pollution. However, the NN entered (May 2005) into an agreement with a firm to install an incinerator but progress could not be made till February 2007. NN Ghaziabad had no incinerator of its own. However, there were two incinerators installed by private parties in which bio medical wastes generated by 101out of 142 hospitals/ nursing homes were being treated.

<sup>&</sup>lt;sup>#</sup> ULBs having one lakh and above population.

As per information collected (February 2007) from UPPCB, 1253 out of 3320 hospitals/ nursing homes in 211 ULBs<sup>#</sup> of the State had neither their own treatment facilities nor were the members of Common Bio Medical Waste Treatment Facility (CBWTF). BMW generated by these hospitals/nursing homes were being disposed off without treatment.

#### 2.7 Institutional strengthening

Environmental/ Public Health Engineers were required to be posted in cities having population more than one lakh for effective sanitation and waste management. GOUP agreed (January 2005) to create the post of Environmental Engineers in NNs to be filled on priority basis either by direct recruitment or on deputation. But no Environmental Engineers were posted till February 2007 in the test checked NNs.

#### 2.8 Management information system

Municipal SWM department have to collect certain relevant information to have an overall idea of the prevalent situations regarding sanitation and SWM for taking corrective measures, proper planning for future and to assess performance of every one involved in SWM services. Computerization of such information helps management for day to day monitoring of MSW. Thus, management information system (MIS) plays an important role for effective management. However, MIS was not introduced in any one of the NNs test checked.

#### 2.9 Monitoring

NNs were liable to implement the provisions including infrastructure development required for compliance of different parameters laid down in MSW Rules. Monitoring for enforcement of the provisions of the Rules in each NN of the state was to be carried out by GOUP. No effective and efficient monitoring was conducted by GOUP except issuance of instructions/ orders from time to time. Thus, this service was poorly performed and MSW Rules were still not implemented to the desired level by the NNs test checked, resulting in problem of health, sanitation and environmental degradation. Further, no provision was made for fixing accountability in case of non-adherence of instructions/ orders issued for its enforcement.

<sup>&</sup>lt;sup>#</sup> ULBs having one lakh and above population.

#### 2.10 Recommendations

The Nagar Nigams should:

- Deploy sweepers according to norms/ requirement for regular sweeping.
- Evolve adequate control over sweepers for efficient/ effective sweeping.
- Evolve adequate system for primary collection and clearance of waste daily.
- Provide coloured bins to ensure segregation of the MSW at source into bio- degradable, recyclable hazardous etc as well as secondary collection centers.
- ✤ Replace open storages by covered storages.
- Ensure optimum utilization of fleet of vehicles for transportation of MSW.
- Ensure development of landfill site identified by Development Authorities.
- ✤ Dispose off MSW after treatment as per MSW Rules.
- ✤ Take adequate measures for institutional strengthening.
- ✤ Introduce management information system for strict monitoring.

#### 2.11 Response of Government

The above points were referred to the Government of Uttar Pradesh in January, 2006; reply was awaited (October 2007).

### CHAPTER III

### AUDIT OF TRANSACTIONS

## 3.1 Unauthorized possessions on Nagar Nigam's land valued at Rs. 408.01 crores.

(A) As per the laws of the Nagar Nigam, the land given by the Government or acquired through gift or purchase or by any other means will remain under the direction, control and management of the Nagar Nigam. Land given to the farmers on lease has to be physically verified after ensuring the renewals from time to time and reconciling the same with the Revenue records.

Scrutiny of the records of the Estate department of Nagar Nigam Allahabad (July 2005) revealed that on the agricultural land measuring 432 Bigha 10 Biswa situated at mauza Kareli, the name of Municipal Board (Nigam) was recorded as owner and the names of farmers were recorded as leasee in the Revenue records till the year 1359 FASLI (year 1952) but there after the name of Nigam was removed from revenue records. This happened due to improper maintenance of land register, non reconciliation with revenue records and absence of physical annual verification by the Nigam. On being pointed out by audit the name of Nagar Nigam was restored as owner in revenue records (March 2007) but the possession has not been obtained so far. The unauthorized possession of Nigam's land was as under:-

S	S1.	Occupier's name in present Khatauni	Rakba	(area)	Value* (Rs.
1	No.		Bigha	Biswa	in crores)
	1.	Uttar Pradesh Awas Vikas Parishad	207	15	125.23
	2.	Uttar Pradesh Government	17	17	12.80
	3.	Other farmers	206	18	125.17
		Total	432	10	263.20

The unauthorised possession of Nigam's land valued at Rs. 263.20 crores as per the circle rate was allowed due to negligence of Nagar Nigam, Allahabad.

In reply it was stated (July 2007) that the matter for departmental action was under consideration.

(B) Scruitiny (August 2004) of records of Nagar Nigam (NN), Meerut revealed that 636738 square mt. of the NN's land valuing Rs. 144.81 crore was unauthorisedly occupied by Meerut Development Authority and Uttar

<sup>\* @</sup> Rs. 60.50 lakh per Bigha (Rs. 2000/- per sqr yard).

Pradesh Avas Vikas Parishad since 1987 (Appendix-VI). The unauthorized encroachments on NN land continued to remain undetected for more than fifteen years as neither the records relating to the assets owned by the NN were maintained nor verification were carried out from the revenue records periodically.

In reply to an audit query, the NN stated that the unauthorized possession of NN land came to notice only during September 2002 through Meerut Development Authority which intimated that the land in question was used for construction of housing colonies. It was established from the reply that there was no mechanism in the NN to take the care of its properties and save them from the encroachments and unauthorized occupation.

The matter was referred to the Government (July 2006), reply is awaited.

### 3.2 Unfruitful expenditure of Rs. 50.00 lakh on incomplete work.

State Government sanctioned interest free loan of Rs. 50.00 lakh from Revolving fund to Nagar Palika Parishad, Basti for water drainage from inundated area of Basti city (December 2001). The construction work was entrusted to the Irrigation Drainage Division, Basti (IDDB). The District Magistrate and Executive Officer was directed to ensure the quality and timely completion of work. The IDDB prepared the estimate (September 2002) of Rs. 36.70 lakh for Dakshin Darwaza to Bus Stop Basti (1.40km and 1 culvert) and Rs. 29.42 lakh for Shiva colony to District Hospital Basti (0.95km and one culvert). Both the drains were to be connected with the main drainage existing system. The IDDB was provided Rs. 50.00 lakh by the Parishad (September 2002) to execute the work.

Scrutiny of records revealed that the construction work was incomplete (May 2005) after incurring an expenditure of Rs. 31.57 lakh on construction of drainage from Dakshin Darwaza to Bus Stop, Basti (1.30km. drainage with one culvert) and Rs. 18.43 lakh on the construction of drainage from Shiva colony to Hospital Basti (0.81km with 2 culvert). The incomplete drainages could not be used for water extraction and the expenditure of Rs.50.00 lakh proved unfruitful.

The department stated in reply that the work could not be completed for want of fund and now it would be completed by the Parishad itself from its own resources. The reply was not tenable as the Nagar Palika Parishad was well aware of the paucity of fund at the time of the commencement of works and thus responsible to arrange the extra funds to meet out the requirement during the construction period.

Thus failure of N.P.P. Basti in arranging the funds well in time had rendered the expenditure of Rs.50.00 lakh as unfruitful.

The matter was referred to the Government (May 2006), reply was awaited.

# 3.3 Outstanding liabilities of Rs. 22.47 crore due to non credit of Provident Fund, Pension Contribution and Gratuity.

Amount of subscription/recovery of provident fund and pension contribution of non-centralized employees made from the pay of the employees were to be credited into the concerned employees accounts and pension account every month and deposited in the scheduled bank.

Scrutiny of records revealed that Rs. 22.32 crore towards contribution of provident fund and pension contribution relating to the period from 1994 to 2005 were not credited to the concerned accounts. A sum of Rs. 0.15 crore as gratuity was also not paid to the retired/deceased employees. The details are as under:-

	crore)

Name of Unit	Item	Amount	Period for which recovery of PF and pension contribution not credited	Interest upto March 2006
Nagar Nigam Kanpur	Provident Fund	16.42	in accounts Upto Mar 2004	2.73
Nagar Nigam Allahabad	Provident Fund	04.06	Upto Dec 2002	1.17
Nagar Palika Parishad Sitapur	Provident Fund	00.57	Upto Feb 2005	0.05
Nagar Panchayat Jasarana, Firozabad	Provident Fund	00.16	Upto Jan 1997	0.21
Nagar Panchayat Khaga, Fatehpur	Provident Fund	00.13	Upto Oct 2002	0.04
Nagar Palika Parishad Sitapur	Pension Contribution	00.98	November 1994 to January 1998	
Nagar Palika Parishad Mau	Gratuity to retired/deceased employees	00.15	March 1984 to December 2003	
Total		22.47		4.20

The concerned NN,NPP and NP stated that the amount could not be deposited in the account of the concerned employee due to paucity of funds. The reply was indicative of the fact that the recoveries made from salaries of the employees unauthorizedly diverted and spent elsewhere. The matter was referred to the Government (May 2006), reply was awaited.

#### 3.4. Loss of revenue Rs. 12.24 lakh due to non/short levy of stamp duty

As per the Indian Stamp Act 1899 (as amended), stamp duty should be levied @ 80/- per thousand on agreement of contracts.

In 6 Nagar Palika Parishad and 7 Nagar Panchayat test checked, though several contracts were awarded during 2001-05 for various purposes, agreement were not made on stamp paper of required amount resulting in the loss of revenue amounting to Rs. 12.24 lakh due to non/short levy of stamp duty (Appendix VII).

#### 3.5. Non adjustment/recovery of advance amounting to Rs. 8.54 crore.

Temporary advances made to individuals were required to be adjusted by the end of each financial year in which they were made. The recovery of unadjusted advances with interest from the employees concerned should be made.

Work advance amounting to Rs. 8.54 crorer in 3 Nagar Nigam's and 4 Nagar Palika Parishad's remained unadjusted till date. The interest amount on these outstanding advances works out to Rs. 3.84 crore as under:-

(Rs. in lakh)

Name of Unit	1 to 5 (Years)	5 to 10 (Years)	10 to 15 (Years)	15 to 20 (Years)	More than 25 (Years)	Total	Interest @ 10% p.a.
N.N., Gorakhpur	285.19	52.16	56.64	91.78	7.20	492.97	301.67
N.N., Ghaziabad	285.97	4.66	0	0	0	290.63	58.53
N.N., Allahabad	33.76	10.88	2.50	0	0	47.14	10.83
N.P.P. Sitapur	3.26	2.00	0.49	0	0	5.75	3.22
N.P.P.Charkhari (Mahoba)	1.80	0.59	0.08	0	0.78	3.25	1.39
N.P.P. Sultanpur	6.61	0.15	0.18	1.87	0	8.81	5.96
N.P.P. Basti	4.84	0.96	0	0	0	5.80	2.42
Total	621.43	71.40	59.89	93.65	7.98	854.35	384.02

This indicates that the internal control in these ULBs were inadequate. The possibility of recovery of older advances is very remote as some officials might have retired/expired/transferred to other offices. Action to adjust/recover/write off the advances needs to be initiated and monitoring mechanism strengthened to ensure speedy adjustment/recovery. Irrecoverable amounts, if any, need to be written off by the State Government.

Matter was referred to the Government (June, 2006). Reply is awaited.

#### 3.6. Unfruitful expenditure of Rs. 26.64 lakh.

On the basis of assessment report (January 1997 Projects worth Rs.1.09<sup>•</sup> crore for three schemes\* were approved (1999-2000) under centrally sponsored scheme of Integrated Development of Small and Medium Towns for development of Nagar Panchayat, Kemari District Rampur by Government of India. As per the assessment report, implementation of the proposed scheme was to meet the immediate requirement of the town in terms of commercial, transportation and civil problems besides being economically viable.

Scrutiny of records (Oct 2005) revealed that the estimate of Rs.65.38 lakhs was prepared under commercial schemes for construction of 83 shops and 2 Godowns without making an assessment of the viability of these projects and also detailed survey of the site. The first installment of Rs.26.66 lakh (Rs.16.00 lakh from Central Government and Rs.10.66 lakh State contribution) was released in April 2001. The second installment of Rs.53.33 lakh (Rs.32.00 lakh of Central Government and Rs.21.33. lakh of State Government) was released in March 2004. The Nagar Panchayat constructed (February 2003) 39 ground floor shops at a total cost of Rs 26.64 lakh on Milak Bilaspur road opposite Panchayat office. No work was taken up under the two other schemes. It was also noticed that against the 39 constructed shops, offers for only 10 shops were received. However these 10 shops could also not be allotted as these were constructed within the PWDs road width of Milak Bilaspur road. No shops could therefore be allotted and all were lying vacant resulting in a loss of rent Rs.3.60 lakh up to September 2005.

Financing Pattern was from Government of India Rs. 48.00 lakh, State Government Rs. 32.00 Lakh and Financial Institution Rs. 28.76 lalk.

<sup>\*</sup> Commercial schemes, Traffic and Transportation schemes, Miscellaneous scheme.

Thus lack of proper planning, without assessing the economic viability of the scheme had resulted in the expenditure of Rs.26.64 lakh remaining as unfruitful, besides a rent loss of Rs.3.60 lakh.

The matter was referred to the Government (August 2006), reply was awaited.

Allahabad **The**  (Tara Chand Chauhan) Deputy Accountant General Local Bodies

Countersigned by

Allahabad **The**  (Narendra Singh) Principal Accountant General (Civil Audit) Uttar Pradesh

### Appendix-I

(Reference: Chapter-I para 1.10 Financial position

#### FINANCIAL POSITION OF NAGAR NIGAMS

Year 2004-05

						(R	s. in lakh)
SI. No.	Name Of Unit	District	ОВ	Receipt	Total	Exp	СВ
1	Allahabad	Allahabad	784.74	4601.84	5386.58	3576.77	1809.81
2	Ghaziabad	Ghaziabad	1628.34	6471.27	8099.61	7043.11	1056.50
3	Gorakhpur	Gorakhpur	1048.47	3430.00	4478.47	3376.55	1101.92
4	Lucknow	Lucknow	6298.91	12114.45	18413.36	11692.96	6720.40
5	Meerut	Meerut	798.36	5114.00	5912.36	4694.88	1217.48
		Total	10558.82	31731.56	42290.38	30384.27	11906.11

Appendix-II

(Reference: Chapter-I para 1.10 Financial position

### FINANCIAL POSITION OF NAGAR PALIKA PARISHADS

Year 2004-05

(Rs. in lakh)

SI.						(113	
No.	Name Of Unit	District	ОВ	Receipt	Total	Ехр	СВ
1	Achhnera	Agra	37.78	86.98	124.76	110.37	14.39
2	Atmadpur	Agra	22.62	64.64	87.26	71.49	15.77
3	Samshabad	Agra	61.03	139.83	200.86	163.78	37.08
4	Mubarakpur	Azamgarh	52.93	271.24	324.17	211.53	112.64
5	Balia	Balia	343.53	694.75	1038.28	503.56	534.72
6	Basti	Basti	35.68	409.79	445.47	339.07	106.40
7	Faizabad	Faizabad	97.96	628.31	726.27	562.12	164.15
8	Sandi	Hardoi	33.71	103.56	137.27	122.34	14.93
9	Sandila	Hardoi	38.79	169.97	208.76	187.46	21.30
10	Khalilabad	Khalilabad	48.10	206.8	254.90	192.56	62.34
11	Gola Gokaran	Lakhimpur Kheri	114.80	251.32	366.12	232.57	133.55
12	Charkhari	Mahoba	19.77	100.97	120.74	96.25	24.49
13	Mau	Mau	83.42	808.27	891.69	621.38	270.31
14	Gopiganj	Sant Ravidas Nagar	27.66	64.12	91.78	76.11	15.67
15	Sitapur	Sitapur	83.17	585.95	669.12	505.64	163.48
16	Sultanpur	Sultanpur	143.50	385.75	529.25	446.92	82.33
	Total		1244.45	4972.25	6216.70	4443.15	1773.55

Appendix-III (Reference: Chapter-I para 1.10 Financial position

### FINANCIAL POSITION OF NAGAR PANCHAYATS

Year 2004-05

		16	ai 2004-05				
						•	s. in lakh)
SI.No.	Name Of Unit	District	ОВ	Receipt	Total	Exp	СВ
1	Dayalbagh	Agra	23.58	24.50	48.08	15.65	32.43
2	Shwamibagh	Agra	0.31	0.00	0.31	0.00	0.31
3	Handia	Allahabad	53.95	65.41	119.36	71.74	47.62
4	Lalgopal Ganj	Allahabad	34.63	82.19	116.82	68.97	47.85
5	Mauaima	Allahabad	14.29	65.87	80.16	37.33	42.83
6	Phoolpur	Allahabad	26.94	39.99	66.93	42.99	23.94
7	Shankargarh	Allahabad	20.19	25.70	45.89	25.69	20.20
8	Azamatgarh	Azamgarh	7.48	67.55	75.03	26.48	48.55
9	Nizamabad	Azamgarh	19.12	33.17	52.29	38.68	13.61
10	Jarwal	Bahraich	22.65	41.52	64.17	38.58	25.59
11	Risiya	Bahraich	78.67	23.29	101.96	65.19	36.77
12	Bisarat Ganj	Bareilly	13.28	24.17	37.45	41.58	-4.13
13	Meerganj	Bareilly	5.41	60.85	66.26	24.66	41.60
14	Richchha	Bareilly	23.03	52.54	75.57	43.84	31.73
15	Shergarh	Bareilly	28.19	30.48	58.67	0.00	58.67
16	Gosainganj	Faizabad	10.28	64.41	74.69	46.58	28.11
17	Khaga	Fatehpur	12.04	15.30	27.34	26.40	0.94
18	Fariha	Firozabad	15.60	20.77	36.37	25.77	10.60
19	Jasrana	Firozabad	24.16	24.71	48.87	16.40	32.47
20	Sadat	Ghazipur	6.88	25.29	32.17	22.75	9.42
21	Saidpur	Ghazipur	7.61	64.31	71.92	60.72	11.20
22	Kheta Sarai	Jaunpur	36.65	107.05	143.70	99.14	44.56
23	Zafarabad	Jaunpur	9.33	29.28	38.61	34.81	3.80
24	Gosainganj	Lucknow	0.00	0.00	0.00	0.00	0.00
25	Mahona	Lucknow	1.55	60.16	61.71	11.76	49.95
26	Kachhwa	Mirzapur	7.75	56.30	64.05	38.58	25.47
27	Kemari	Rampur	83.14	87.44	170.58	28.64	141.94
28	Shahabad	Rampur	54.48	85.76	140.24	104.74	35.50
29	Gyanpur	Ravidasnagar	6.78	43.63	50.41	27.98	22.43
30	Ikauna	Shrawasti	27.33	52.91	80.24	70.59	9.65
31	Kadipur	Sultanpur	0.00	0.00	0.00	0.00	0.00
32	Gangapur	Varansi	21.76	37.66	59.42	25.54	33.88
		Total	697.06	1412.21	2109.27	1181.78	927.49

### Appendix-1V

### (Paragraph Number – 2.6.2.2; Page Number - )

### Irregular expenditure on deployment of sweepers on agreement

(Rs in crore)

Year	NN Lucknow	NN Ghaziabad
2001-02	0.64	1.87
2002-03	1.04	2.49
2003-04	1.77	2.99
2004-05	2.05	3.88
Total	5.50	11.23

## Appendix-V

### (Paragraph Number -2.6.3.3; Page Number - )

### **Transportation of MSW**

Name of NNs	Type of vehicles	Number of	Capacity of	Number of	Total MSW
		vehicles	vehicles	trips per	transporting
		used	(in M ton)	day	capacity per day
					(in M ton)
Lucknow	Tata Tiper	18	6	6	648
	(1210,1612,1613)				
	Tata Tiper (709)	6	4	7	168
	Tata Tiper (2516)	8	10	4	320
	Tata Tiper (207)	3	2	12	72
	Lee Land Tiper	10	6	6	320
	Tractor Trolly	11	2	3	66
	Dumper Placer	3	2	4	24
	Refused Container	4	10	4	160
	Vikram	42	1	4	168
				Total	1986
Gorakhpur	Tiper	8	6	5	240
	Tractor Trolly	16	2	4	128
	Dumper Placer	2	4.5	12	108
	Refused Container	3	10	3	90
		•	•	Total	566
Ghaziabad	Tiper	18	5	5	450
	Dumper Placer	16	4.5	6	432
	Tractor Trolly	27	2.5	3	202.50
	Refused Container	4	6	2	48
				Total	1132.50

## Appendix-VI

### (Reference Para 3. 1(B); Page no 27)

### List of schemes of Nagar Nigam Meerut

Sl.No.	Name of Agency	Name of Scheme	Area (Sq.	Cost (Rs. in
			mt.)	crore)
1.	Meerut Development	Shatabdi Nagar	225750	72.11
	Authority	-		
2.	Do	Pallav Puram	52260	11.68
3.	Do	Ganga Nagar	221460	33.68
4.	Do	Raksha Puram	4660	0.64
5.	Uttar Pradesh	Shastri Nagar Scheme	48270	15.69
	Housing and	No. 3		
	Development Board			
6.	Do	Shastri Nagar	46430	6.04
		Scheme No. 7		
7.	Do	Jagriti Bihar Scheme	35720	4.64
		No. 6		
8.	Do	Mangal Pandey Nagar	2188	0.33
		Scheme		
		Total	636738	144.81

### Appendix -VII

## (Reference para no 3.4; page no 29) Loss of revenue Rs. 12.24 lakh due to non/short levy of Stamp duty

				(Amount in Rs.)				
S1.	Name Of Unit	District	Year	Tender Value Of	Requai- red Stamp	Deposi- ted	Loss Of	
No.	Name Of Omt	District	I Cal	Lease	Duty	Stamp	Stamp	
1	Fariha (NP) <sup>4</sup>	Firozabad	2004-05	222000	17760	4500	13260	
2	Jasrana (NP)	Firozabad	2004-05	124000	9920	0	9920	
3	Sadat (NP)	Gazipur	2003-04	48260	3861	0	3861	
4	Kachhawa (NP)	Mirzapur	2003-04	185000	14800	0	14800	
5	Shahabad (NP)	Rampur	2002-05	3283400	92256	100	92156	
6	Nizamabad (NP)	Azamgarh	2003-05	1305000	104400	12450	91950	
7	Phoolpur (NP)	Allahabad	2003-04	881000	88050	0	88050	
8	Gopiganj (NPP) <sup>5</sup>	Sant Ravidas Nagar	2001-04	3492684	279895	0	279895	
9	Mau (NPP)	Mau	2003-04	4500000	360000	340000	20000	
10	Mubarkpur (NPP)	Azamgarh	2004-05	1053000	84240	20	84220	
11	Achhanera (NPP)	Agra	2003-05	1160000	92800	20000	72800	
12	Charkhari (NPP)	Mahoba	2001-05	2760000	202800	800	202000	
13	Ballia (NPP)	Ballia	2003-05	3235000	258800	8000	250800	
			22249344	1609582	385870	1223712		

 <sup>&</sup>lt;sup>4</sup> Nagar Panchayat (NP)
<sup>5</sup> Nagar Palika Parishad (NPP)