CHAPTER-VI: STAMP DUTY AND REGISTRATION FEES

6.1 Introduction

The Indian Stamp Act, 1899 (IS Act) prescribes the rates of Stamp Duty (SD) in respect of bills of exchange, cheques, promissory notes, bills of lading, letters of credit, policies of insurance, transfer of shares, debentures, proxies and receipts as specified in Entry 91 of List-I (Union list) of the Seventh Schedule to the Constitution of India. The States are empowered under Entry 63 of List-II (State list) of the Seventh Schedule to the Constitution of India to prescribe the rate of SD on instruments other than the instruments specified in Entry 91 of Union list. Receipts from the SD and RF in the state of Chhattisgarh are regulated under the Chhattisgarh Stamp Rules, 1942, Registration Act, 1908 and rules made there under. The SD is leviable on market value of the instruments executed, at the rates prescribed from time to time in the IS Act 1899 and Registration Fees (RF) is payable at the rates prescribed in the Registration Act, 1908.

SD is leviable on instruments evidencing transactions on conveyance of properties by sale, exchange, gift, partition, release etc. The Stamp Act is a fiscal law enacted under the state policy to ensure payment of SD on certain executed instruments. The Stamp Act's objective is to collect revenue for the State by levying SD on instruments, penalise acceptance of an irregularly stamped document on instruments evidence, and provide prosecution in case of evasion of SD.

6.2 Functions of the Department

Commercial Tax (Registration) Department is responsible for collection of SD and RF and the Department discharges its duties through the Registration Offices situated in the State. On presentation of instruments for registration, the Registering Authority verifies whether these were presented within four months of date of execution, duly stamped under IS Act, 1899, and RF was collected according to the prescribed table of fees.

The Department is responsible for facilitating sale of Stamp papers through the authorised Stamp vendors. Since the advent of e-Stamping in the State with effect from December 2013, executants can pay SD at Authorised Collection Centres (ACCs) located at Registration Offices and other centers. These ACCs collect SD on behalf of Stock Holding Corporation of India Limited (SHCIL), which acts as a Central Record Keeping Agency (CRA). The ACCs, after receiving payment of SD, issue a Certificate of payment of SD to the executants on the basis of which, the instrument is presented to Registering Officer for registration. The appointment of CRA and terms and conditions of their engagement are governed by Chhattisgarh Stamp (Payment of duty by means of e-Stamp Certificate) Rules, 2016.

In order to have transparency and fair registration process, the Government of Chhattisgarh launched *e-Panjiyan* system in the State with effect from February 2017 in Sub-Registrar Offices (SROs) with a designated procedure for pre-registration of executants, filing of declaration of property details by self,

identification of the parties involved in transactions by capturing their biometric data, scanning of the instruments, and its storage etc.

6.3 Organisational structure

Secretary, Commercial Tax (Registration) Department is the Head of the Department at the Government level. Inspector General of Registration cum Superintendent of Stamps (IGR & SS) is the Head of the Department, and responsible for general superintendence of registration offices in the State. Dy. Inspector General of Registration (Dy. IGR) acts as an inspecting officer of Registration offices and is the ex-officio convener of the Central Valuation Board. Sub Registrar (SR) is the registering authority responsible for registration of the documents. In case the value of the subject matter is not set forth correctly in any document, the SR may refer the matter to District Registrar (DR) as per Section 47-I (A) of IS Act, 1899.

DR is also responsible for overall control of SROs under his jurisdiction. Under various provisions of Registration Act, 1908, the DR has the power to inspect the office of SR and to ensure that sufficient arrangements have been made in the Registration Offices for convenience of the executants in registering the instruments, and safeguard the Government revenues. The organisational set up of the Department is given in **Chart 6.1**:

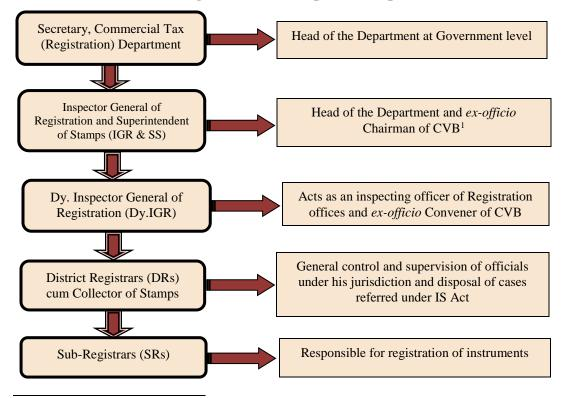
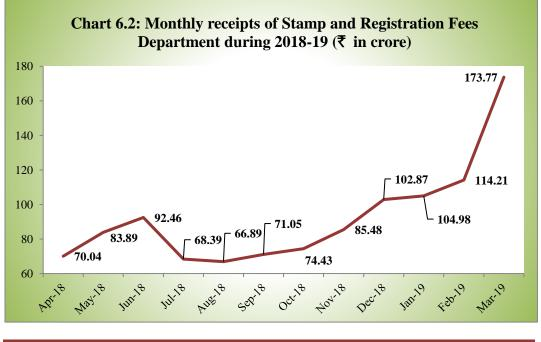


Chart 6.1: Organisational set up of the Department

¹ Central Valuation Board constituted under Rule 3 of Chhattisgarh Preparation and Revision of Market Value Guidelines, 2000 is responsible for approving the proposals of market value rates received from DVCs.

Receipts from the Commercial Tax (Registration) Department have been declining during the last two years 2017-19 and stood at ₹ 1,108.46 crore during 2018-19, which was a reduction of (-) 7.43 *per cent* over the previous year. While the budget estimates with regard to the receipts of the Department have been ambitious, the actual receipts have fallen short of expectations significantly. The Department contributed 3.80 *per cent* of the State's own revenue, and 1.70 *per cent* of the total revenue² of the State during 2018-19. During the Exit Conference, Secretary stated (August 2020) that the shortfall in registration of documents, non-registration of higher value documents, and exemptions granted by Government from time to time.

There was a wide variation in Registration Department receipts across the months during 2018-19 with August 2018 accounting for the minimum receipts of the year at \gtrless 66.89 crore (6.03 *per cent*) and March 2019 accounting for the maximum receipts at \gtrless 173.77 crore (15.68 *per cent*) of the total receipts of \gtrless 1,108.46 crore for the year, as can be seen from **Chart 6.2** given below:



6.4 **Results of Audit**

During the year 2018-19, two units³ of the Department were covered in compliance audit and a performance audit of assessment, levy and collection of SD and RF was carried out.

Performance audit of 'Levy and collection of SD and RF' had earlier featured in the Audit Report of the Government of Chhattisgarh for the year ended 31 March 2013. The Report brought out irregularities and issues of non-compliance involving an amount of \gtrless 80.40 crore, and included recommendations on various issues for

² Includes State's own revenue, Grants-in aid, share of net proceeds of divisible Union taxes and duties.

³ SROs, Bilaspur and Raipur

taking remedial action. The Public Accounts Committee (PAC) of the State Legislature in its meetings held in October 2015, May 2017 and August 2017 discussed the findings of this Report. The Department accepted non-realisation of SD of \gtrless 67.63 crore mentioned in the Report; however, it recovered only \gtrless 20 lakh as of November 2020. The Department stated (January 2018) that based on the recommendations of the PAC, it had issued instructions to inspect documents of Registration offices, Banks, Local Bodies, Public offices, etc. to all DRs-cum-Collectors of Stamps. Department also directed DRs to provide information relating to the inspections carried out by them; information in this regard is awaited.

6.5 Performance Audit of Assessment, levy and collection of Stamp Duty and Registration Fees

6.5.1 Audit objectives

Performance Audit of Commercial Tax (Registration) Department was conducted to ascertain:

• Whether the system of levy and collection of SD and RF was adequate, effective, and efficient to safeguard Government revenue.

• Whether Market Value Guidelines prepared by the Department for valuation of movable and immovable properties were adequate and have been applied effectively for valuation of properties.

• Whether planning and implementation of the IT system was appropriate to meet the objectives of computerisation of the activities of the Department.

6.5.2 Audit criteria

Audit findings were benchmarked against the criteria sourced from the following:

- Indian Stamp (IS) Act, 1899;
- Registration Act, 1908;
- Chhattisgarh Stamp Rules, 1942;
- Chhattisgarh Registration Rules, 1939;
- Chhattisgarh Stamp (Payment of Duty by means of e-stamp certificate) Rules, 2016;
- Chhattisgarh Preparation and Revision of Market Value Guideline Rules, 2000;
- Chhattisgarh Prevention of Under-Valuation of Instrument Rules, 1975;
- Chhattisgarh Upkar Adhiniyam, 1982;
- Chhattisgarh Municipalities Act, 1961;
- Chhattisgarh Panchayati Raj Adhiniyam, 1993 and
- Notifications/orders issued by the Government/Department from time to time

6.5.3 Audit scope and methodology

Performance audit was carried out between July 2019 and March 2020 and covered the relevant activities and functioning of the Department during the period 2014-19. Audit methodology involved scrutiny of records in the offices of IGR & SS and five⁴ Sr. DROs/DROs (out of 21), 25⁵ SROs (out of 98), selected on the basis of simple random sampling method. Besides, the offices of the Registration Department, relevant records of other public offices⁶ *viz*. Municipal Corporations/Councils, Dy. Director, Fisheries, Registrar of Companies (RoC)-cum-Official Liquidator etc. related to the sampled DROs were also examined to verify that the DRs had carried out the inspections of public offices under their jurisdiction and to gain assurance that the documents accepted by public officers were duly stamped, and the documents requiring compulsory registration duly registered in the SROs.

Audit methodology also included scrutiny of deeds and verification of ancillary records maintained in the SROs, case files in DROs, scrutiny of files at IGR & SS office, and a review of computerisation of the registration process in the Department. Files/records pertaining to finalisation of the Service Provider (SP) for *e-Panjiyan*⁷, analysis of the data relating to the deeds registered in all the SROs during the period between May 2017 and September 2019 and the operation of application software were also scrutinised. Data was analysed using Computer Assisted Auditing Techniques (CAATs) viz. MS Access and MS Excel.

During the period 2014-15 to 2018-19, 7,47,246 deeds were registered in the 25 test checked SROs. Out of these, 36,376 cases were selected and scrutinised.

Entry conference was held in September 2019 with Secretary, Commercial Tax (Registration) Department wherein audit objectives, scope, criteria and methodology were discussed.

Draft audit findings were forwarded to the Government on 20 May 2020, and the replies of the Government were discussed in the Exit Conference held on 26 August 2020. The replies of the Government have been suitably incorporated in the Report.

6.5.4 Audit findings

State Government formulated 'Chhattisgarh Preparation and Revision of Market Value Guidelines Rules, 2000' in July 2000 and constituted three Committees *viz*. Central Valuation Board (CVB) at Department level, District Valuation Committee (DVC) at district level, and Sub District Valuation Committee (SDVC) at Sub Division level. The SDVC collects and compiles data pertaining to property values, analyses the data, and forwards it to the concerned DVC. The DVC collects information on property values, property trends, compiles primary data along with

⁴ Bilaspur, Dhamtari, Durg, Raigarh and Raipur.

⁵ Abhanpur, Ambikapur, Balodabazar, Bemetara, Bhilaigarh, Bilaspur, Bilha, Dhamtari, Dongargarh, Durg, Ghargoda, Jagdalpur, Janjgir, Kabirdham, Korba, Kurud, Patan, Raigarh, Raipur, Rajim, Rajnandgaon, Ramanujganj, Sarangarh, Surajpur and Tilda.

⁶ Officer who accepts documents in his official capacity

⁷ The computerised application developed for registration of documents in the Department

existing data to fix the provisional values, and after approval of CVB, issues the market value guidelines for different areas. The CVB approves the clauses for determination of market value and rates of properties.

Further, as per Rule 6 of the Rules, ibid, the DVC shall take into account the established principles of valuation mentioned in Rule 5 of Chhattisgarh Prevention of Under-valuation of Instruments Rules, 1975 and other factors which it may deem necessary while calculating the values of immovable properties.

6.5.4.1 Inadequacies in preparation of Market Value Guidelines

Adherence to due procedure for preparation of market value guidelines by the SDVCs/DVCs could not be ascertained due to absence of documentary evidence regarding collection/exploration of market rates

Audit noticed in all test checked SROs/DROs absence of documentary evidence regarding collection and compilation of data pertaining to property values. Further, minutes of meeting of SDVCs and DVCs for finalisation of guidelines rates were not available in respect of SDVC, Bilaspur, Bilha and Tilda for the years 2014-15 to 2018-19. Therefore, Audit could not ascertain whether SDVCs/DVCs had followed the due procedure in preparing the guidelines rates.

After computerisation of the registration process, the data relating to previous transactions in a locality could have been captured and analysed to gauge the market values of properties. However, the Department did not make persuasive attempts to develop a facility in the *e-Panjiyan* System for capturing the data on trend of market value, as discussed in the succeeding paragraphs of this Report.

During the Exit Conference, Secretary accepted the observation and stated (August 2020) that there is a laid down procedure for preparing market value guidelines at SDVC, DVC and CVB level, and that, a Standard Operating Procedure (SOP) has been framed for market value preparation and all the Valuations Boards/Committees have been instructed to scrupulously follow the procedure.

An instance of inadequacy in preparation of market value guidelines is elucidated below:

Rule 9 of Chhattisgarh Preparation and Revision of Market Value Guideline Rules, 2000 provides for special revision of market value guidelines in any specified area, in case of sudden appreciation of land values, for development of large scale housing projects. Such revised value shall be implemented on a date to be fixed by the IGR. In the guidelines rate, the market value of the land for developed housing and commercial projects are either separately shown by the 'name of project' or 'approved layout'. During scrutiny of Conveyance (Sale) deeds in test checked SROs, Audit noticed in three⁸ SROs that 20 deeds of plot area measuring 2,593.187 square meter were sold to different purchasers by the project developers and layouts of the residential projects were approved by Town and Country Planning (TCP).

⁸ Dongargarh, Raigarh and Sarangarh

However, separate market rate for the approved layouts of that ward/village were not available in the market value guidelines, and the concerned SR applied the guidelines rate as per actual location of the property.

Since the TCP was aware of the upcoming residential projects, the proposal for incorporation of separate rate should have been sent by SDVCs to concern DVCs for approval. It was also noticed that not only was information regarding upcoming residential projects not collected from TCP, the concerned SRs did not also propose inclusion of separate rates in subsequent years, even after such deeds of properties related to approved layouts were registered in the office of the SR.

This clearly indicates lack of efforts on the part of SDVCs to collect information from different sources before proposing guidelines rates to DVCs for approval.

During the Exit Conference, Secretary accepted the observation and stated (August 2020) that instructions had been issued to all SRs/DRs to collect information about upcoming projects/approved layouts from TCP and other relevant Departments and incorporate the same in future guidelines.

6.5.4.2 Deficiencies/shortcomings in Market Value Guidelines

Non provision for separate rates for property located on main road and inside main road in Bilaspur Municipal Corporation resulted in short realisation of SD and RF

As per Rule 6 of the Chhattisgarh Preparation and Revision of Market Value Guideline Rules, 2000, the committees, while working out the values of immovable properties, shall take into account the established principles of valuation mentioned in Rule 5 of the Indian Stamp (Chhattisgarh Prevention of Undervaluation of Instruments) Rules, 1975, and any other factors which it may deem necessary. One such factors on which market value is determined is proximity to road as mentioned in Rule 5 of Chhattisgarh Prevention of Undervaluation of Instruments Rules, 1975. As per the Guidelines, land upto 20 metres and 46 metres for urban and rural areas respectively is considered to be situated on main road.

Audit noticed that in the guidelines rate of SR, Bilaspur for the years 2014-15 to 2018-19, for most of the localities, the rate of either main road or inside the main road was available, instead of both the rates. Thus, the property located on main road was valued as inside the main road since the guidelines rate of main road was not available. Audit test checked some of the cases and noticed the following irregularities.

In two sale deeds⁹ audit noticed that as per description of properties mentioned in the documents, these properties were located inside main road, but due to absence of off road rate, SR, Bilaspur applied the minimum rate available for that area.

⁹ 1. Sale deed no. 2604 dated 24.11.2017, the property with Khasra No. 140/5, Village, Talapara, PH No. 39 Ward No. 11, Gayatri Nagar Ward situated on Rajiv Gandhi Chowk to Maharana Pratap Chowk 2. Sale deed no. 2475 dated 20.11.2017, property located in Narmada Nagar Awasiya Yojana, Village Mangla, PH No. 21 situated on Nehru Nagar, Hanuman Mandir Main road, ward No. 3.

However, in 31 sale deeds, properties¹⁰ located on main road were registered during August 2017 to July 2019, where SR erroneously applied inside road rate despite main road rate being available in the guidelines.

Due to non-availability of rates for inside main road in the guidelines for these localities, true market value of the property depending on the actual location of the property could not be determined by Audit. Further, SR erroneously applied inside rate despite main road rate being available in the guidelines, resulted in short levy of SD and RF. Thus, while preparing the market value guidelines, the factors as enumerated in the Rule 5 of Chhattisgarh Prevention of Undervaluation of Instruments Rules, 1975 were not taken into account by the valuation boards.

During the Exit Conference, Secretary accepted the observation and stated (August 2020) that corrective measures would be taken to address this issue while preparing the market value guidelines and that, action taken by the Department on the cases mentioned above would be intimated after disposal of the cases by DR.

6.5.4.3 Short realisation of revenue due to exclusion of consideration value in notification issued in deviation of the Chhattisgarh Registration Rules, 1939

Government notification to exclude consideration value of the documents and levy of RF on deeds only on the basis of market value of properties was in deviation of the Chhattisgarh Registration Rules, 1939 and resulted in short realisation of RF

As per Sl. No. (3) of Article-I of 'Table of RF' of Chhattisgarh Registration Rules, 1939, the RF shall be determined on the market value as stated in the document or on the basis of the consideration expressed in the document, whichever is higher.

Further, Government of Chhattisgarh, Commercial Tax (Registration) Department notification dated 24.07.2019 revised the rates of RF on Sale, Exchange, and Gift to persons other than family members at the rate of four *per cent* and as per notification dated 3.8.2019, two *per cent* rebate on RF where the market value of the properties is less than or equal to ₹ 75 lakh determined as per the guidelines rates for residential buildings/flats.

Notification dated 24.7.2019 was issued excluding consideration value in deviation of Sl. No. (3) of Article-I of 'Table of RF' of Chhattisgarh Registration Rules, 1939 due to which RF was levied only on Market value of the properties which resulted in short levy of RF. However, SD was realised on the market value or consideration value of properties, whichever was higher.

Audit noticed that in 14,396 deeds of Conveyance (Sale), Exchange and Gift to other than family members registered between 25 July 2019 and 30 September 2019, the consideration price was higher than the market value of the properties,

¹⁰ Anandam Plaza, Vyapar Vihar Zone-2, Ward No. 11, Gayatri Nagar Ward

but SROs realised RF only on market value of properties resulting in short realisation of RF.

During the Exit Conference, the Government accepted (August 2020) the fact and replied that proposal for deleting Sl. No. (3) of Article-I of 'Table of RF' was in progress.

Reply is not acceptable as instead of deletion of Sl. No. (3) of Article-I, the notification requires modification as it was issued in deviation of Chhattisgarh Registration Rules, 1939, excluding consideration value, even if it is higher than market value, from the criteria to levy RF, resulting in revenue loss to the State Government.

6.5.4.4 Follow up to realise the outstanding SD by the Stock/Commodity Exchanges not ensured

The Department did not follow-up with the Stock/Multi-Commodity Exchanges for realising the outstanding amount of SD of ₹ 63.71 crore on the transactions made by the clients of Chhattisgarh State

Government of Chhattisgarh amended Schedule I A of IS Act, 1899 (applicable in Chhattisgarh State) and inserted Article 20A- 'Clearance list' in which Agreement or Memorandum of Agreement entered into for sale or purchase of securities with stock brokers of recognised stock exchanges are chargeable with SD at the rate of one rupee for every ten thousand or part thereof in respect of each of the entries in such list on the value of securities calculated at the making up price or the contract price, as the case may be. Pursuant to the amendment, IGR requested (January 2015) Bombay Stock Exchange (BSE) to insert this Article, provide the monthly transaction turnover of brokers, sub brokers or authorised persons based in Chhattisgarh, and remit the amount of SD to Government accounts.

In order to ascertain the volume of transactions entered into by brokerages in respect of clients in the state, Audit obtained the information from Bombay Stock Exchange (BSE), National Stock Exchange (NSE), and Multi Commodity Exchange (MCX) for the period 2014-15 to 2018-19. These Exchanges reported (November 2019 to February 2020) that 3,373 transactions involving sale and purchase of securities amounting to ₹ 6,37,124.56 crore¹¹ were transacted during the period from 2014-15 to 2018-19. Stamp duty of ₹ 63.71 crore (*Appendix 6.1*) is leviable on these transactions, and it is to be remitted to Government account. Department stated (July 2019) that it had no information regarding the volume of transactions and the collection on account of sale and purchase of securities through Stock Exchanges since the insertion of the Article 20A. Thus, the Department had not put in place any mechanism to communicate with the Stock Exchanges regarding volume of transactions and ensure that SD realised was remitted to State Government account. The Government of India (GoI) vide its notification (December 2019) framed the Indian Stamp (Collection of SD through Stock Exchanges, Clearing Corporations and Depositories) Rules, 2019 in which the

¹¹ ₹ 21,387.27 crore (BSE); ₹ 3,33,782.99 crore (NSE) and ₹ 2,81,954.30 crore (MCX)

collecting agent¹² will be responsible to collect the amount of SD and remit the amount to authorised bank account of State Government from 1 July 2020 onwards.

However, Department did not make any effort to coordinate with the Stock Exchanges, and realise the amount of SD on sale of securities.

During the Exit Conference, Secretary accepted the observation and stated (August 2020) that a letter had been issued (July 2020) to Stock Exchanges/Commodity Exchanges for realising the outstanding Stamp Duties.

Recommendation:

Government should develop a mechanism to coordinate with the Stock Exchanges for realising the SD.

```
6.5.4.5 Inadequate inspection of subordinate offices and public offices
```

Despite specific provision in the Manual to inspect subordinate and public offices by the DRs, the extent of inspections carried out was poor

Para 469 of Registration Manual provides that a DR must inspect SROs under his jurisdiction twice each year, and also carry out surprise inspection of SROs. Further, inspection of DR offices have been entrusted to IGR and Dy. IGR as per para 468 of Registration Manual.

Year-wise details of targets and actual inspections carried out by the IGR, Dy. IGR and DRs are depicted in **Table 6.1** below:

Year		GR	Dy	. IGR	DRs		
rear	Target	Inspected	Target	Inspected	Target	Inspected	
2014-15	02	02	08	Nil	487	33	
2015-16	Nil	01	Nil	Nil	513	3	
2016-17	Nil	Nil	Nil	Nil	553	Nil	
2017-18	Nil	Nil	Nil	Nil	634	60	
2018-19	Nil	Nil	Nil	Nil	586	187	
Total	02	03	08	Nil	2773	283	

Table 6.1: Year-wise details of target and actual inspections

(Source: Information furnished by the Department)

Audit scrutiny revealed that the actual number of inspections of SROs carried out by the DRs was quite insignificant (283 as against the target of 2773). Similarly, above table clearly indicates that no target for inspections of DRs offices by IGR

¹² A stock exchange or clearing corporation authorised by it or a depository which is empowered to collect stamp duty on securities on behalf of the State Government in accordance with the provisions of the Act and these rules

were fixed for the years 2015-16 to 2018-19 and no inspections of DR offices were done by Dy. IGR during the period from 2014-15 to 2018-19.

The position of target and actual inspections of SROs/public offices for the years 2014-15 to 2018-19 in test checked DRs are as given below:

Name of	Ta	rget	А	ctual	Shortage		
DRs	SROs	Public Offices	SROs	Public Offices	SROs	Public Offices	
Bilaspur	70	206	39 (56 per cent)	33 (16 <i>per cent</i>)	31 (44 per cent)	173 (84 per cent)	
Dhamtari	57	51	46 (81 per cent)	31 (61 <i>per cent</i>)	11 (19 per cent)	20 (39 per cent)	
Durg	30	81	8 (27 per cent)	25 (31 per cent)	22 (73 per cent)	56 (69 per cent)	
Raigarh	50	NIL	09 (18 per cent)	NIL	41 (82 per cent)	NIL ¹³	
Raipur	41	53	06 (15 per cent)	6 (11 per cent)	35 (85 per cent)	47 (89 per cent)	
Total	248	391	108 (44 <i>per cent</i>)	95 (24 per cent)	140 (56 per cent)	296 (76 per cent)	

Table 6.2: Target and actual inspections of SROs/Public offices by test checked DRs

As against target of 248 SROs, the DRs conducted inspections of 108 SROs, and as against the target of 391 public offices, the DRs conducted inspections of 95 public offices. Thus, there was shortfall of 56 and 76 *per cent* against targeted inspections of SROs and public offices, respectively. Further, during past five years no public offices were selected for inspections in Raigarh district.

The number of inspections needs to be increased in accordance with the targets to gain assurance that the subordinate offices are functioning in accordance with applicable Acts and Rules and the Government revenues are safeguarded.

During the Exit Conference, the Secretary accepted the observation and stated (August 2020) that a working plan and roster for next year for inspection of sufficient number of offices had been prepared by the IGR and Dy. IGR and show cause notices had also been issued to DRs who had not conducted inspections according to the roster. He assured that in future, inspection of the public offices would be done as per provisions of the Manual.

¹³ Public offices were not targeted/selected for inspection.

6.5.4.6 Short realisation of revenue by Public Officers

Lease agreements of ponds for fishing, and mobile towers were not registered by the Public Officers as required under Registration Act, 1908, resulting in short realisation of SD and RF

DRs inspected a few public offices during 2014-15 to 2018-19, audit noticed cases of short/non-levy of SD and RF in various public offices as mentioned below:

SD is leviable at the rate of two *per cent* when a partner contributes an amount of \gtrless 50,000 and above, or if a partner/partners brings property through a partnership deed.

- During a test check of records of Registrar of Firms and Societies (RF &S), Bilaspur and Durg, Audit noticed that in three different cases, partners of the firms brought capital in the form of cash of ₹ 26.02 lakh, immovable property worth ₹ 1.71 crore and movable properties (buses) in the other case. These partnership deeds were presented to RF & S for registration of firms. The concerned RF & S in disregard to the above provision, registered the firms by realising a SD of ₹ 1,000 in three cases where capital was invested in the form of cash, immovable property and ₹ 5,000 in the other case where capital was in the form of movable properties (buses). Thus, SD of ₹ 3.45 lakh was short levied in respect of three cases (as detailed in *Appendix 6.2*). Audit could not ascertain the SD in the form of 27 buses without any value attached.
- Audit noticed that 384 lease deeds were executed with regard to contracting for ponds for catching fish for the periods seven to 10 years in Dy. Director Fisheries, Bilaspur, Durg, Raigarh and Raipur. As against the leviable SD of ₹ 2.49 lakh, Dy. Director Fisheries executed the 10 deeds with SD of ₹ 0.98 lakh (*Appendix 6.3*). Further, since the lease deeds were for a period of one year and above, these were to be compulsorily registered in the office of SR as per Section 17(d) of Registration Act, 1908. Non-registration of lease deeds also resulted in non realisation of RF of ₹ 1.86 lakh.
- Audit noticed that 37 No-objection Certificates (NOCs) were issued by Municipal Corporation Bilaspur and Raigarh for installation of mobile phone towers. In these cases, the land for installing mobile tower was taken by the mobile phone companies on lease from the land owner for lease periods between six and 20 years. These lease deeds were required to be compulsorily registered in Sub-Registrar's Office. But, the lease were not duly stamped and registered as per Indian Stamp and Registration Act. This led to non levy of SD and RF of ₹ 9.84 lakh (*Appendix 6.4*).

During the Exit Conference, the Secretary accepted the observations and stated (August 2020) that DRs had been instructed to conduct inspection and realise SD as per provision of IS Act, 1899.

6.5.4.7 Delay in remittances to Government account

Amount of RF, fees for commission and visit etc. realised through cash/cheque/Demand Draft was remitted to Government account with delays ranging from three to 78 days

Rule 3 of Part –I of Chhattisgarh Financial Code stipulates that all cash collected/received by Government servants are to be deposited into treasury or Bank without delay. Besides, para 120 of Registration Manual stipulates that cash received during a day by Government servant is to be deposited into bank on the following day.

Scrutiny of Cash Books and *Tauzi*¹⁴ in SROs revealed that in eight¹⁵ SROs, during the period February 2016 to August 2019, RF amounting to ₹ 3.18 crore received in cash (*Appendix 6.5*), was deposited into the treasury with delays ranging from three to 78 days. This was especially so in respect of SRO, Raipur.

During the Exit Conference, Secretary stated (August 2020) that delay in deposit was due to unavoidable circumstances such as closure of the banks, bank holidays, etc. and that, there was no delay in remittances of the amount received in SROs. The Secretary further stated that the reason for delay in remitting the amount of SR, Bhilaigarh was yet to be received and would be intimated to Audit as soon as possible.

Reply is not acceptable because closure of banks and bank holidays are not for more than three or four consecutive days but there were several cases of delays ranging from three to 78 days in remittance of amount in Government accounts.

6.5.4.8 Irregularities in refunds

Refunds of RF and SD were made against the provision of Acts/Rules by the departmental officials. Further, e-Stamp, which must be compulsorily locked after refund, was not locked, posing the risk of its reuse

(a) Refunds of SD

Rule 36 of Chhattisgarh Stamp (Payment of Duty by Means of e-Stamp Certificate) Rules, 2016 stipulates that the Collector may, on an application with requisite details of e-Stamp Certificate along with Form-3¹⁶ accompanied with the original 'spoiled or misused or not required for use e-stamp certificate', if he is satisfied as to the facts, make allowance for such e-stamp certificate according to the provisions of Sections 49 to 54 of IS Act, 1899. Further, Rule 38 (3) states that the refund, if any, under these rules shall be made by the Collector as per provisions of the Act and the distinguished Unique Identification Number shall be cancelled

¹⁴ *Tauzi* is the reconciliation statement of remittances and treasury figure for the month

¹⁵ Bemetara, Bhilaigarh, Bilha, Dhamtari, Ghargoda, Kurud, Patan and Raipur

¹⁶ A form in which details of e-Stamp Certificates such as name and ID of the ACC, e-Stamp Certificate No. and date with application no. is to be submitted to Collector of Stamps

compulsorily in the e-Stamping system and a certificate to this effect should be endorsed on the original e-Stamp Certificate under his seal and signature with date.

During test check of refund cases in SR, Bilaspur and Dhamtari, Audit noticed that the DRs had cancelled 87 e-Stamp Certificates amounting to \gtrless 81.64 lakh between September 2015 and July 2019 (*Appendix 6.6*), and these stamps were not cancelled on SHCIL website. Non cancellation of stamps after refund is fraught with the risk of reuse of the cancelled e-stamps.

During the Exit Conference, Secretary accepted the observation and stated (August 2020) that instructions had been issued to all DRs to follow the provisions of IS Act and lock the e-Stamp in SHCIL as soon as refund order was passed. Show Cause Notices had been served to the concerned officials for refunding the SD against the provision of Section 49 of IS Act, 1899.

(b) Refunds of RF

Under Rule 120 of Chhattisgarh Registration Rules, 1939, refunds of the RF are claimable, provided that the claim or refund is lodged within three months of the date on which the refund becomes claimable and the party concerned comes to know that he is entitled to the refund if the fees was charged in excess of the authorised scale. A Registering Authority may refund fees which he had collected without reference to any higher authority, if the mistake made in collecting them is discovered before the fees are remitted to the treasury. Any amount so refunded shall be deducted from the total amount of the day's collections entered in the fee book, and the particulars stated therein.

During test check of refund cases in SR, Bilaspur, Audit noticed that the system calculated leviable RF of ₹ 2.45 lakh in seven cases. Further, the system generated Fee Book was manually edited by SR by the amount of ₹ 0.87 lakh and deposited ₹ 1.58 lakh in the Treasury (*Appendix 6.7*).

During the Exit Conference, Secretary accepted the observation and stated (August 2020) that Show Cause Notices had been served on the concerned officials.

6.5.4.9 Undervaluation cases by Registering Authorities

Registering Authorities misclassified the instruments, did not adhere to the provisions of market value guidelines, and overlooked the facts of the instrument, causing undervaluation of the properties which eventually lead to short levy of SD and RF of ₹ 8.52 crore in 105 cases in test checked SROs

Audit noticed various compliance deficiencies in 105 deeds due to their misclassification, resulting in short levy of SD and RF. Non-adherence to provisions of Guidelines for valuation of properties, overlooking of the facts affecting the market value rate of the properties etc. in 105 cases in 18 SROs led to short levy of SD and RF amounting to ₹ 8.52 crore. The details are summarised below:

(a) Short levy of SD and RF due to misclassification of instruments

Proper classification of the deeds is one of the important factors in determining the correct SD and RF. The deeds should be classified on the basis of recitals of the deeds rather than the title of deeds. Audit noticed in nine cases in four test checked SROs that the Registering Authority classified the deeds on the basis of the title instead of the recital, resulting in short levy of SD and RF of ₹ 7.18 crore. The details are mentioned below:

- Audit noticed that 56.17 hectare of land in Village-Tuta and Nawagaon were handed over by Naya Raipur Development Authority (NRDA), Atal Nagar for development of residential, commercial complex and golf course in Sector 24 of Naya Raipur to a firm. The Authority executed lease deed of 30 years for premium amount of ₹ 12.59 crore and annual lease rent of ₹ 25.18 lakh with extension of lease for further 30 years twice by realising SD and RF of ₹ 1.27 crore. On scrutiny of the instrument, Audit noticed that the firm will develop the site and have the right to sell. There were two transactions involved, firstly the lease, and secondly the development agreement. As per Article 5 of schedule 1A of IS Act, 1899, SD is realisable by treating this deed as Development agreement. Failure on the part of the SR, Raipur to determine the market value as per the description contained in the instrument resulted in short realisation of SD and RF of ₹ 6.93 crore.
- In six cases of execution of release deed in SR Bilha, the releaser was not the co-owner of the properties. As such these deeds should have been classified as Conveyance deeds without any consideration. This resulted in short levy of SD of ₹ 10.50 lakh (*Appendix 6.8*).

As per Article 46 of Schedule 1A of IS Act 1899, SD is leviable at the rate of conveyance deed on the market value of the properties where on dissolution of partnership and retirement of partner, any immovable property is taken as his share by a partner other than a partner who brought in that property as his share of contribution in the partnership.

• In two deeds of partition and release, the immovable properties were partitioned and released among the title holders. Thus, after the execution of the deed, these firms did not exist and the individual shares had been taken by the executants. Thus, these deeds should be classified as 'Dissolution of partnership' and not partition/release deed. Misclassification of deeds resulted in short levy of SD and RF of ₹ 14.04 lakh in SR Patan and Raigarh. (*Appendix 6.9*).

During the Exit Conference, Secretary stated (August 2020) that the cases had been referred to DR cum Collector of Stamps under Section 47(A)-3 of IS Act, 1899 and that, status would be intimated separately after disposal of the cases.

(b) Non-adherence to provisions of Market Value Guidelines

Chhattisgarh Market Value Guidelines are released every year to facilitate the Registering Authorities to determine the market value of the immovable properties of their locality. Further, the clause in three forms Form-I (for valuation of urban

properties), Form-II (for constructed structure) and Form-III (for valuation of agricultural properties) has also been incorporated for the valuation of properties. Audit noticed that in 61 cases of 14 SROs, the Registering Authority applied either incorrect market rates or the guidelines were not adhered to, for valuation of properties, leading to short realisation of SD and RF of ₹ 59.68 lakh. Details are given below:

Guidelines provide for valuation of properties for commercial purposes in urban residential areas, and for shopping complexes located on main road.

- Audit noticed that in seven cases the market value of the land in urban areas for commercial purposes, and in 28 cases for shopping complexes were not determined by SROs¹⁷ as per the provisions of Guidelines, resulting in undervaluation of properties and short levy of SD and RF of ₹ 18.79 lakh (*Appendix 6.10*).
- In 14 Conveyance deeds, a partnership deed and two Gifts deeds, the SROs¹⁸ did not apply the rate as per actual location of the property. Application of lower rate than the actual rate resulted in undervaluation of the properties to the extent of ₹ 3.04 crore, and thus SD and RF were levied short by ₹ 21.28 lakh (*Appendix 6.11*).

Guidelines provide for the valuation of agricultural properties situated in urban and rural areas as per the hectare rate instead of ward/plot rate subject to the condition that the area of land is above 0.202/0.150/0.100 hectare in Municipal Corporation/ Municipal Council/ Nagar Panchayat, and above 500 square metres in rural areas. Further, for agricultural properties situated in urban and rural areas measuring less than 0.202/0.150/0.100 hectare and 500 square metres respectively, the benefit of valuation of the property as per hectare rate could only be given if the purchaser's land is adjacent to the land and the property is not situated in the midst of the town/city and the land is purchased for agricultural purpose. The proof of such adjacency of the land is to be given on the basis of certificate of *Patwari*.

• Audit observed in seven cases that agricultural properties were situated in Municipal Corporation, Raipur and *Nagar Panchayat*, Ghargoda, and the area of the land sold in all cases was below 0.202 hectare, and 0.100 hectare respectively. Similarly, in two cases agricultural properties situated in rural areas having area below 500 square metres were sold. In these cases, the Certificates of proof that the land is adjacent to purchaser's land were not available and the concerned SROs¹⁹ determined the value of the property by applying hectare rate instead of ward/plot rate. Thus, extension of benefit of applying market value as per hectare rate in the absence of proof of adjacency of land resulted in short levy of SD and RF of ₹ 19.61 lakh (*Appendix 6.12*).

¹⁷ SROs Bilaspur, Bilha, Jagdalpur, Patan and Raigarh.

¹⁸ SROs Ambikapur, Balodabazar, Bilha, Bhilaigarh, Durg, Ghargoda, Korba, Raigarh, Raipur, Surajpur and Tilda.

¹⁹ SROs Ghargoda, Raipur and Tilda.

During the Exit Conference, Secretary stated (August 2020), that the cases had been referred to DR cum Collector of Stamps under Section 47(A)-3 of IS Act, 1899 and that, status would be intimated separately after disposal of the cases.

(c) Short levy of SD and RF due to overlooking of the facts in the documents

Valuation of the properties depends upon factors such as location of the property from main road, type of land, purpose for which such land is to be utilised. Audit noticed that the Registering Authorities did not take cognizance of conditions of agricultural properties as mentioned in revenue records attached with the documents, proximity with the main road for determining the SD and RF. Overlooking these factors affected the market value of the properties in the deeds, and resulted in short levy of SD and RF of ₹ 74.30 lakh in 35 cases of 15 SROs as detailed below:

• In 27 deeds of conveyance, the SROs²⁰ applied the guidelines rate of offroad, but the properties were situated on main road. The SRs overlooked the actual location of land, resulting in short levy of SD and RF of ₹ 48.56 lakh (*Appendix 6.13*).

As per notification (March 2014), on exchange of property SD will be leviable on the difference of market value of the properties exchanged subject to the condition that the exchange should be between land to land, building to building, and the land exchanged is not *Nazul* land. Such benefit will not be extended in case party/parties involved is a commercial/industrial entity.

• Audit noticed in eight deeds of exchange that one of the parties involved was a commercial entity; therefore, SD was to be levied on the higher of the market value of exchanged property. However, the SROs²¹ levied SD on the difference of market value of the exchanged properties. This resulted in short levy of SD of ₹ 25.74 lakh (*Appendix 6.14*).

During the Exit Conference, Secretary stated (August 2020) that the cases had been referred to DR-cum-Collector of Stamps under Section 47(A)-3 of IS Act, 1899 and that, the status would be intimated separately after disposal of cases.

Audit of e-Panjiyan

6.5.4.10 Selection of Service Provider

As a part of e-governance initiative to provide better governance and facilitate improved services to the public, the Government of Chhattisgarh (GoCG) decided in November 2012 to computerise all the Registration offices in the State on BOT (Build Operate and Transfer)²² basis. The vendor was to be finalised through a

²⁰ SROs Bhilaigarh, Bilaspur, Bilha, Dongargarh, Garghoda, Janjgir, Kabirdham, Korba, Raigarh, Raipur, Rajnandgaon and Surajpur.

²¹ SROs. Balodabazar, Bilha, Durg, Patan and Raipur.

²² It is an arrangement between the government and the private sector where the private firm undertakes to build, operate, maintain and later on transfer the asset to the government. In this model, the selected partner designs, develops and implements the project, most often, entirely at its cost and operates the system for a pre-specified period

single stage competitive process²³, for providing an end-to-end solution. The selection of the Service Provider (SP) was to be done on the basis of Least Cost Selection process²⁴ involving Pre-Qualification, Technical evaluation, and Commercial evaluation. The first three invitations of bids floated between September 2013 and October 2014 were unsuccessful, due to lack of participation of bidders, and bidders not meeting the specified eligibility criteria. Finally, in the fourth round of invitation for bids (June 2015), two bidders participated and the least cost bidder, M/s Mars Telecom System Pvt. Ltd. (with M/s IT Solutions, Ranchi as consortium partner) was awarded the work at a contract price of ₹ 43.50 per page of the registered document for a period of five years on BOT basis. The contract for 'Supply of Application Software, Hardware, Manpower, and Services' on BOT basis was signed in February 2016.

6.5.4.11 Overview of the system

The Central Server of e-Panjiyan is located at the State Data Centre (SDC), Chhattisgarh Infotech Promotion Society (CH*i*PS), Raipur with Virtual Private Network (VPN) connections in IGR/DRs/SRs offices.

Business logic of the System had been defined and provided for the following users:

• Operators: The first interface with the System is to capture essential data of the deeds in the operator module. With the desired validation checks provided in the System, data is entered in the System. Finally, the deeds are scanned and a unique registration number and token number are generated.

Sub-Registrar: The next interface is where the Registering Authority scrutinises the deed with the generated token number, and carries out the verification of the data with the details in the deed and its applicability for registration as per the provisions of Acts/Rules. Verification with other sources such as *Bhuiyan*²⁵ to verify the land records data is also done.

State Administration: There is a dedicated module for District Registrar (DR) cum Collector of Stamps, Dy. IGR and IGR where the data and reports such as day to day registration in each offices, revenue collected etc. are provided for having control on the activities of the Department.

Data entry at the service end, valuation, verification, fee generation, photo and thumb finger print capture, admission of execution by DRs/SRs through web based application, auto indexing, securing, updating, and uploading of the whole document must be completed within the stipulated time by the BOT operator at DR/SR location through dedicated network connectivity.

²³ Unlike in Two stage competitive process where bidders qualified from Expression of Interest process are allowed for Request for Proposal, in single stage RFP is open to all bidders fulfilling the qualifying criteria

²⁴ In LCS, a minimum quality mark is set for Technical score and selection of the lowest financial proposal from the companies that are above the cut off.

²⁵ An application developed for viewing land records data such as ownership of the land, *kism*, area of the land etc.

6.5.4.12 Implementation of e-Panjiyan

As envisaged in para 6.13 of the Request for Proposal (RFP), the System was to be fully functional at all centres within 32 weeks²⁶ of award of contract i.e. latest by 05 October 2016. The SP had to undertake the following sets of tasks:

1. Install hardware and software at the location of IGR, DRs and SRs offices and create facilities for computerised registration of documents.

2. Establish Multi-protocol Label Switching (MPLS), Virtual Private Network (VPN) connection with SDC through the Telecom Service Provider (TSP) along with Server connectivity with the desired bandwidth.

3. Integrate the System with other applications such as *Bhuiyan* and SHCIL for verification of land records and verification of e-Stamp attached with the documents, respectively.

4. Develop the Application Software with ability to correctly calculate SD and RF and generate the document and other reports as prescribed under the Registration Act, 1908 and other manuals.

5. Prepare Disaster and Backup Recovery Plan to ensure that the functioning of the application is not disrupted.

In order to expedite the implementation of the *e-Panjiyan* system, the Department formed (August 2016) two committees namely: the Monitoring Committee and Evaluation/Verification Committee under chairmanship of Nodal Officer (Computerisation). The Monitoring Committee was responsible for supervising the computerisation process as per the procedure mentioned in RFP, and the Evaluation/Verification committee was responsible for ensuring that the auto valuation and registration process in the Application after entry of details of each type of deed conformed to the RFP, and for offering comments/reports for commencement of the computerised registration process in the Department as per the statutory provisions.

The pilot running of the application was carried out between 01 October 2016 and 07 October 2016, and the application was tested in SRO, Raipur by a committee of DRs/SRs. The Nodal Officer (Computerisation) in his report stated that barring the cases of a few deeds²⁷, auto valuation was correctly done, the registration of the deeds were done as per the provisions of the Registration Act, 1908 and the Application was ready to be deployed.

²⁶ Deployment of all hardware and Network infrastructure and successful running of the Application Software in these locations

Phases	Location	Period from the date of signing of agreement
Phase I	IGR, one SRO and one DRO	16 weeks
Phase II	All SROs and DROs of ten districts	24 weeks
Phase III	Remaining SROs and DROs	32 weeks

²⁷ Release deed and lease deed.

A certificate regarding successful commencement of 'pilot project' in 15 districts was granted by the Department in March 2017. Thereafter, *e-Panjiyan* was rolled²⁸ out in six SROs²⁹ in May 2017, and in the remaining 92 SROs, in four phases from September 2017 to June 2019. Along with the SROs, computerisation of the respective DROs was also done.

Even though, the installation of systems and computerisation of registration process had been carried out in all the SROs/DROs in a phased manner, the bottleneck in auto valuation of lease, partition, release, exchange deeds is yet to be resolved, and the Registering Authority still relies on manual calculation for determining SD and RF. Integration with the SHCIL and land records data with *Bhuiyan* had been undertaken and space for Disaster Recovery site had been provided by CH*i*PS in State Data Centre (SDC).

During the Exit Conference, the Secretary stated (August 2020) that the reason for non completion of computerisation within the designated timelines was due to delay in connectivity from Telecom Service Provider (TSP), resolving of bugs, verification/integration of data from *Bhuiyan* software, etc. However, the Government was switching towards the National Generic Document Registration System (NGDRS). Thereafter, the whole system would be migrated to NGDRS and the existing data would be dealt with as legacy data for NGDRS.

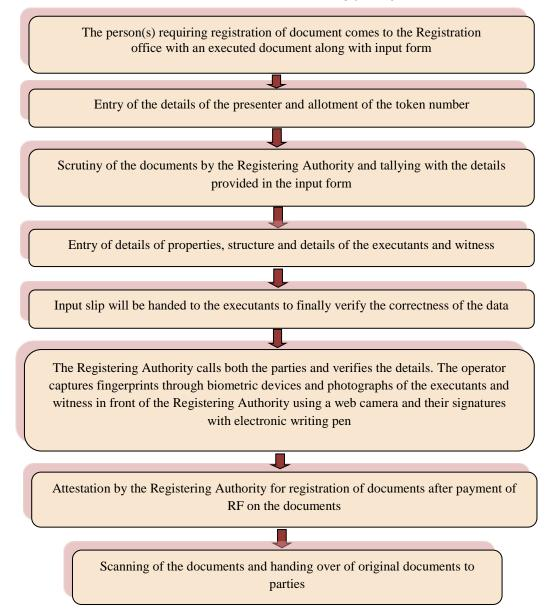
²⁸ This date is the date from which the Service Provider has charged the Service Charges as per the agreement of contract.

²⁹ Bilaspur, Durg, Janjgir, Raipur, Raigarh and Rajnandgaon

6.5.4.13 Process flow of e-Panjiyan

The process flow for registration under *e-Panjiyan* is shown below:

Chart 6.3: Process flow of *e-Panjiyan* system



6.5.4.14 Project Management

The Department has not issued 'Go live' certificate to the Service Provider (SP). Further, the Service Level Agreement (SLA) for ensuring achievement of the minimum service level standards as mentioned in the RFP has not also been executed

(a) 'Go-live' certificate yet to be issued to the SP

Clause 2.1.1 (p) of RFP states 'go-live' as the date of issuance of certificate by the competent authority to that effect after trouble free running of the deployed solution for at least 60 calendar days after deployment of solution at all the locations. As per RFP, the project period means a period of five years from the date of 'go-live'. The 'go-live' certificate has not been furnished to the SP as of August, 2020.

During the Exit Conference, the Secretary stated (August 2020) that the 'go-live' certificate was not issued to the SP due to non-presentation of Functional Requirement Specification (FRS)/System Requirement Specification (SRS), late provision of mail alert facility, online submission of application form through web portal, payment procedure not commenced within the designated time, and non-availability of User Acceptance Testing (UAT) interface etc.

(b) Non-execution of the Service Level Agreement

Service Level Agreement (SLA) is an agreement between the SP and the Service seeker (the Department) that defines the service levels, the terms and conditions for enforcing the service levels and the remedies in case the service levels are not fulfilled. In the RFP, Service Levels³⁰ for System Uptime and Quarterly SLA Attainment Report had been provided. However, no SLA between the Department and SP to specify the desired services has been executed as of August, 2020.

Further, Audit noticed that while raising the bill for payment of services rendered by the SP, only the average time taken for registration was considered for imposition of penalty. For other aspects such as system halt, uploading of scanned documents on to the server, system uptime, etc. there was no Service Level Measurement mechanism in the Department.

³⁰ Service levels for three Service Category have been mentioned in the RFP. These area as follows:

S. No.	Service Category
1	In case the average document registration process is not completed within the stipulated time period of 30 minutes
2	In case the system is down for one day or above excluding media faults and the Registration process is halted
3	In case the network is down or due to other circumstances the SP is unable to upload the Registration data and scanned copy of the documents in Server

Thus, a proper mechanism to monitor the standard of service rendered by the SP was absent and the Department had to rely on the bill raised by the SP without having any effective checks.

During the Exit Conference, the Secretary accepted (August 2020) the fact and stated that SLA was being prepared by the Department and would be executed soon.

(c) Non-Submission of System Design Document

The System Design Document (SDD) describes the system requirement, operating environment, System and Sub-system architecture, files and database design, input formats, output layouts, human machine interfaces, detail design, processing logic and external interfaces.

During scrutiny of files of IGR, Audit noticed that the detailed SDD were neither prepared by the SP nor demanded by the Department. In the absence of SDD, there is a risk that the Department is unaware of hardware and software architecture, detailed design of the system and subsystem inputs and outputs relative to user/operator, the information of hardware components, code and integration of the software modules and interconnecting the hardware and software segments into a functional product etc. and in situation of contract closure or lapse contract period, managing the system would be difficult.

During Exit conference, the Secretary accepted (August 2020) the observation and stated that instruction has been issued to the Service Provider to submit SDD at the earliest.

Recommendation:

The Department should urgently ensure issue of the 'Go-live' certificate, execution of the Service Level Agreement, and submission of the System Design Document in compliance with the terms and conditions of RFP.

6.5.4.15 Accessibility and Security aspects not addressed

No Security Audit of the system was conducted after the expiry of validity of the first security audit in 2017. Further, no provision for Biometric based authentication and verification of the parties/witnesses was provided in the System as per provision of RFP

(a) Security Audit not conducted

Guidelines for Indian Government Websites (GIGW) stipulate that each website/application should undergo a security audit from empaneled agencies, and clear the same prior to hosting, and also after addition of new modules. Further, according to Clause 4.1 Scope of Work in the RFP, Volume-I, periodic security audit of vendor supplied software would be conducted by a technical team formed by IGR, and necessary upgradation of hardware will be done as per its recommendations.

On scrutiny of the departmental files, Audit noticed that the Security Audit of the *e-Panjiyan* web portal was conducted by a CERT-In (Indian Computer Emergency

Response Team) empaneled Security auditor in December 2017. This certificate was valid for one year from the date of audit or the date on which dynamic content had been changed whichever was earlier. However, no Security Audit was conducted after the expiry of the validity period of the Security Audit Certificate. Also, no technical team was formed by the Department to conduct the Security Audit.

During the Exit Conference, the Secretary stated (August 2020) that instructions had been given to SP to undertake Security Audit of the application from the empaneled CERT-In auditors at the earliest.

Recommendation:

The Department should urgently ensure security audit of the system through a CERT-In empaneled auditor, consequent to the already expired security audit certificate.

(b) Not ensuring biometric based authentication and registration

Para 6.3.11 of RFP, Volume-I provides that IGR officials shall have to use the biometric device to enter their thumb impression, which shall be verified by the system. Only after verification, shall the officials be granted access to the application. The RFP also provides for Aadhaar number based services for the registration process.

On analysis of the system, Audit noticed that though unique ID and password were provided to access the application, no biometric interface was provided in the System for biometric authentication of the user. Further, the biometric data (thumb impression) of the parties and witnesses for the document under registration were taken and embossed on the document; however, this biometric data was stored in JPEG format and no provision has been made in the System for verifying their identity with the UIDAI database.

During the Exit Conference, the Secretary stated (August 2020) that as per provision of the RFP, biometric authentication would be adopted in the *e-Panjiyan* system, and that SP had been instructed to make such arrangement in the System at the earliest.

Recommendation:

The Department needs to provide biometric based authentication of the system for departmental users, and initiate the process of Aadhaar based authentication of the parties for registration of deeds.

6.5.4.16 User Acceptance Testing (UAT)

User Acceptance Testing (UAT) of the system was conducted unilaterally by the SP without the involvement of the Department. Effective involvement in the UAT would likely have addressed the deficiencies in mapping of business logic, as pointed out by Audit

User Acceptance Testing (UAT) is performed by the end user or the client to verify that the application software, and changes thereto, meet the user requirements, before the software application is moved to the production environment.

Audit noticed that the changes proposed by the Department in the system were first tested on the UAT server and after satisfactory results the same was deployed in the Production Server by the SP. The result of successful testing was communicated to the Department.

However, when Audit requested (July 2020) the Department to provide the details of test cases for performance of UAT, the Government replied (August 2020) that in absence of a Technical expert, such tests were done unilaterally by the SP. Effective involvement of the Department in the UAT would likely have addressed the deficiencies in mapping of business logic, as pointed out by Audit in the succeeding paragraphs.

Following are the deficiencies observed in mapping of requirements that could have been detected and corrected proactively, had there been active involvement of Department in the process of User Acceptance Testing:

(a) Deficiencies in mapping of requirements

The Commercial Tax (Registration) Department, Government of Chhattisgarh through its notification dated 24.07.2019 revised the rate of RF on Sale, Exchange and Gift to persons other than family members at the rate of four/two³¹*per cent* of the market value of the properties determined as per the Guidelines rate. In other deeds chargeable under Article I³² of the 'Table of RF', except those mentioned above, RF is leviable at the rate of 0.8 *per cent* of the consideration value and market value whichever is higher. Further, the slab³³ wise rate of RF enumerated in Article I of the 'Table of RF' was superceded by the notification.

³³ This rate of RF is of the prior to the notification issued. The comparative rate are enumerated below:

Slabs	Pre-notification	Post notification		
Upto ₹ 50,000	₹ 545	0.8 per cent		
Above ₹ 50,000	₹ 4 for every ₹ 500 or part of ₹ 500 in excess of ₹ 50,000	0.8 per cent		
Total	0.8 per cent + ₹ 145	0.8 per cent		

³¹ For the constructed property valuing upto ₹ 75.00 lakh

³² Under this Article Rate of RF for the deeds in which property is transacted such as Conveyance, Partition, Exchange, Gift and Release deed is mentioned

Audit noticed in 795 deeds pertaining to other than Conveyance (Sale), Exchange and Gift (other than family deeds) registered during the period between 25 July 2019 and 30 September 2019 that the System calculated RF of the sum of 0.8 *per cent* of the market value of the properties, and ₹ 145 for each deed, resulting in additional levy of ₹ 145 for each deed. Although the IGR had intimated the SP regarding the changes in rate of RF as per the notification, such changes in respect of 'other deeds' were not carried out in the application.

During the Exit Conference, the Secretary accepted the observation and stated (August 2020) that instructions had been given to the SP to correct them as pointed out by Audit.

(b) Incorrect processing of RF

• As per Sl. No.2 of Article I of Table of RF, in the case of an instrument of partition the market value of the separated share or shares on the basis of which SD has been paid may be taken as the market value for the purposes of determining the RF.

Audit noticed that for six documents the partition deed executed between June 2017 and June 2018, RF were computed as NIL. However, in the master file provision of levy of RF for 'undisputable properties' and 'with court orders' under the category of Partition deed was indicated as ₹ 150 per deed.

• As per Article II of Table of RF, the registration fee on leases is three fourths of the value of the SD payable on the lease subject to a minimum of ₹ 50.

Audit noticed that out of 17,165 cases of lease registered in the State between May 2017 and September 2019, the system processed RF between NIL and ₹ 49 in 351 cases.

During the Exit Conference, the Secretary accepted the observation and stated (August 2020) that chargeable RF was erroneously calculated by the system and that, instructions had been given to the SRs to correct the RF, seeking appropriate permission to edit the same in the software.

6.5.4.17 Inadequacy in the data input form and input window

A Single input form for capturing essential data of the deeds was not sufficient. Further, there was no provision for capturing the 'date of execution' in the application. As such, the Registering Authority had to manually check the deeds for ensuring the true market value of the properties and the presentation of the deeds within the stipulated period from the date of execution of the deeds

Determination of the true market value of the properties is the basic requirement for levy of correct SD and RF, along with correct capture of other data. In order to do so, an input form has been devised by the Department so that the operator will not have to go through the details mentioned in the deeds. These details, as indicated in the input form, are entered in the input window provided in the Operator interface. Further, if incorrect details are entered in the Operator interface, the same can be rectified by the Sub-Registrar with 'Permission to Edit' option. Audit noticed certain irregularities/deficiencies in the input form and input window, as described below:

Single input form and window across all the deeds

Scrutiny of the input form devised by the SP revealed that although the details of properties and parties/executants were captured in the input forms, the same input form was used for all categories of deeds. Since the factors for determining the correct SD and RF are different for each category of deed, the input form should have been devised covering the needs of every kind of deed, and capturing the essential facts in determining the true value. Thus, the input form devised by the SP is not complete for all categories of deeds.

Further, Audit noticed that due to absence of some of the essential facts in the data input window, the market value of the properties was not determined correctly and the Registering Authorities had to rely on manual calculation of the market value of the properties. Some of the deeds for which the market value of the properties was not customised as per the provision of Stamp Act are illustrated below:

S.No.	Category of deeds	Chargeability	Facility in the input module
1.	All except Will	The deed is to be presented within four months of the date of execution. Further, there is a provision for levy of penalty for delayed presentation/attendance from the date of execution	There is no provision for capture of date of execution in the input window. In absence of it, the Registering Authority had to manually check that the deeds have been presented within the due time and had to manually compute the penalty, if any, to be levied.
2.	Exchange	SD is levied on the higher Market Value of the properties. The benefit for availing the SD on the difference of the market value of the exchanged properties are also available subjected to fulfilling certain ³⁴ conditions.	In both cases, market value of the property having higher value of the exchanged properties is exhibited. Thus, in case of the executants fulfilling the criteria for availing of SD on the difference of market value of exchanged properties, the Registering Authority had to manually calculate the difference in market value of exchanged properties.
3.	Partition	SD is leviable on the number of shareholders ³⁵ involved in	Market value of the entire property involved in the partition is exhibited

Table 6.4: Description of the facility provided in the data input module and their shortcomings of different category of deeds

³⁴ When the exchanged properties is in same area, exchanged properties are of same nature i.e. land to land and building to building, not of *Nazul* and the parties involved are not commercial entities

³⁵ ₹ 2,000 per share for non-agricultural land and ₹ 100 per share for agricultural land

		the partition deed, whereas, RF is to be computed on the market value of the properties that has been partitioned out from the original property.	rather than the property which have been partitioned from the original property. Thus, Registering Authority had to identify the actual property partitioned out from the total property and compute market value of the properties for levy of RF
4.	Release	SD and RF is to be levied on that much portion of the property in which rights are to be actually relinquished.	Market Value of the entire property involved in the Release deed is exhibited. Thus, the Registering Authority had to manually compute the market value of the property relinquished from the original property.
5.	Lease	SD is levied on the Premium amount and the rent reserved in the Lease Deed. Further, Average Annual rent reserved is to be computed on the basis of rent reserved and the periodicity of the rent enhancement during the lease period	There is no mention of premium and the rent enhancement in the data input window. The Registering Authority had to manually compute the average annual rent.
6.	Agreement	The subsequent deed is to be registered within the time period mentioned in the agreement, failing which, the subsequent deed is to be registered fresh.	There is no mention of such time period in the input window.

Owing to limitations in the input form and input module, the Registering Authority had to manually compute the market value of the properties for levy of SD and RF on the aforementioned categories of deeds.

During the Exit Conference, the Secretary stated (August 2020) that the single user form was complete in all respects and captured all the details which affect the market value of the properties, and that, there was no need for separate input forms for each category of deeds. With respect to non provision for capturing the date of execution in input window, Government accepted (August 2020) that provision for capturing the date of execution should be mandatory in the input window. Further, with respect to other deeds, it was stated that the SP had been instructed to include 'detail of structure' and rectify the issue so that the form would be complete in all respects.

Reply of the Government regarding sufficiency of single input form in capturing all the essential details is to be viewed in the context of the current input form not capturing all the relevant details, as a result of which, in several cases, the Registering Authority has to rely on manual calculation for determining the market value/average annual rent etc.

Recommendation:

The Department needs to ensure capture of all essential data elements for different categories of deeds, either through creation of separate input forms for each category of deed or through expansion of the existing input form to cover essential data elements in respect of all categories of deeds including the date of execution of deed and other minimum additional data elements indicated by Audit.

6.5.4.18 Inadequate Validation checks

Checks in the System for verifying the genuineness of e-Stamp issued by SHCIL have been made, but the check to prevent further registration on e-Stamp which had been presented earlier in other deeds was not provided. In the absence of this check, there was a duplicate entry of same e-Stamp Unique Identification Number (UIN) in other deeds. Further, mandatory entry of PAN in those cases, which are to be required as per provision of IT Act, 1961 has also not been provided in the System

(a) Validation check to provide use of e-Stamp in previous registration

Para 6.3.9 of the RFP provides that after completing registration, system shall deactivate the e-Stamp UIN used if any, for the particular registration. A 'web services' link to the SHCIL server has been provided in the *e-Panjiyan* module to enable the user to verify the genuineness of the certificate attached with the documents. In order to prevent the misuse of e-Stamp Certificate, it is to be mandatorily locked by the user on the SHCIL server after the document is registered.

• Audit noticed that in 12 deeds duplicate e-Stamp Certificates had been recorded by the System. Out of these 12 deeds, in two³⁶ cases the same e-Stamp Certificates were used in two different deeds, and in the remaining 10 cases the operator inadvertently recorded a different e-Stamp from what was presented. Further verification with SHCIL website revealed that in 12 cases, the System accepted the same e-Stamp, and in three³⁷ cases the status of the e-Stamps remains unlocked. Thus although the interface with SHCIL had been provided to enable the user to check the genuineness of e-Stamp issued, there was no validation check to prevent entry of the same e-Stamp in two different deeds.

• In a^{38} lease deed Audit noticed that e-Stamp of ₹ 100 of Jharkhand State was attached, and the concerned SR registered the deed. Further, the e-Stamp remains unlocked till date (October 2020) in contravention to Rule 3, Chhattisgarh Stamp Rules, 1942 which stipulates that all duties with which any instrument is chargeable shall always be deemed to have been issued by the Government of Chhattisgarh. The use of the same e-Stamp in two deeds and not adhering strictly

³⁶ IN-CG05924900572447P (CG5124917112017005 and CG5124918102017010) and IN-CG07922546650177Q (CG6217502072018006 and CG6217502072018003)

³⁷ IN-CG07512106558348Q; IN-CG07922546650177Q and IN-CG08016827698541Q

³⁸ CG6304509012018026

to the provision³⁹ of locking the e-Stamp after registration shows that desired checks and validations had not been put in place to prevent the risk of misuse of e-Stamps.

During the Exit Conference, the Secretary stated (August 2020) that the matter of duplicate Stamp would be examined and intimated to Audit. In case of use of e-Stamp issued by other State in the Chhattisgarh, necessary action would be taken.

Recommendation:

The Department should make a suitable provision in the System to restrict the acceptance of an e-Stamp UIN which had already been presented previously in respect of another deed.

(b) Validation check for mandatory entry of Permanent Account Number (PAN) not provided

Audit noticed that 20,199 deeds of Conveyance (Sale), Exchange, Gift and Sale Certificates in which market value of the immovable properties were ₹ 30 lakh or above, were registered between May 2017 and September 2019. Out of these, in respect of 10,439 deeds, involving transaction value of ₹ 6,283.84 crore, PAN details of 27,282 executants were not provided. As per the provisions of the Income Tax Act, 1961 a Statement of Financial Transactions (SFT)⁴⁰ has to be furnished to the Income Tax Department, quoting the PAN of the executants. This clearly indicates that the requisite validation rules for the mandatory⁴¹ entry of PAN of the executants before registering the documents have not been provided in the System, leaving the scope for generation of incomplete SFT report.

During the Exit Conference, the Secretary accepted the observation and stated (August 2020) that instruction had been given to SP to make the PAN field mandatory.

³⁹ As per Rule 32 of Chhattisgarh Stamp (Collection of SD by means of e-Stamp Certificate) 2016 Rules the registering officer after verifying the details shall further proceed to register the instrument and by the use of his computer system shall compulsorily disable/lock the distinguishing unique identification number of the e-stamp certificate to prevent repeated use of such e-stamp certificate.

⁴⁰ SFT is the statement of sale/purchase of non-agricultural properties amounting to ₹ 30 lakh or more or valued by the stamp valuation authority at ₹ 30 lakh or more by the Registering Authority every year as required under Section 285 BA of Income Tax Act, 1961

⁴¹ Rule 114 B of Income Tax Rules, 1962 provides for mandatory quoting of PAN in sale and purchase of immovable property exceeding amount of ₹ 10.00 lakh or valued by stamp valuation authority referred to in section 50C at an amount exceeding ₹ 10.00 lakh

6.5.4.19 Incorrect segregation of applicable SD on leases

The amount of SD was being shown incorrectly under Additional SD, instead of as segregated amounts of SD, *Shulk* and Cess

The Certificate of Registration⁴² separately shows the amount of SD, *Nagar Nigam/Nagar Palika Parishad/Nagar Panchayat Shulk*, Cess, Additional SD, RF, Service Charges and *Digar Tehsil shulk* endorsed by the Registering Authority. The amount of SD, *Shulk*, Cess and Additional SD is realised in the form of Stamps. The amount of *Shulk* and Cess is to be transferred to local authorities for augmentation of their resources as prescribed under various provisions/rules.

Audit analysis of transaction data revealed that out of 17,165 cases of leases registered in the State between May 2017 and September 2019, the entire SD realised was shown under Additional SD/Others instead of SD. Further, this also included 100 leases whose lease period was for 30 years and above, in which, cess was leviable and the amount of cess was also shown in Additional SD. Thus, the entire amount of SD was improperly shown as Additional SD/Others and the report of the amount of cess which is to be transferred to the local bodies will also not give true information.

During the Exit Conference, the Secretary accepted the observation and stated (August 2020) that it was a system error and the *e-Panjiyan* software was not calculating the chargeable cess on 30 years and above leases. He stated further that the SP had been instructed for essential modification in the system software.

6.5.4.20 Deliverables not met/incomplete by the Service Provider

Arrangements were not made in the system to generate report of the average Guidelines data to facilitate preparation of market value guidelines. Further, the facility for determining the market value of the property in the Web portal was inadequate

(a) Module for fetching market rate for preparation of Guidelines rate not provided

Para 6.3.10 of the RFP provides for having an option for generation of average guidelines data upon which the new guidelines data can be structured. Such exercise of preparation of market value guidelines is to be done as per Rule 4 of Chhattisgarh preparation and revision of Market Value Guidelines Rules, 2000.

Audit noticed that no module had been developed for transmitting the data for analysis of sale and purchase of properties of previous years so that the market value guidelines could be prepared. In the absence of such a module, the Registration authorities had to rely on manual calculation instead of system generated valuation.

⁴² The final output print endorsed in the deed

During the Exit Conference, the Secretary accepted the observation and stated (August 2020) that instructions have been given to SP to make such arrangement for transmitting the data to DVC, so that the process of preparation of market value guidelines would be automated.

(b) Inadequacy in Web portal

An online facility has been provided in the *e-Panjiyan* portal to facilitate valuation of the properties and calculation of the amount of SD and RF to be paid based on the basic information of the properties fed by the user, before approaching the Registration office for registering the deeds. The basic aim is to help the executants with the submission of the documents along with the correct SD.

Audit scrutinised the web portal and noticed that it has three facilities under the name of 'market value calculation simple', 'market value calculation with structure' and 'SD/RF calculator'. It was observed that under the market value calculation with structure, facilities for entering floor wise details have not been provided i.e. the area of Ground floor, First, Second and so on. Absence of provision for entering key data floor-wise does not fulfil the purpose for which this facility has been provided and the market value derived will be incorrect. Further, chargeability of stamp (SD, *Shulk* and Cess) would be determined on the basis of the constructed area and the gender option would be selected from the drop down category. However, it was noticed that the 'gender' and the 'structure above/below 50 *per cent*' were clubbed together in the same category. Due to this the female executant will have the option to select 'female' from the list, but not the 'structure below/above 50 *per cent*'. Thus, the stamp to be levied will not correspond to the area of structure (i.e. Cess amount will not be considered).

During the Exit Conference, the Secretary accepted the observation and stated (August 2020) that a letter had been written to the SP for requisite correction regarding online calculator for determining the market value.

6.5.5 Conclusion

Performance audit brought out several issues related to system and compliance deficiencies, internal control mechanism and functioning of the Department in an IT environment. There were inadequacies in preparation of market value guidelines and internal control mechanism was not robust, as the inspections of subordinate and public offices have fallen short *vis-à-vis* the prescribed number of inspections as per the Manual. Consequently, effective check on correct levy of SD and RF could not be ensured.

Although e-Panjiyan, with scheduled completion date of 5 October 2016, was implemented in four phases from September 2017 to June 2019, it continues to be riddled with bottlenecks in auto valuation of lease, partition, release and exchange deeds, which are still being manually calculated. Checks for restricting the entry of e-Stamps which had already been presented for registration for an earlier deed, has not been implemented. Certain controls for entry of input data were deficient.

The Service Provider has not submitted system design documents, and accessibility and security aspects of the system have not been addressed. User acceptance testing of the system was conducted unilaterally by the Service Provider. 'Go-live' certificate for the e-Panjiyan IT application has not been issued as yet. There was no effective mechanism for measuring and ensuring achievement of the specified service level standards, due to the absence of a service level agreement with the Service Provider.

Raipur The 26 February 2021 (DINESH RAYBHANJI PATIL) Principal Accountant General (Audit) Chhattisgarh

Countersigned

New Delhi The 11 March 2021

(GIRISH CHANDRA MURMU) Comptroller and Auditor General of India

Appendix 6.1

(Referred to in paragraph 6.5.4.4)

	Bombay Stock Exchange (BSE)		Multi Commodity Exchange (MCX)		National Stock Exchange (NSE)		Total	
Year	Number of Transactions	Volume of transaction (in crore)	Number of Transactions	Volume of transaction (in crore)	Number of Transactions	Volume of transaction (in crore)	Number of Transactions	Volume of transaction (in crore)
2014-15	157	4,459.95	106	45,664.06	394	45,130.22	657	95,254.23
2015-16	152	3,460.90	100	75,675.59	379	43,475.43	631	1,22,611.92
2016-17	175	4,039.71	99	83,027.29	383	65,129.51	657	1,52,196.51
2017-18	195	5,233.46	87	35,297.14	429	37,343.18	711	77,873.78
2018-19	177	4,193.25	98	42,290.22	442	1,42,704.65	717	1,89,188.12
Total	856	21,387.27	490	2,81,954.30	2027	3,33,782.99	3,373	6,37,124.56

Appendix 6.2

S. No	RoF	Date of registration	Name of Partner	Amount of capital/Contribution of partner	SD leviable	SD levied	Short levy
1.	Durg	03-04-2018	Mangesh Naresh Vaidya & Yogesh Vaidya	₹ 1,02,000 (51,000 Each)	₹ 2,040	₹ 1,000	₹ 1,040
2.	Durg	13-03-2014	Abhinandan Developers	₹ 1,70,55,000 (Land)	₹ 3,41,100	₹ 1,000	₹ 3,40,100
3.	Durg	10-10-2014	Suraj Housing Project	₹ 25,00,000	₹ 5,000	₹ 1,000	₹ 4,000
4.	Bilaspur	19-05-2017	Badan Bus Service	27 Buses (Money value cannot be ascertained as no details/money value mentioned in deed)		₹ 5,000	
		Total			₹ 3,48,140	₹ 8,000	₹ 3,45,140

Appendix 6.3

(Referred to in paragraph 6.5.4.6)

(Amount in ₹)

SI. No.	SR	Number of pond given on lease	Period of lease	Multiplying factor	SD leviable	RF leviable	SD levied	RF levied	SD short	RF short
1.	Bilaspur	110	10	1.5	37,873	28,897	-	-	37,873	28,897
2.	Raigarh	264	10	1.5	1,26,591	94,751	-	-	1,26,591	94,751
3.	Durg	7	10	1.5	6,130	4,598	350	-	5,780	4,598
4.	Raipur	3	10	1.5	78,070	58,553	98,400	-	0	58,553
Total		384			2,48,664	1,86,799	98,750	0	1,70,244	1,86,799

(Referred to in paragraph 6.5.4.6)

Statement showing non-payment of Stamp Duty and Registration Fees on lease of Mobile Tower

							(Amount i	n lakh)
SI. No	Name of lessee	Period of Lease	Average Annual Rent	MF	Leviable SD	Levied SD	Leviable RF	Levied RF
1	2	3	4	5	6=(4)x(5)x 5 per cent	7	8=75 per cent of (6)	9
		Mur	nicipal Corp	oration.	Bilaspur			
1.	Dinesh Shukla	20	1.08	3	0.16	-	0.12	-
2.	Rakesh Pandey	20	1.20	3	0.18	-	0.13	-
3.	Ashok Sahu	20	1.02	3	0.15	-	0.11	-
4.	Suryakant Pandey	20	0.84	3	0.13	-	0.09	-
5.	Keja Bai	20	0.72	3	0.11	-	0.08	-
6.	Viswanath Dubey	20	1.20	3	0.18	-	0.14	-
7.	Francis Baddu Anthony	20	0.10	3	0.02	-	0.01	-
8.	Rajendra Kumar Pathak	20	0.96	3	0.14	-	0.11	-
9.	Kalyani Gupta	20	0.96	3	0.14	-	0.11	-
10.	Sayyed Abid	20	0.96	3	0.14	-	0.11	-
11.	Narayan Das	20	0.78	3	0.12	-	0.09	-
12.	Barat Ram Patel	20	1.08	3	0.16	-	0.12	-
13.	Ishak Khan	20	1.20	3	0.18	-	0.14	-
14.	Ramavatar Kashyap	20	1.02	3	0.15	-	0.11	-
15.	Devkumar Dubey	20	1.02	3	0.15	-	0.11	-
16.	Aruna Devi	20	1.02	3	0.15	-	0.11	-
17.	Sheikh Nawab	20	1.20	3	0.18	-	0.14	-
18.	Kranti Kumar Sinha	20	1.20	3	0.18	-	0.14	-
19.	Bharti Vasvani	20	1.20	3	0.18	-	0.14	-
20.	Madhuri Pandey	20	1.20	3	0.18	-	0.14	-
21.	Manish Tandon	20	1.08	3	0.16	-	0.12	-
22.	Nirmala Dahirey	20	0.96	3	0.14	-	0.11	-
23.	Laksmi Kashi	20	0.72	3	0.11	-	0.08	-
24.	Prasan Kumar Sharma	20	0.72	3	0.11	-	0.08	-
25.	Ram Manohar Dueny	20	0.72	3	0.11	-	0.08	-

26.	Satish Kumar	20	0.72	3	0.11	-	0.08	-
27.	Rajni Agarwal	20	0.72	3	0.11	-	0.08	-
28.	Manish Kumar	20	1.20	3	0.18	-	0.14	-
29.	Brij Mohan Lal Sah	20	1.54	3	0.23	-	0.17	-
30.	Anubha Vaid	20	1.20	3	0.18	-	0.14	-
		Mu	nicipal Corp	oration.	Raigarh			
31.	M/s Balaji Infraventures Pvt. Ltd (Grand Mall)	15	3.00	3	0.45	-	0.34	-
32.	Maya Balani	20	1.14	3	0.17	-	0.13	-
33.	Ashok Meher	20	0.72	3	0.11	-	0.08	-
34.	Rameshwari Patel	6	0.84	3	0.13	-	0.09	-
35.	Satish Agarwal	20	0.96	3	0.14	-	0.11	-
36.	Sadaram Sahu	20	0.48	3	0.07	-	0.05	-
37.	Jitaram Kathey	20	0.84	3	0.13	-	0.09	-
	Total				5.62	-	4.22	-

SROs	Amount received date in SRO	Amount	Challan number of amount deposited in bank	Challan date of amount deposited in bank	Delay days	Range of delay days	
	27-06-2016	26,737	19	01-07-2016	4		
	07-10-2016	14,220	2	25-10-2016	18		
	18-01-2017	10,524	26	23-01-2017	5		
	19-01-2017	10,756	35	23-01-2017	4		
	20-01-2017	8,526	29	23-01-2017	3		
	27-01-2017	20,188	4	31-01-2017	4		
	28-01-2017	7,560	5	31-01-2017	3		
	06-02-2017	23,418	1	10-02-2017	4		
	07-02-2017	27,629	8	10-02-2017	3		
	23-02-2017	14,406	3	03-03-2017	8		
D1'1' 1	25-02-2017	6,742	6	03-03-2017	6	2 . 10	
Bhilaigarh	27-02-2017	35,141	4	03-03-2017	4	3 to 18	
	28-02-2017	21,707	5	03-03-2017	3		
	26-05-2017	44,364	5	30-05-2017	4		
	27-05-2017	4,190	9	30-05-2017	3		
	14-06-2017	23,294	2	22-06-2017	8		
	15-06-2017	27,296	7	23-06-2017	8		
	19-06-2017	29,165	3	22-06-2017	3		
	24-08-2017	4,570	2	28-08-2017	4		
	28-03-2018	45,255	8	31-03-2018	3		
	20-12-2018	5,542	1	24-12-2018	4		
	21-12-2018	14,345	5	24-12-2018	3		
	18-08-2017	83,117	41	23-08-2017	5		
	16-02-2018	1,59,441	29	21-02-2018	5		
	29-05-2018	1,41,768	60	01-06-2018	3		
DI	20-12-2018	84,347	90	24-12-2018	4	2	
Dhamtari	07-05-2019	88,857	192	13-05-2019	6	3 to 6	
	08-05-2019	55,476	191	13-05-2019	5		
	09-05-2019	66,439	190	13-05-2019	4		
	25-07-2019	1,11,240	127	29-07-2019	4		
D	25-02-2016	1,04,061	66	29-02-2016	4	2.5	
Bemetara	22-04-2016	28,368	79	25-04-2016	3	3 to 5	

Appendix 6.5 (Referred to in paragraph 6.5.4.7)

	27-05-2016	1,23,263	33	30-05-2016	3	
	21-07-2017	40,148	4	25-07-2017	4	
	28-03-2018	1,27,654	30	31-03-2018	3	
	25-05-2018	86,813	9	28-05-2018	3	
	27-07-2018	19,063	27	30-07-2018	3	
	08-08-2019	1,93,104	16	13-08-2019	5	
	03-10-2016	40,838	8	06-10-2016	3	
	03-10-2016	96,836	7	06-10-2016	3	
	27-10-2016	43,290	10	02-11-2016	6	
	28-10-2016	1,15,041	11	02-11-2016	5	
	26-05-2017	1,16,007	6	29-05-2017	3	
	26-05-2017	63,580	9	29-05-2017	3	
	25-11-2017	10,212	3	28-11-2017	3	
_	26-02-2018	91,517	7	01-03-2018	3	
Patan	29-05-2018	1,57,684	11	01-06-2018	3	3 to 6
	26-06-2018	1,35,009	2	02-07-2018	6	
	29-06-2018	22,570	3	02-07-2018	3	
	28-08-2018	17,551	2	01-09-2018	4	
	29-08-2018	45,960	3	01-09-2018	3	
	28-09-2018	77,861	4	03-10-2018	5	
	29-09-2018	14,340	5	03-10-2018	4	
	29-05-2019	85,730	4	01-06-2019	3	
	22-12-2017	38,272	2	26-12-2017	4	
	11-01-2018	145	7	15-01-2018	4	
	23-01-2018	71,945	14	03-02-2018	11	
	24-01-2018	510	15	03-02-2018	10	
	25-01-2018	359	16	03-02-2018	9	
	27-01-2018	820	17	03-02-2018	7	
Kurud	29-01-2018	1,316	18	03-02-2018	5	3 to 10
	30-01-2018	175	19	03-02-2018	4	
	27-04-2018	29,555	8	01-05-2018	4	
	25-05-2018	1,47,448	16	29-05-2018	4	
	24-08-2018	60,944	3	28-08-2018	4	
	22-11-2018	12,722	23	26-11-2018	4	
	20-12-2018	95,355	10	24-12-2018	4	
	04-05-2016	27,614		18-05-2016	14	
Gharghoda	05-05-2016	1,304		18-05-2016	13	3 to 14
Unarghoua						

27-03-2018 50,528 31-03-2018 4 28-03-2018 81,526 31-03-2018 3 08-12-2017 8,280 15-01-2018 38 28-12-2017 1,61,770 06-01-2018 9 28-12-2017 1,68,057 03-01-2018 6 28-12-2017 1,61,770 06-01-2018 9 31-03-2018 4,987 05-04-2018 5 31-03-2018 70,545 05-04-2018 5 31-03-2018 6,80,138 05-04-2018 5 31-03-2018 6,13,688 05-04-2018 5 31-03-2018 24,067 05-04-2018 5 31-03-2018 24,067 05-04-2018 5 31-03-2018 24,067 05-04-2018 5 31-03-2018 24,067 05-04-2018 5 31-03-2018 24,067 05-04-2018 5 31-03-2018 28,095 05-04-2018 5 31-03-2018 28,095 05-04-2018 5 31-03-20				 	1	
12-05-2016 5,998 18-05-2016 6 13-05-2016 17,333 18-05-2016 5 17-05-2016 40,106 24-05-2016 7 18-05-2016 7,910 24-05-2016 6 19-05-2016 27,964 24-05-2016 4 23-05-2016 36,463 27-05-2016 4 23-05-2016 36,463 27-05-2016 3 25-05-2016 58,227 31-05-2016 6 26-05-2016 32,411 31-05-2018 3 03-03-2018 28,948 09-03-2018 3 03-03-2018 20,575 06-03-2018 3 27-03-2018 50,528 31-03-2018 4 28-03-2018 81,526 31-03-2018 4 28-03-2018 81,526 31-03-2018 3 28-12-2017 1,61,770 06-01-2018 9 28-12-2017 1,68,057 03-01-2018 6 28-12-2017 1,68,057 03-01-2018 5 31-03-2018 <td></td> <td>5</td> <th>3,379</th> <td>18-05-2016</td> <td>9</td> <td></td>		5	3,379	18-05-2016	9	
13-05-2016 17,333 18-05-2016 5 17-05-2016 40,106 24-05-2016 7 18-05-2016 7,910 24-05-2016 6 19-05-2016 27,964 24-05-2016 4 23-05-2016 36,463 27-05-2016 4 24-05-2016 31,694 27-05-2016 3 25-05-2016 58,227 31-05-2016 6 26-05-2016 32,411 31-05-2016 5 26-05-2016 32,411 31-05-2018 3 06-03-2018 28,948 09-03-2018 3 23-03-2018 20,575 06-03-2018 3 23-03-2018 50,528 31-03-2018 4 28-03-2018 81,526 31-03-2018 4 28-03-2018 81,526 31-03-2018 3 28-12-2017 1,61,770 06-01-2018 9 28-12-2017 1,68,057 03-01-2018 5 31-03-2018 4,987 05-04-2018 5 31-03-2018		5 1	13,282	18-05-2016	7	
17-05-2016 40,106 24-05-2016 7 18-05-2016 7,910 24-05-2016 6 19-05-2016 27,964 24-05-2016 5 20-05-2016 26,108 24-05-2016 4 23-05-2016 36,463 27-05-2016 4 24-05-2016 31,694 27-05-2016 3 25-05-2016 58,227 31-05-2016 6 26-05-2016 32,411 31-05-2016 5 06-03-2018 28,948 09-03-2018 3 03-03-2018 20,575 06-03-2018 3 23-03-2018 43,246 26-03-2018 3 27-03-2018 50,528 31-03-2018 4 28-03-2018 81,526 31-03-2018 3 28-12-2017 1,61,770 06-01-2018 9 31-03-2018 4,987 05-04-2018 5 31-03-2018 4,987 05-04-2018 5 31-03-2018 7,545 05-04-2018 5 31-03-2018		5	5,998	18-05-2016	6	
I8-05-2016 7,910 24-05-2016 6 19-05-2016 27,964 24-05-2016 5 20-05-2016 26,108 24-05-2016 4 23-05-2016 36,463 27-05-2016 4 24-05-2016 31,694 27-05-2016 3 25-05-2016 58,227 31-05-2016 5 26-05-2016 32,411 31-05-2016 5 06-03-2018 28,948 09-03-2018 3 03-03-2018 20,575 06-03-2018 3 03-03-2018 20,575 06-03-2018 3 27-03-2018 50,528 31-03-2018 4 28-03-2018 81,526 31-03-2018 3 08-12-2017 1,61,770 06-01-2018 9 28-12-2017 1,61,770 06-01-2018 9 31-03-2018 4,987 05-04-2018 5 31-03-2018 70,545 05-04-2018 5 31-03-2018 6,13,688 05-04-2018 5 31-03-2018 <td></td> <td>5 1</td> <th>17,333</th> <td>18-05-2016</td> <td>5</td> <td></td>		5 1	17,333	18-05-2016	5	
19-05-2016 27,964 24-05-2016 5 20-05-2016 26,108 24-05-2016 4 23-05-2016 36,463 27-05-2016 4 24-05-2016 31,694 27-05-2016 3 25-05-2016 58,227 31-05-2016 6 26-05-2016 32,411 31-05-2016 5 06-03-2018 28,948 09-03-2018 3 03-03-2018 20,575 06-03-2018 3 27-03-2018 50,528 31-03-2018 4 28-03-2018 81,526 31-03-2018 3 08-12-2017 1,61,770 06-01-2018 9 28-12-2017 1,61,770 06-01-2018 9 31-03-2018 4,987 05-04-2018 5 31-03-2018 70,545 05-04-2018 5 31-03-2018 6,13,688 05-04-2018 5 31-03-2018 6,13,688 05-04-2018 5 31-03-2018 6,13,688 05-04-2018 5 31-03-20		5 4	40,106	24-05-2016	7	
20-05-2016 26,108 24-05-2016 4 23-05-2016 36,463 27-05-2016 4 24-05-2016 31,694 27-05-2016 3 25-05-2016 58,227 31-05-2016 6 26-05-2016 32,411 31-05-2016 5 06-03-2018 28,948 09-03-2018 3 03-03-2018 20,575 06-03-2018 3 27-03-2018 43,246 26-03-2018 3 27-03-2018 50,528 31-03-2018 4 28-03-2018 81,526 31-03-2018 3 08-12-2017 8,280 15-01-2018 38 28-12-2017 1,61,770 06-01-2018 9 28-12-2017 1,61,770 06-01-2018 9 31-03-2018 4,987 05-04-2018 5 31-03-2018 6,80,138 05-04-2018 5 31-03-2018 6,80,138 05-04-2018 5 31-03-2018 6,80,138 05-04-2018 5 31-03-20		5	7,910	24-05-2016	6	
23-05-2016 36,463 27-05-2016 4 24-05-2016 31,694 27-05-2016 3 25-05-2016 58,227 31-05-2016 6 26-05-2016 32,411 31-05-2016 5 06-03-2018 28,948 09-03-2018 3 03-03-2018 20,575 06-03-2018 3 27-03-2018 43,246 26-03-2018 3 27-03-2018 50,528 31-03-2018 4 28-03-2018 81,526 31-03-2018 3 28-12-2017 1,61,770 06-01-2018 9 28-12-2017 1,61,770 06-01-2018 9 28-12-2017 1,61,770 06-01-2018 9 31-03-2018 4,987 05-04-2018 5 31-03-2018 70,545 05-04-2018 5 31-03-2018 6,13,688 05-04-2018 5 31-03-2018 6,13,688 05-04-2018 5 31-03-2018 28,031 05-04-2018 5 31-03-20		5 2	27,964	24-05-2016	5	
24-05-2016 31,694 27-05-2016 3 25-05-2016 58,227 31-05-2016 6 26-05-2016 32,411 31-05-2016 5 06-03-2018 28,948 09-03-2018 3 03-03-2018 20,575 06-03-2018 3 23-03-2018 43,246 26-03-2018 3 27-03-2018 50,528 31-03-2018 4 28-03-2018 81,526 31-03-2018 3 28-12-2017 1,61,770 06-01-2018 9 28-12-2017 1,61,770 06-01-2018 9 31-03-2018 4,987 05-04-2018 5 31-03-2018 70,545 05-04-2018 5 31-03-2018 6,13,688 05-04-2018 5 31-03-2018 24,067 05-04-2018 5 31-03-2018 24,067 05-04-2018 5 31-03-2018 24,067 05-04-2018 5 31-03-2018 24,067 05-04-2018 5 31-03-2018 </td <td></td> <td>5 2</td> <th>26,108</th> <td>24-05-2016</td> <td>4</td> <td></td>		5 2	26,108	24-05-2016	4	
25-05-2016 58,227 31-05-2016 6 26-05-2016 32,411 31-05-2016 5 06-03-2018 28,948 09-03-2018 3 03-03-2018 20,575 06-03-2018 3 23-03-2018 43,246 26-03-2018 3 27-03-2018 50,528 31-03-2018 4 28-03-2018 81,526 31-03-2018 4 28-03-2018 81,526 31-03-2018 3 28-12-2017 1,61,770 06-01-2018 9 28-12-2017 1,66,057 03-01-2018 6 28-12-2017 1,61,770 06-01-2018 9 31-03-2018 4,987 05-04-2018 5 31-03-2018 70,545 05-04-2018 5 31-03-2018 6,80,138 05-04-2018 5 31-03-2018 6,13,688 05-04-2018 5 31-03-2018 24,067 05-04-2018 5 31-03-2018 24,067 05-04-2018 5 31-03-20		5 3	36,463	27-05-2016	4	
26-05-2016 32,411 31-05-2016 5 06-03-2018 28,948 09-03-2018 3 03-03-2018 20,575 06-03-2018 3 23-03-2018 43,246 26-03-2018 3 27-03-2018 50,528 31-03-2018 4 28-03-2018 81,526 31-03-2018 3 08-12-2017 8,280 15-01-2018 38 28-12-2017 1,61,770 06-01-2018 9 28-12-2017 1,61,770 06-01-2018 9 31-03-2018 4,987 05-04-2018 5 31-03-2018 70,545 05-04-2018 5 31-03-2018 6,80,138 05-04-2018 5 31-03-2018 6,13,688 05-04-2018 5 31-03-2018 28,031 05-04-2018 5 31-03-2018 28,031 05-04-2018 5 31-03-2018 28,031 05-04-2018 5 31-03-2018 28,095 05-04-2018 5 31-03-2018		5 3	31,694	27-05-2016	3	
06-03-2018 28,948 09-03-2018 3 03-03-2018 20,575 06-03-2018 3 23-03-2018 43,246 26-03-2018 3 27-03-2018 50,528 31-03-2018 4 28-03-2018 81,526 31-03-2018 3 08-12-2017 8,280 15-01-2018 38 28-12-2017 1,61,770 06-01-2018 9 28-12-2017 1,66,057 03-01-2018 6 28-12-2017 1,61,770 06-01-2018 9 31-03-2018 4,987 05-04-2018 5 31-03-2018 70,545 05-04-2018 5 31-03-2018 6,80,138 05-04-2018 5 31-03-2018 6,13,688 05-04-2018 5 31-03-2018 28,031 05-04-2018 5 31-03-2018 28,031 05-04-2018 5 31-03-2018 28,095 05-04-2018 5 31-03-2018 28,095 05-04-2018 5 31-03-20		5 5	58,227	31-05-2016	6	
03-03-2018 20,575 06-03-2018 3 Bilha 23-03-2018 43,246 26-03-2018 3 3 to 27-03-2018 50,528 31-03-2018 4 2 2 3 1 0 1		5 3	32,411	31-05-2016	5	
Bilha 23-03-2018 43,246 26-03-2018 3 3 to 27-03-2018 50,528 31-03-2018 4 28-03-2018 81,526 31-03-2018 3 08-12-2017 8,280 15-01-2018 38 28-12-2017 1,61,770 06-01-2018 9 28-12-2017 1,68,057 03-01-2018 6 28-12-2017 1,61,770 06-01-2018 9 31-03-2018 4,987 05-04-2018 5 31-03-2018 6,80,138 05-04-2018 5 31-03-2018 6,13,688 05-04-2018 5 31-03-2018 6,13,688 05-04-2018 5 31-03-2018 6,13,688 05-04-2018 5 31-03-2018 24,067 05-04-2018 5 31-03-2018 24,067 05-04-2018 5 31-03-2018 24,067 05-04-2018 5 31-03-2018 28,095 05-04-2018 5 31-03-2018 28,095 05-04-2018 <		3 2	28,948	09-03-2018	3	
27-03-2018 50,528 31-03-2018 4 28-03-2018 81,526 31-03-2018 3 08-12-2017 8,280 15-01-2018 38 28-12-2017 1,61,770 06-01-2018 9 28-12-2017 1,68,057 03-01-2018 6 28-12-2017 1,61,770 06-01-2018 9 31-03-2018 4,987 05-04-2018 5 31-03-2018 70,545 05-04-2018 5 31-03-2018 6,80,138 05-04-2018 5 31-03-2018 6,13,688 05-04-2018 5 31-03-2018 6,13,688 05-04-2018 5 31-03-2018 24,067 05-04-2018 5 31-03-2018 24,067 05-04-2018 5 31-03-2018 24,067 05-04-2018 5 31-03-2018 24,067 05-04-2018 5 31-03-2018 28,095 05-04-2018 5 26-04-2018 16,90,593 01-05-2018 5		3 2	20,575	06-03-2018	3	
28-03-2018 81,526 31-03-2018 3 08-12-2017 8,280 15-01-2018 38 28-12-2017 1,61,770 06-01-2018 9 28-12-2017 1,68,057 03-01-2018 6 28-12-2017 1,61,770 06-01-2018 9 31-03-2018 4,987 05-04-2018 5 31-03-2018 70,545 05-04-2018 5 31-03-2018 6,80,138 05-04-2018 5 31-03-2018 6,13,688 05-04-2018 5 31-03-2018 28,031 05-04-2018 5 31-03-2018 24,067 05-04-2018 5 31-03-2018 24,067 05-04-2018 5 31-03-2018 24,067 05-04-2018 5 31-03-2018 28,095 05-04-2018 5 31-03-2018 26,095 05-04-2018 5 26-04-2018 16,90,593 01-05-2018 5	Bilha	3 4	43,246	26-03-2018	3	3 to 4
08-12-2017 8,280 15-01-2018 38 28-12-2017 1,61,770 06-01-2018 9 28-12-2017 1,68,057 03-01-2018 6 28-12-2017 1,61,770 06-01-2018 9 31-03-2018 4,987 05-04-2018 5 31-03-2018 6,80,138 05-04-2018 5 31-03-2018 6,13,688 05-04-2018 5 31-03-2018 6,13,688 05-04-2018 5 31-03-2018 6,13,688 05-04-2018 5 31-03-2018 28,031 05-04-2018 5 31-03-2018 28,031 05-04-2018 5 31-03-2018 28,031 05-04-2018 5 31-03-2018 28,095 05-04-2018 5 31-03-2018 24,067 05-04-2018 5 31-03-2018 28,095 05-04-2018 5 26-04-2018 16,90,593 01-05-2018 5		3 5	50,528	31-03-2018	4	
28-12-2017 1,61,770 06-01-2018 9 28-12-2017 1,68,057 03-01-2018 6 28-12-2017 1,61,770 06-01-2018 9 31-03-2018 4,987 05-04-2018 5 31-03-2018 70,545 05-04-2018 5 31-03-2018 6,80,138 05-04-2018 5 31-03-2018 3,40,406 05-04-2018 5 31-03-2018 6,13,688 05-04-2018 5 31-03-2018 28,031 05-04-2018 5 31-03-2018 24,067 05-04-2018 5 31-03-2018 24,067 05-04-2018 5 31-03-2018 28,095 05-04-2018 5 31-03-2018 28,095 05-04-2018 5 31-03-2018 28,095 05-04-2018 5 31-03-2018 16,90,593 01-05-2018 5		3 8	81,526	31-03-2018	3	
28-12-2017 1,68,057 03-01-2018 6 28-12-2017 1,61,770 06-01-2018 9 31-03-2018 4,987 05-04-2018 5 31-03-2018 70,545 05-04-2018 5 31-03-2018 6,80,138 05-04-2018 5 31-03-2018 6,80,138 05-04-2018 5 31-03-2018 6,13,688 05-04-2018 5 31-03-2018 6,13,688 05-04-2018 5 31-03-2018 28,031 05-04-2018 5 31-03-2018 28,031 05-04-2018 5 31-03-2018 28,095 05-04-2018 5 31-03-2018 28,095 05-04-2018 5 31-03-2018 28,095 05-04-2018 5 31-03-2018 28,095 05-04-2018 5 26-04-2018 16,90,593 01-05-2018 5		7	8,280	15-01-2018	38	
28-12-2017 1,61,770 06-01-2018 9 31-03-2018 4,987 05-04-2018 5 31-03-2018 70,545 05-04-2018 5 31-03-2018 6,80,138 05-04-2018 5 31-03-2018 6,80,138 05-04-2018 5 31-03-2018 6,13,688 05-04-2018 5 31-03-2018 6,13,688 05-04-2018 5 31-03-2018 28,031 05-04-2018 5 31-03-2018 24,067 05-04-2018 5 31-03-2018 24,067 05-04-2018 5 31-03-2018 28,095 05-04-2018 5 26-04-2018 16,90,593 01-05-2018 5		7 1,6	61,770	06-01-2018	9	
31-03-2018 4,987 05-04-2018 5 31-03-2018 70,545 05-04-2018 5 31-03-2018 70,545 05-04-2018 5 31-03-2018 6,80,138 05-04-2018 5 31-03-2018 6,80,138 05-04-2018 5 31-03-2018 3,40,406 05-04-2018 5 31-03-2018 6,13,688 05-04-2018 5 31-03-2018 28,031 05-04-2018 5 31-03-2018 28,031 05-04-2018 5 31-03-2018 28,095 05-04-2018 5 31-03-2018 28,095 05-04-2018 5 26-04-2018 16,90,593 01-05-2018 5		7 1,6	,68,057	03-01-2018	6	
31-03-2018 70,545 05-04-2018 5 31-03-2018 6,80,138 05-04-2018 5 31-03-2018 3,40,406 05-04-2018 5 31-03-2018 3,40,406 05-04-2018 5 31-03-2018 6,13,688 05-04-2018 5 31-03-2018 28,031 05-04-2018 5 31-03-2018 28,031 05-04-2018 5 31-03-2018 28,095 05-04-2018 5 31-03-2018 24,067 05-04-2018 5 26-04-2018 16,90,593 01-05-2018 5		7 1,6	,61,770	06-01-2018	9	
31-03-2018 6,80,138 05-04-2018 5 31-03-2018 3,40,406 05-04-2018 5 31-03-2018 3,40,406 05-04-2018 5 31-03-2018 6,13,688 05-04-2018 5 31-03-2018 28,031 05-04-2018 5 31-03-2018 24,067 05-04-2018 5 31-03-2018 24,067 05-04-2018 5 31-03-2018 24,067 05-04-2018 5 26-04-2018 16,90,593 01-05-2018 5		3	4,987	05-04-2018	5	
31-03-2018 3,40,406 05-04-2018 5 31-03-2018 6,13,688 05-04-2018 5 31-03-2018 6,13,688 05-04-2018 5 31-03-2018 28,031 05-04-2018 5 31-03-2018 24,067 05-04-2018 5 31-03-2018 24,067 05-04-2018 5 26-04-2018 16,90,593 01-05-2018 5		3 7	70,545	05-04-2018	5	
31-03-2018 6,13,688 05-04-2018 5 31-03-2018 28,031 05-04-2018 5 31-03-2018 24,067 05-04-2018 5 31-03-2018 24,067 05-04-2018 5 31-03-2018 28,095 05-04-2018 5 26-04-2018 16,90,593 01-05-2018 5		3 6,8	,80,138	05-04-2018	5	
31-03-2018 28,031 05-04-2018 5 31-03-2018 24,067 05-04-2018 5 31-03-2018 28,095 05-04-2018 5 26-04-2018 16,90,593 01-05-2018 5		3 3,4	,40,406	05-04-2018	5	
Raipur 31-03-2018 24,067 05-04-2018 5 5 to 31-03-2018 28,095 05-04-2018 5 26-04-2018 16,90,593 01-05-2018 5		3 6,1	13,688	05-04-2018	5	
31-03-2018 28,095 05-04-2018 5 26-04-2018 16,90,593 01-05-2018 5		3 2	28,031	05-04-2018	5	
26-04-2018 16,90,593 01-05-2018 5	Raipur	3 2	24,067	05-04-2018	5	5 to 78
		3 2	28,095	05-04-2018	5	
27-04-2018 12 21 827 03 05 2018 6		3 16,9	,90,593	01-05-2018	5	
27-04-2010 12,21,027 03-03-2010 0		3 12,2	,21,827	03-05-2018	6	
08-05-2018 25,130 14-05-2018 6		3 2	25,130	14-05-2018	6	
08-05-2018 33,500 14-05-2018 6		3 3	33,500	14-05-2018	6	
08-05-2018 18,650 14-05-2018 6		3 1	18,650	14-05-2018	6	
08-05-2018 66,900 14-05-2018 6		3 6	66,900	14-05-2018	6	
08-05-2018 86,900 14-05-2018 6		3 8	86,900	14-05-2018	6	
17-05-2018 10,74,675 25-05-2018 8		3 10,7	,74,675	25-05-2018	8	
17-05-2018 15,980 23-05-2018 6		3 1	15,980	23-05-2018	6	

01-03-2019 21-02-2019	11,277 26,830	06-03-2019 27-02-2019	5 6	
28-01-2019	22,355	02-02-2019	5	
18-04-2019	15,68,264	24-04-2019	6	
29-03-2019	53,170	08-04-2019	10	
18-03-2019	1,01,810	27-03-2019	9	
05-03-2019	6,75,889	28-03-2019	23	
01-03-2019	22,550	15-03-2019	14	
06-12-2018	96,373	22-02-2019	78	
21-01-2019	20,810	15-02-2019	25	
08-01-2019	12,888	24-01-2019	16	
08-01-2019	11,785	24-01-2019	16	
08-01-2019	23,940	24-01-2019	16	
06-12-2018	1,98,737	11-12-2018	5	
06-12-2018	91,63,688	24-12-2018	18	
28-11-2018	2,47,134	21-12-2018	23	
06-11-2018	1,08,145	25-11-2018	19	
14-11-2018	11,01,801	26-11-2018	12	
13-11-2018	10,06,243	22-11-2018	9	
06-11-2018	19,04,480	22-11-2018	16	
17-10-2018	31,27,091	22-10-2018	5	
06-11-2018	1,08,145	22-11-2018	16	
11-10-2018	60,375	16-10-2018	5	
11-10-2018	59,050	16-10-2018	5	
19-09-2018	74,250	24-09-2018	5	
30-08-2018	24,025	06-09-2018	7	
08-06-2018	1,24,857	26-06-2018	18	
26-05-2018	11,64,217	02-06-2018	7	

(Referred to in paragraph 6.5.4.8 (a))

Statement showing the Details of e-stamps not cancelled before refund.

				(Ame	ount in ₹)
S.No.	e-Stamp UIN	Date of purchase of stamp	Date of refund	Amount of stamp	Amount deducted
		DR, Bilaspur			
1.	IN-CG00916077936794N	27-05-2015	28-09-2015	89,250	8,925
2.	IN-CG00916050760672N	27-05-2015	28-09-2015	55,800	5,580
3.	IN-CG00916067869924N	27-05-2015	28-09-2015	74,900	7,490
4.	IN-CG00932052001070N	30-05-2015	10-12-2015	1,52,250	15,225
5.	IN-CG00605112691336N	18-02-2015	12-12-2015	950	95
6.	IN-CG00605093975256N	18-02-2015	12-12-2015	950	95
7.	IN-CG00711179933711N	30-03-2015	12-12-2015	1,000	100
8.	IN-CG04584582105639P	23-02-2017	04-03-2017	22,56,543	2,25,654
9.	IN-CG03908872092636O	23-09-2016	18-04-2017	12,000	1,200
10.	IN-CG04727158662503P	22-03-2017	19-06-2017	26,000	2,600
11.	IN-CG04423160376411P	20-01-2017	27-06-2017	5,000	500
12.	IN-CG04952731778888P	26-04-2017	29-06-2017	23,900	2,390
13.	IN-CG05085355023381P	23-05-2017	10-07-2017	58,000	5,800
14.	IN-CG04866686117100P	11-04-2017	18-07-2017	7,100	710
15.	IN-CG05125741347382P	30-05-2017	28-07-2017	4,870	487
16.	IN-CG05247780489175P	21-06-2017	11-09-2017	10,000	1,000
17.	IN-CG05313060629407P	30-06-2017	11-09-2017	76,750	7,675
18.	IN-CG05313035213394P	30-06-2017	11-09-2017	77,000	7,700
19.	IN-CG05399560761997P	17-07-2017	11-09-2017	27,510	2,751
20.	IN-CG05376105987086P	11-07-2017	29-11-2017	1,81,200	18,120
21.	IN-CG04906888130265P	19-04-2017	20-12-2017	44,600	4,460
22.	IN-CG05473706482298P	28-07-2017	26-12-2017	73,200	7,320
23.	IN-CG04929872166412P	22-04-2017	28-12-2017	32,950	3,295
24.	IN-CG04808922662912P	31-03-2017	10-01-2018	3,25,000	32,500
25.	IN-CG05765967035465P	21-09-2017	18-01-2018	47,410	4,741
26.	IN-CG04726675555405P	22-05-2017	03-02-2018	1,72,536	17,254
27.	IN-CG04922623412118P	21-04-2017	07-02-2018	10,000	1,000
28.	IN-CG06493545542438Q	15-01-2018	16-02-2018	10,000	1,000
29.	IN-CG06073591172534P	15-11-2017	16-02-2018	6,24,000	62,400
30.	IN-CG05025264589075P	12-05-2017	16-02-2018	25,000	2,500

31.	IN-CG06320055688234P	21-12-2017	20-02-2018	3,82,650	38,265
32.	IN-CG06691129376652Q	09-02-2018	15-03-2018	2,09,150	20,915
33.	IN-CG06480082814005Q	12-01-2018	20-03-2018	5,400	540
34.	IN-CG06835613386845Q	27-02-2018	11-04-2018	20,800	2,080
35.	IN-CG05327620764055P	03-07-2017	01-05-2018	69,150	6,915
36.	IN-CG05940995510671P	25-10-2017	14-05-2018	13,520	1,352
37.	IN-CG07181262125029Q	05-04-2018	06-06-2018	6,000	600
38.	IN-CG06273488164040P	14-12-2017	06-06-2018	1,37,500	13,750
39.	IN-CG06210245985597P	05-12-2017	06-07-2018	52,260	5,226
40.	IN-CG06211120793615P	05-12-2017	07-07-2018	17,200	1,720
41.	IN-CG05789592984270P	25-09-2017	07-07-2018	20,000	2,000
42.	IN-CG06413497972759Q	04-01-2018	07-07-2018	43,250	4,325
43.	IN-CG06413522082250Q	04-01-2018	07-07-2018	73,500	7,350
44.	IN-CG07476902855796Q	11-05-2018	07-07-2018	2,60,000	26,000
45.	IN-CG07108456875314Q	28-03-2018	07-07-2018	89,500	8,950
46.	IN-CG06205942552946P	04-12-2017	30-07-2018	1,49,020	14,902
47.	IN-CG07033135006923Q	22-03-2018	13-08-2018	46,550	4,655
48.	IN-CG07578099039345Q	23-05-2018	25-08-2018	50,000	5,000
49.	IN-CG05260768732514P	23-01-2017	25-08-2018	1,04,300	10,430
50.	IN-CG08127978867533Q	23-07-2018	27-08-2018	9,200	920
51.	IN-CG07660527439477Q	31-05-2017	31-08-2018	29,720	2,927
52.	IN-CG07625252765169Q	28-05-2018	13-09-2018	1,64,000	16,400
53.	IN-CG07924390396743Q	29-06-2018	03-10-2018	1,80,000	18,000
54.	IN-CG08257313465469Q	06-08-2018	05-10-2018	51,600	5,160
55.	IN-CG07387733699345Q	01-05-2018	16-10-2018	12,350	1,235
56.	IN-CG07387761908938Q	01-05-2018	16-10-2018	87,750	8,775
57.	IN-CG07386519722819Q	01-05-2018	16-10-2018	42,000	4,200
58.	IN-CG08473212373495Q	05-09-2018	27-10-2018	54,940	5,494
59.	IN-CG07660527439477Q	31-05-2018	29-10-2018	29,720	2,972
60.	IN-CG06746821534051Q	19-02-2018	30-10-2018	27,950	2,795
61.	IN-CG07639069973037Q	29-05-2018	14-12-2018	1,85,600	18,560
62.	IN-CG09056942601787Q	03-12-2018	07-01-2019	7,950	795
63.	IN-CG06518139390521Q	18-01-2018	07-01-2019	19,000	1,900
64.	IN-CG07701890304520Q	05-06-2018	09-01-2019	8,065	807
65.	IN-CG07590158285713Q	24-05-2018	21-01-2019	18,750	1,875
66.	IN-CG05490378335601P	31-07-2017	10-02-2019	1,000	100
67.	IN-CG09061472626954Q	03-12-2018	23-02-2019	5,200	520
68.	IN-CG08616109632427Q	25-09-2018	23-02-2019	24,450	2,445
69.	IN-CG10219420731628R	15-03-2019	15-03-2019	1,000	100

Audit Report f	for the year	ended 31	March 2019	on Revenue Sector
----------------	--------------	----------	------------	-------------------

70.	IN-CG09271826532946Q	31-12-2018	03-05-2019	12,960	1,296
71.	IN-CG07860334020053Q	21-06-2018	15-05-2019	50,000	5,000
72.	IN-CG09261025914026Q	29-12-2018	15-05-2019	2,34,000	23,400
73.	IN-CG09768030314180R	12-02-2019	20-05-2019	2,150	215
74.	IN-CG09758934747127R	11-02-2019	30-05-2019	69,000	6,900
75.	IN-CG10023629651820R	01-03-2019	30-05-2019	1,77,200	17,720
76.	IN-CG08771527427570Q	13-10-2018	30-05-2019	57,800	5,780
77.	IN-CG10424774592464R	29-03-2019	12-06-2019	26,900	2,690
78.	IN-CG08549276513183Q	17-09-2018	21-06-2019	54,750	5,475
79.	IN-CG09385730391131R	10-01-2019	21-06-2019	25,000	2,500
80.	IN-CG10156254178489R	12-03-2019	12-07-2019	7,850	785
81.	IN-CG10218470929763R	NA	12-07-2019	1,620	162
		DR, Dhamtari			
82.	IN-CG09980990052418R	27-02-2019		6,000	600
83.	IN-CG11590597581172R	01-07-2019		12,320	1,232
84.	IN-CG10398661981995R	28-03-2019		1,18,150	11,815
85.	IN-CG10453092924548R	30-03-2019		20,500	2,050
86.	IN-CG10641004213233R	16-04-2019		12,100	1,210
87.	IN-CG11951626599754R	25-07-2019		60,000	6,000
	Total			81,63,964	8,16,352

Appendix 6.7
(Referred to in paragraph $6.5.4.8(b)$)

				(Am	nount in ₹)
S. No.	Registration No.	Date of registration	Generated RF by e- panjiyan	Collected and remitted amount by SR	Less Deposited amount
1.	CG4808103102019008	03-10-2019	63,040	48,560	14,480
2.	CG4807411092019034	05-10-2019	40,000	25,310	14,690
3.	CG4807430102019019	30-10-2019	47,800	23,900	23,900
4.	CG4808106092019034	06-09-2019	23,200	16,240	6,960
5.	CG4807413092019011	13-09-2019	34,430	30,220	4,210
6.	CG4807417092019005	17-09-2019	14,250	1,650	12,600
7.	CG4807424092019017	24-09-2019	22,000	12,000	10,000
	Total		2,44,720	1,57,880	86,840

Appendix 6.8 (Referred to in paragraph 6.5.4.9 (a)) Irregular Release Deed

(12110000000000000000000000000000000000	(Amount	in	lakh)
---	---------	----	-------

SI.	Document No./			Marke	t value	SD	SD
No.	date	Location of property	Area	As per Audit	As per SR	leviable	levied
1.	786/25.01.2017	Kh. No. 389, Bitukuli, PHN-18, RIC- Bilha, Bilaspur	1.064 ha.	11.40	11.40	0.71	0.06
2.	156/05.05.2017	Kh. No. 374/11, 12, 13, 380/16, Bodri, PHN -1, Bilha	0.567 ha.	61.24	61.24	3.83	0.31
3.	210/17.05.2017	Kh. No. 29/12, Ward No 13, Bilha	185.87 sq.mt.	23.18	23.18	1.39	0.12
4.	120/26.04.2017	Kh. No. 490/4, Bodri, PHN -1, Bilha	0.121 ha.	31.22	31.22	1.95	0.16
5.	119/26.04.2017	Kh. No. 374/10, Bodri, PHN-1, Bilha	0.154 ha.	39.74	39.74	2.48	0.20
6.	86/20.04.2017	Kh. No. 29/28, Ward No 13 Bilha	485.78 sq.mt.	20.91	20.91	1.09	0.10
	То	tal		187.69	187.69	11.45	0.95

(Referred to in paragraph 6.5.4.9 (a))

Dissolution of partnership

		Decourse out No. /		Data of		Marke	t Value	SD	CD	RF	DE
Sl. No	SROs	Document No./ date	Name of partners	Date of dissolution	Area		As per SR	SD leviable	SD levied	RF leviable	RF levied
1.	Patan	780/06.06.2015	SmtNandiniSharma and others(seven members)	13.05.2015	0.290 ha.	183.03	0.00	11.44	0.12	1.47	0.88
2.	Raigarh	2774/05.03.2016	Ramesh Kumar Agrawal & Vijay Kumar Agrawal	05.03.2016	20 <i>per cent</i> of 0.498 ha, godown, structure and boundary wall	50.22	50.22	3.14	1.01	0.40	0.40
		Tota	al			233.25	50.22	14.58	1.13	1.87	1.28

(Referred to in paragraph 6.5.4.9 (b))

						(.	Amount ir	ı lakh)
CI		Area	Marke	t value	CD		DE	DE
SI.	Document No./	(in	As per	As per	SD	SD	RF	RF
No.	date	sq.mt.)	Audit	SR	leviable	levied	leviable	levied
			SR, B	ilaspur				
1.	4006/17.09.2019	1,023.33	23.02	16.15	1.44	1.01	0.92	0.65
			SR,	Bilha				
2.	1318/26.03.2015	891.14	38.60	30.88	2.01	1.61	0.31	0.25
			SR, Ja	gdalpur				
3.	2961/28.03.2016	108.73	15.31	14.00	0.95	0.86	0.12	0.11
			SR,	Patan				
4.	1342/11.09.2017	3,744.40	272.59	180.00	17.04	11.25	2.18	1.44
5.	1341/11.09.2017	1,720.40	125.25	65.00	7.83	4.06	1.00	0.52
				laigarh				
6.	1414/31.08.2017	1,298.70	92.53	29.49	5.55	4.63	0.74	0.59
7.	2559/07.02.2018	23.52	18.05	17.01	0.90	0.85	0.16	0.15
8.	2560/07.02.2018	46.47	38.03	33.67	2.28	2.02	0.31	0.27
9.	2564/07.02.2018	35.43	29.40	27.49	1.76	1.65	0.24	0.22
10.	1920/09.11.2017	21.56	17.64	15.78	1.06	0.95	0.14	0.13
11.	2602/13.02.2018	24.00	19.91	18.42	1.00	0.92	0.16	0.15
12.	2606/15.02.2018	24.00	19.91	18.42	1.19	1.11	0.16	0.15
13.	2871/13.03.2018	29.63	22.98	22.73	1.38	1.37	0.19	0.18
14.	2872/13.03.2018	24.00	18.62	18.42	1.19	1.11	0.16	0.15
15.	367/15.05.2017	21.47	17.81	15.71	0.89	0.79	0.14	0.13
16.	2331/16.01.2018	24.00	18.62	18.42	1.12	1.11	0.16	0.15
17.	2332/16.01.2018	29.63	22.98	22.73	1.38	1.37	0.19	0.18
18.	388/17.05.2017	21.56	17.64	15.78	0.88	0.79	0.14	0.13
19.	389/17.05.2017	21.56	17.64	15.78	1.06	0.95	0.14	0.13
20.	420/19.05.2017	22.21	18.18	16.25	1.09	0.98	0.15	0.13
21.	2654/21.02.2018	35.43	29.40	27.49	1.65	1.63	0.24	0.22
22.	2655/21.02.2018	21.32	16.54	16.35	0.99	0.98	0.14	0.13
23.	3001/21.03.2018	26.02	21.29	19.04	1.06	0.95	0.17	0.15
24.	3000/30.03.2018	22.03	18.02	16.12	1.08	0.97	0.15	0.13
25.	1584/23.09.2017	23.23	19.01	17.00	1.14	1.02	0.15	0.14
26.	744/23.06.2017	21.38	17.49	15.64	1.05	0.94	0.14	0.13
27.	2465/29.03.2017	26.86	27.89	25.72	1.67	1.55	0.22	0.21
28.	2464/29.03.2017	26.86	27.89	25.72	1.67	1.55	0.22	0.21
29.	2487/02.02.2018	42.65	32.73	30.90	1.96	1.86	0.26	0.25
30.	2488/02.02.2018	38.15	29.59	29.26	1.48	1.47	0.24	0.24
31.	2489/02.02.2018	53.66	41.63	41.17	2.50	2.47	0.33	0.33
32.	110/12.04.2017	20.35	16.89	15.77	1.01	0.95	0.14	0.13
33.	111/12.04.2017	26.86	27.89	25.72	1.67	1.54	0.22	0.21
34.	529/02.06.2017	21.38	17.73	16.56	0.89	0.83	0.14	0.13
35.	1975/08.02.2017	580.86	167.65	137.88	10.06	8.27	1.34	0.11
	Total	10,142.78	1,376.35	1,072.47	81.88	66.37	11.81	8.53

(Referred to in paragraph 6.5.4.9 (b))

	Book			Area of	Marke	t Value						
S. No.	No./Document No. and Date of registration	Location of property	Category of deed	the property	As per document	As per Guideline	SD Leviable	RF leviable	SD levied	RF levied	Short SD	Short RF
				SRO,	Ambikapur							
1.	8748/706 dt. 13-05-2016	Municipal Corporation Ambikapur, Ward No. 09 Maharani Laxmi Bai Ward, Patelpara	Gift	1396.56 sq.mt.	31.93	32.76	0.50	0.26	0.49	0.26	0.01	0.00
2.	9433/5370 dt. 28-03-2018	Kh. No. 4703/1, Dr Bhim Rao Ambedkar ward , ward no. 45, PHN 15	Conveyance (Sale)	0.121 ha.	104.85	119.97	7.50	0.96	6.56	0.84	0.94	0.12
				SRO, I	Baloda Bazaı	•						
3.	2373/7626 dt. 18-09-2015	Kh. No. 165/3 part, Municipal Council Bhatapara, Guru Nanak Ward	Conveyance (Sale)	473.98 sq.mt.	36.00	40.06	2.40	0.32	2.16	0.29	0.24	0.03
4.	2601/7648 dt. 20-10-2015	<i>Nazul</i> Sheet 14C, Plot No. 58, 62/2	Conveyance (Sale)	265.334 sq.mt.	45.00	46.34	2.90	0.37	2.82	0.36	0.08	0.01
				SR	O, Bilha							
5.	1213/220 dt. 11-05-2018	Kh. No. 59/43, Babu Jagjivan Ram Ward , Ward No. 12, PHN 17	Partnership	0.789 ha.	80.58	297.65	5.95	2.38	1.66	0.65	4.29	1.73

6.	2016/987 dt. 29-04-2016	Kh. No. 7/9, Vill- Nawagaon, PHN-25, Bilha	Conveyance (Sale)	0.243 ha.	2.85	3.12	0.16	0.03	0.15	0.02	0.01	0.01
				SRO,	Bhilaigarh							
7.	3051/973 (CG451891607 2018001) dt. 16-07-2018	Kh. No. 599/1 and 599/2, Vill- Tundri, PHN-1, RIC Bhilaigarh	Conveyance (Sale)	506 sq.mt.	24.40	25.59	1.33	0.21	1.27	0.20	0.06	0.01
				SR	RO, Durg							
8.	60/1039 dt. 21- 12-2017	Kh. No. 47/31, Phulgaon Ward, Ward No. 25, PHN 18/25	Conveyance (Sale)	1.780 ha.	128.86	140.21	8.76	1.12	8.05	1.03	0.71	0.09
				SRO	, Ghargoda							
9.	2380/378 dt. 06-09-2018	Kh. No. 436, Phulgaon Ward , Ward No. 25, PHN 12	Conveyance (Sale)	0.829 ha.	10.89	22.23	1.39	0.18	0.68	0.09	0.71	0.09
				SR	O, Korba							
10.	5357/1341 (CG571151801 2019007) dt. 18-01-2019	Kh. No. 701/1, 708 part, Municipal Corporation, Korba, Ward No. 2	Conveyance (Sale)	0.226 ha.	100.15	126.96	7.93	1.02	6.26	0.80	1.67	0.22
				SRC), Raigarh							
11.	6643/1047 dt. 21-07-2015	Kh. No 4/5, Vill- Gerwani PHN 27, GP Gerwani, Raigarh	Conveyance (Sale)	1.011 ha.	87.00	154.83	9.68	1.24	5.44	0.70	4.24	0.54
				SR	O, Raipur							
12.	74101/2757 dt. 21-06-2019	Kh. No. 22, Civil line Ward, Ward No. 42,	Conveyance (Sale)	111.52 sq.mt.	148.11	153.80	9.23	1.23	8.89	1.19	0.34	0.04

		PHN-114/70										
13.	73506/3392 dt. 12-12-2018	Kh. No. 168/08, Kushabhau Thakre Ward, Ward No. 26, PHN- 39	Conveyance (Sale)	0.217 ha.	63.72	86.80	5.43	0.70	3.98	0.51	1.45	0.19
14.	73506/3391 dt. 12-12-2018	Kh. No. 168/11, Kushabhau Thakre Ward, Ward No. 26, PHN-39	Conveyance (Sale)	0.215 ha.	62.54	86.00	5.38	0.69	3.91	0.50	1.47	0.19
15.	73698/2698 dt. 03-12-2018	Kh. No. 581/1, Maharshi Valmiki Ward , Ward No. 28, PHN-64	Conveyance (Sale)	70.35 sq.ft.	30.28	42.10	2.53	0.34	1.82	0.24	0.71	0.10
				SRO	, Surajpur							
16.	3009/2176 dt. 28-03-2016	Kh. No. 338/4 and 339/5, Vill- Chandarpur, PHN-09, RIC- Surajpur	Gift	242.88 sq.mt.	20.05	20.45	0.31	0.17	0.31	0.16	0.00	0.01
				SR	O, Tilda							
17.	2015/1618 dt. 11-02-2015	Kh. No. 527/14, Vill- Tilda, PHN-8, RIC- Tilda	Conveyance (Sale)	154.74 sq.mt.	15.46	29.91	1.79	0.24	0.93	0.13	0.86	0.11
				992.67	1428.78	73.17	11.46	55.38	7.97	17.79	3.49	

(Referred to in paragraph 6.5.4.9 (b))

Statement of hectare rate adjacent to purchaser

						(Ar	nount in	lakh)
	Book		Mark	et Value	Lev	iable	Lev	ied
S. No.	No./Document no. and Date of registration	Area of the property	As per deed	As per Guideline	SD	RF	SD	RF
		SR	O, Gharg	oda				
1.	2404/725 dt. 14-03-2019	779.24 sq.mt.	20.00	36.01	2.25	0.29	1.25	0.16
		S	RO, Raip	ar				
2.	73332/3243 dt. 06-12-2018	2024 sq.mt.	51.00	134.60	2.05	1.08	0.78	0.41
3.	72782/7056 dt. 31-01-2017	1760.88 sq.mt.	63.51	122.10	7.63	0.98	0.98	0.51
4.	73263/6136 dt. 30-03-2018	1244.76 sq.mt.	24.75	92.45	5.78	0.74	2.42	0.31
5.	73263/6144 dt. 30-03-2018	1244.76 sq.mt.	24.75	92.45	5.78	0.74	2.42	0.31
6.	73530/226 dt. 28-04-2018	880.44 sq.mt.	19.84	38.06	2.38	0.31	1.24	0.17
7.	73576/963 dt. 29-05-2018	1042.36 sq.mt.	10.82	20.83	1.30	0.17	1.15	0.15
			SRO, Tild	a				
8.	2556/1069 dt. 28-08-2015	222.64 sq.mt.	0.33	3.56	0.22	0.03	0.02	0.00
9.	2540/848 dt. 13-07-2015	414.92 sq.mt.	0.49	2.90	0.18	0.02	0.03	0.01
	Total		215.49	542.96	27.57	4.36	10.29	2.03

(Referred to in paragraph 6.5.4.9 (c))

								(I Intound	
	Document No./			Marke	t value	SD	SD	RF	RF
S. No.	date of registration	Description of Property	Area	As per Audit	As per SR	leviable	levied	leviable	levied
		SRO,	Bhilaigarh						
1.	2423/30.03.2015	Basurkuli, PHN-14, Bhilaigarh	323.84 sq.mt.	6.69	3.30	0.35	0.17	0.05	0.03
2.	1648/16.12.2015	Bhilaigarh Ward No.1, PHN-13, Bhilaigarh	303.60 sq.mt.	11.35	7.40	0.71	0.46	0.09	0.06
3.	531/19.05.2015	Bhatgoan, Ward-09, PHN- 29, Balodabazar	121.44 sq.mt.	8.58	6.50	0.54	0.41	0.07	0.05
		SRO	, Bilaspur						
4.	685/20.05.2019	Vill Kududand, PHN-34, Bilaspur	0.251 ha.	87.85	85.00	5.49	5.31	0.70	0.68
		SR	O, Bilha						
5.	156/17.05.2016	Mohda, PHN-13, Bilha	0.362 ha.	36.00	33.05	2.25	2.07	0.29	0.27
6.	849/08.02.2017	Bodri, Bilha	3.061 ha.	1050.54	1037.84	16.02	15.83	8.41	8.30
		SRO, I	Dongargarh						
7.	1087/06.03.2017	Ward No. 12, Dongargarh	80.51 sq.mt.	8.86	3.00	0.55	0.19	0.07	0.03
		SRO,	Garghoda						
8.	598/08.11.2017	Konapara, PHN-13, Garghoda	3.724 ha.	109.25	59.10	0.00	0.00	0.88	0.47

9.	373/30.08.2018	Punjipathra, PHN-6, Tamnar	2.023 ha.	123.24	68.00	7.70	4.25	0.99	0.55		
10.	803/22.02.2018	Punjipathra, PHN-6, Tamnar	2.023ha.	123.24	67.86	7.70	4.24	0.99	0.54		
11.	475/29.10.2018	Charmar, PHN-6, RIC- Garghoda	1.213 ha.	32.80	23.32	2.05	1.46	0.26	0.19		
12.	1022/31.03.2017	Lalunga	4.663 ha.	72.44	66.66	1.10	1.02	0.58	0.53		
		SRO	, Janjgir								
13.	1970/08.03.2019	Ward No 15, Lok Manya Tilak Ward	0.154 ha.	22.33	11.55	1.40	0.72	0.18	0.09		
		SRO, I	Kabirdham								
14.	2855/08.09.2017	PHN-18, RIC- Kawardha	0.263 ha.	28.93	26.30	1.81	1.64	0.23	0.21		
15.	5034/10.03.2015	Ward No. 20, Guru Govind Singh Ward, Kawardha	297.39 sq.mt.	64.99	27.20	4.06	1.70	0.52	0.22		
16.	5033/10.03.2015	Ward No. 20, Guru Govind Singh Ward, Kawardha	297.39 sq.mt.	64.99	27.20	3.38	1.42	0.52	0.22		
17.	5032/10.03.2015	Ward No. 20, Guru Govind Singh Ward, Kawardha	432.15 sq.mt.	94.44	39.53	5.90	2.47	0.76	0.32		
		SRC), Korba								
18.	927/18.10.2018	Vill- Rungra, PHN-10, Ward No 42	1418.21 sq.mt.	130.48	102.52	6.78	5.33	1.05	0.82		
SRO, Raigarh											
19.	2066/17.02.2017	Vill-Lakha, PHN-28, Raigarh	1.160 ha.	171.97	124.02	2.62	1.89	1.38	0.99		
		SRO	, Raipur								

20.	4700/13.02.2019	Ward No27, Bhim Rao Ambedkar Ward, Raipur	391.82 sq.mt.	198.25	109.75	11.89	6.59	1.59	0.88
21.	4699/13.02.2019	Ward No27, Bhim Rao Ambedkar Ward, Raipur	952.6 sq.mt.	417.37	242.52	25.04	14.55	3.34	1.94
22.	4701/13.02.2019	Ward No27, Bhim Rao Ambedkar Ward, Raipur	138.94 sq.mt.	61.99	38.92	3.10	1.95	0.50	0.31
23.	5074/07.03.2019	Ward No 48 Bhagwati Charan Shukla Ward	446.09 sq.mt.	200.74	156.14	10.44	8.12	1.61	1.25
24.	5363/15.03.2019	Ward No 35 Sayeed Hemu Kalyani Ward	93.19 sq.mt.	111.09	9.15	6.67	5.49	0.89	0.73
		SRO, R	ajnandgaon						
25.	3218/07.03.2018	Vill- Dharmapur, PHN 37, Rajnandgoan	240.70 sq.mt.	2.05	1.00	0.11	0.05	0.02	0.01
26.	3644/28.03.2018	Vill- Lakholi, PHN-50, RIC- Lakholi, Rajnandgoan	212.94 sq.mt.	24.49	23.00	1.53	1.44	0.20	0.19
	SRO, Surajpur								
27.	862/07.08.2015	Bhaiyathan, PHN-13, Surajpur	1.95 ha.	54.93	24.14	2.86	1.26	0.44	0.19
		Total		3,319.88	2,423.97	132.05	90.03	26.61	20.07

(Referred to in paragraph 6.5.4.9 (c))

						(
S. No.	Book No./Document No. (e-Panjiyan id) and date of registration	Description of properties exchanged	Area	MV on which SD/RF is leviable	SD leviable	SD Levied	RF leviable	RF levied
		SRO, Baloda Baz	ar					
	8772/3146	Kh. No. 336, Vill-Bhadra, PHN-5, RIC- Lavan	0.105 ha.	0.40	0.02	0.01	0.01	0.01
1.	(CG4512023022018014) dt. 23.02.2018	Kh. No. 431, Vill- Bhadra, PHN-25, RIC-Lavan	0.032 ha.	0.49	0.02	0.01	0.01	0.01
	-	SRO, Bilha						
		Kh. No. 62, Vill- Bilha, PHN-17, RIC- Bilha, Ward No.12, Babu Jag Jivan Ram Ward, NP-Bilha	0.534 ha.					
2.	1343/1073 (CG4815528122019002) dt. 28.12.2019	Kh. No. 59/43 part, 59/75, part of 59/31 and part of 59/40A, PHN-17, RIC-Bilha , Ward No.12, Babu Jag Jivan Ram Ward, NP-Bilha and Kh. No. 588/2 part, Vill-Kesla, PHN-17, RIC-Bilha, Ward No.12, Babu Jag Jivan Ram Ward, NP-Bilha	1.449 ha.	85.93	4.30	2.67	3.44	3.44
		SRO, Durg						
3.	34208/227 (CG5106410042019004) dt.	Part of Kh. No. 488/1, 489, 495/2, 496 and 499, Vill-Khamaria, PHN-21, RIC-Junwani	0.530 ha.	79.50	3.98	0.00	1.27	1.27
	10.04.2019	Kh. No. 119, Vill-Khamaria, PHN-21, RIC-Junwani	0.530 ha.					

$ \begin{array}{c} \begin{array}{c} \begin{array}{c} \begin{array}{c} & 33488/425(CG510640805201701) \\ dt. 08.05.2017 \\ dt. 08.05.2017 \\ \end{array} \end{array} \begin{array}{c} \begin{array}{c} \begin{array}{c} Kh. No. 29/2, Vill-Khamaria, PHN \\ 15/21, RIC-Durg 1 \\ \end{array} \end{array} & 0.140 ha. \\ \begin{array}{c} \begin{array}{c} 0.140 ha. \\ \end{array} \end{array} \begin{array}{c} \begin{array}{c} 21.00 \\ 1.05 \\ \end{array} \end{array} \begin{array}{c} \begin{array}{c} \begin{array}{c} 0.00 \\ 0.74 \\ 0.74 \\ 0.74 \\ 0.74 \\ \end{array} \end{array} \end{array} \end{array} \begin{array}{c} \begin{array}{c} \begin{array}{c} \begin{array}{c} \begin{array}{c} 0.140 ha. \\ 0.140 ha. \\ \end{array} \end{array} \end{array} \end{array} \end{array} \\ \begin{array}{c} \begin{array}{c} \begin{array}{c} \begin{array}{c} \begin{array}{c} 0.140 ha. \\ 0.140 ha. \end{array} \end{array} \end{array} \end{array} \begin{array}{c} \begin{array}{c} \begin{array}{c} \begin{array}{c} 0.140 ha. \\ 0.140 ha. \end{array} \end{array} \end{array} \end{array} \begin{array}{c} \begin{array}{c} \begin{array}{c} \begin{array}{c} 0.140 ha. \end{array} \end{array} \end{array} \end{array} \end{array} \begin{array}{c} \begin{array}{c} \begin{array}{c} \begin{array}{c} \begin{array}{c} 0.140 ha. \end{array} \end{array} \end{array} \end{array} \end{array} \end{array} \end{array} \end{array} \\ \begin{array}{c} \begin{array}{c} \begin{array}{c} \begin{array}{c} \begin{array}{c} \end{array} \end{array} \end{array} \end{array} \end{array} \end{array} \end{array} \begin{array}{c} \begin{array}{c} \begin{array}{c} \begin{array}{c} \end{array} \end{array} \end{array} \end{array} \end{array} \begin{array}{c} \begin{array}{c} \begin{array}{c} \end{array} \end{array} \end{array} \end{array} \end{array} \begin{array}{c} \begin{array}{c} \end{array} \end{array} \end{array} \end{array} \end{array} \begin{array}{c} \begin{array}{c} \end{array} \end{array} \end{array} \end{array} \end{array} \begin{array}{c} \begin{array}{c} \begin{array}{c} \end{array} \end{array}$										
$ \begin{array}{ c c c c c c } \hline \mbox{dt} . 08.05.2017 & \mbox{Part of Kh. No. 407, Vill-Khamaria, PHN-21, RIC-Junwani} & \mbox{0.140 ha.} & 0.140 ha.$	4	33488/425(CG5106408052017012)		0.140 ha.	21.00	1.05	0.00	0.74	0.74	
$ \frac{439/915 (CG5124924072019007)}{dt. 24.07.2019} \underbrace{ \begin{array}{c} 01, Junwani Ward \\ Part of Kh. No. 719/79, 724/4 and 723/10, Ward No. 01, Junwani Ward \\ \hline Part of Kh. No. 719/79, 724/4 and 723/10, Ward No. 01, Junwani Ward \\ \hline 723/10, Ward No. 01, Junwani Ward \\ \hline SRO, Patan \\ \hline SRO, Patan \\ \hline SRO, Patan \\ \hline SRO, Patan \\ \hline SRO, Raipur \\ \hline SRO, SRO, Raipur \\ \hline SRO, SRO, SCO, SCO, SCO, SCO, SCO, SCO, SCO, SC$				0.140 ha.						
$ \begin{array}{ c c c c c c c c c c c c c c c c c c c$				360.25 sq.mt						
$ \begin{array}{c c c c c c c c c c c c c c c c c c c $	Э.	· · · · · · · · · · · · · · · · · · ·		360.25 sq.mt	42.87	2.14	0.00	0.34	0.34	
6. $4377/2762 \text{ dt. } 16.12.2015$ Vill-Patan, RIC-Patan 0.72 ha (Kh. No. 195, 196 and 197, PHN-38, Vill-Patan, RIC-Patan 0.72 ha 54.89 2.74 0.01 0.44 0.44 SRO, Raipur7. $73286/287$ (CG6304606032018020) dt. 18.04.2018Part of Kh. No. 6/3, PHN-109/41, Vill- Daldal Seoni, RIC-Raipur-I 1.00 ha. 255.00 12.75 0.01 0.44 0.44 Rec. Framework8. $73337/3319$ (CG6304714122018004) dt. $14.12.2018$ Plot No. 30/1, Part of Kh. No. 30/1, Ward No. 21, Raman Mandir Ward, Division Office 100.83 sq.mt. 100.83 sq.mt. 29.24 1.46 0.00 0.24 0.24	SRO, Patan									
$ \begin{array}{ c c c c c c c c c c c c c c c c c c c$			· · · · · ·	0.72 ha		2.74	0.01	0.44	0.44	
7. $\begin{array}{c} 73286/287\\ (CG6304606032018020) dt.\\ 18.04.2018 \end{array}$ Part of Kh. No. 6/3, PHN-109/41, Vill- Daldal Seoni, RIC-Raipur-I1.00 ha.255.0012.750.012.042.048. $\begin{array}{c} 73337/3319\\ (CG6304714122018004) dt.\\ 14.12.2018 \end{array}$ Plot No. 30/1, Part of Kh. No. 30/1, Ward No. 21, Raman Mandir Ward, Dhamtari Chhoti Line to Railway Division Office100.83 sq.mt.29.241.460.000.240.24	0.	4377/2762 dt. 16.12.2015		0.72 ha	54.89	2.74	0.01	0.44	0.44	
7. $\begin{array}{c} 73286/287\\ (CG6304606032018020) \text{ dt.}\\ 18.04.2018 \end{array}$ Daldal Seoni, RIC-Raipur-I1.00 ha.255.0012.750.012.042.04Part of Kh. No. 6/7, PHN-109/41, Vill- Daldal Seoni, RIC-Raipur-IPart of Kh. No. 30/1, Part of Kh. No. 30/1, Ward No. 21, Raman Mandir Ward, Dhamtari Chhoti Line to Railway Division Office100.83 sq.mt.255.0012.750.012.042.048. $\begin{array}{c} 73337/3319\\ (CG6304714122018004) dt.\\ 14.12.2018 \end{array}$ Plot No. 30/1, Part of Kh. No. 30/1, Ward No. 21, Raman Mandir Ward, Division Office100.83 sq.mt.29.241.460.000.240.24	SRO, Raipur									
18.04.2018 Part of Kh. No. 6/7, PHN-109/41, Vill- Daldal Seoni, RIC-Raipur-I 1.00 ha. 8. Plot No. 30/1, Part of Kh. No. 30/1, Ward No. 21, Raman Mandir Ward, Dhamtari Chhoti Line to Railway Division Office 100.83 sq.mt. 8. (CG6304714122018004) dt. 14.12.2018 Plot No. 30/1, Part of Kh. No. 30/1, Ward No. 21, Raman Mandir Ward, Division Office 29.24 1.46 0.00 0.24 0.24	7		· · · · · ·	1.00 ha.		10.75	0.01	2.04	2.04	
8. ^{73337/3319} (CG6304714122018004) dt. 14.12.2018 Ward No. 21, Raman Mandir Ward, Dhamtari Chhoti Line to Railway Division Office 100.83 sq.mt. 100.83 sq.mt. 9.24 1.46 0.00 0.24 0.24	/.	18.04.2018		1.00 ha.						
14.12.2018 Plot No. 30/1, Part of Kh. No. 30/1, Ward No. 21, Raman Mandir Ward, 100.83 sq.mt	8		Ward No. 21, Raman Mandir Ward, Dhamtari Chhoti Line to Railway	100.83 sq.mt.						
Division Office	0.		Ward No. 21, Raman Mandir Ward, Dhamtari Chhoti Line to Railway	100.83 sq.mt.	29.24	1.40	0.00	0.24	0.24	
Total 568.92 28.44 2.70 8.52 8.52	Total				568.92	28.44	2.70	8.52	8.52	